

April 2024

Development Monitoring Report

The Development Monitoring Report (DMR) is a monthly summary of building permits issued for all residential and non-residential activity in Carlsbad. This report is required by the Growth Management Ordinance. The purpose of the DMR is to track new and significant growth that adds to the City's housing stock and commercial/industrial square footage, or space.

Residential Activity

In April, Carlsbad issued building permits for 21 residential dwelling units, equal to the number of residential dwelling units permitted in March. In the northwest quadrant, building permits were issued for 21 residential dwelling units: 16 permits were issued for condominiums as part of Phase F5 Coral Ridge and Phases M5 and M6 Coral Springs at Marja Acres; 5 permits were issued for second dwelling units at 2503 and 2499 Davis Ave., 2620 Roosevelt St. #11, 2620 Roosevelt #12 and 4212 Skyline Road. For the calendar year, building permits for 49 residential dwelling units have been issued as compared to 146 permits issued at this time in calendar year 2023.

Non-residential Activity

During April, no permits were issued for commercial and industrial space. Calendar year-to-date, no sq. ft. of commercial and industrial space has been permitted as compared to 269,572 sq. ft. of commercial and industrial space permitted at this time in calendar year 2023.

For residential and non-residential activity, the attached charts and tables provide additional information for calendar year-to-date and fiscal year-to-date comparison.

For information on a free subscription to this report, click the Email Notifications button on the City's homepage and scroll to Planning & Development; visit the City's home page at <u>www.carlsbadca.gov</u>.

Laureen Ryan

Laureen Ryan Senior Management Analyst

Development Activity Summary By Zone

Fiscal Year (FY) As of April 30, 2024 (10 Months)

Residential		
Zone	Dwelling Units	
1	190	
2	4	
3	3	
2 3 4		
5(NE)		
5(NW)		
5(SW)	259	
6	7	
7	259 7 1	
8 9	1	
9		
10		
11	1	
10 11 12	2	
13		
14		
15		
16		
17		
13 14 15 16 17 18 19		
19		
20	2	
21		
22 23 24		
23		
24	1	
25		
Total	471	

Zone

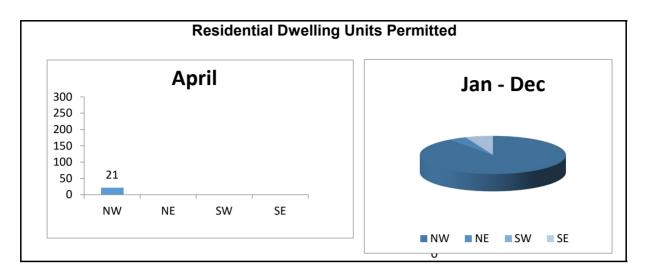
Total

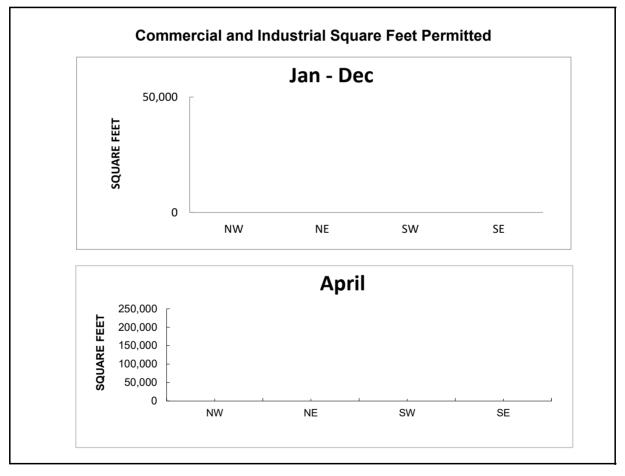
1	Non-residential	
Zone	Square Fee	et Permitted
Zone	Commercial	Industrial
1		
2		
2 3	3,427	
4		
5(NE)		
5(NW)		
5(SW)		
6		
<u>6</u> 7		
8		
9		
10		
11		
12		
13		
14		
15		
16		164,833
17		101,000
18		
19		
20		
21		
22		
22 23		
25	13,498	
Subtotal	16,925	164,833
Total	181,	

Calendar Year (CY) As of April 30, 2024 (4 Months)

	Α	s of April 30, 2	024 (4 Months)	
Re	esidential		N	on-residentia	
е	Dwelling Units		Zone	Square Fee	et Permitted
C	Dwenning Offics		20116	Commercial	Industrial
	42		1		
	2		2		
V)	1		3		
			4		
E) V) V)					
V)					
V)					
	2		5(NW)		
			5(NE)		
	1		5(SW)		
			6		
			7		
			8		
			9		
			10		
	1		11		
			12		
			13		
			14		
			15		
			16		
			17		
			18		
			19		
			20		
			21		
			22		
			23		
			25		
			Subtotal	0	0
n/	49		Total	0	
		•			

Activity By Quadrant, CY 2024 As of April 30, 2024 (4 Months)

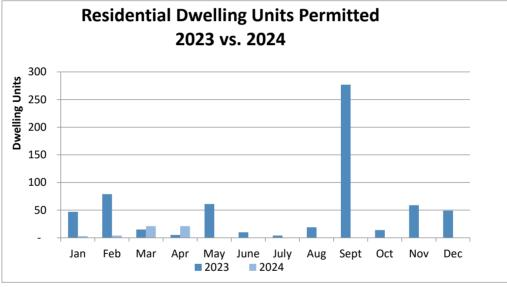




Activity Comparison to Date, CY 2023 vs CY 2024 As of April 30, 2024 (4 Months)

Resid	Residential Dwelling Units Permitted		
Month	2023	2024	
Jan	47	3	
Feb	79	4	
Mar	15	21	
Apr	5	21	
May	61		
June	10		
July	4		
Aug	19		
Sept	277		
Oct	14		
Nov	59		
Dec	49		
TOTALS	639	49	

	Industrial and Commercial Square Feet Permitted		
Month	2023	2024	
Jan	2,715	0	
Feb	0	0	
Mar	266,857	0	
Apr	0	0	
May	0		
June	0		
July	13,498		
Aug	0		
Sept	0		
Oct	0		
Nov	3,427		
Dec	164,833		
TOTALS	451,330	0	




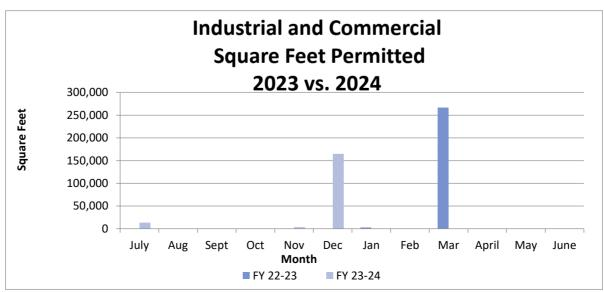


Activity Comparison to Date, FY 22-23 vs FY 23-24 As of April 30, 2024 (10 Months)

Dwellir	ng Units Pe FY-to-Date	
Month	FY 22-23	FY 23-24
July	7	4
Aug	13	19
Sep	15	277
Oct	17	14
Nov	2	59
Dec	4	49
Jan	47	3
Feb	79	4
Mar	15	21
April	5	21
May	61	
June	10	
TOTALS	275	471

Indu	Industrial and Commercial			
Square I	Feet Permit	ted FY-to-Date		
Month	FY 22-23	FY 23-24		
July	0	13,498		
Aug	0	0		
Sept	0	0		
Oct	0	0		
Nov	0	3,427		
Dec	0	164,833		
Jan	2,715	0		
Feb	0	0		
Mar	266,857	0		
April	0	0		
May	0			
June	0			
TOTALS	269,572	181,758		





		Dwelling	As of April 30, 2024
Month	Zone	Units	Project
Jul-23	1	1	Second dwelling unit at 4904 Park Dr.
	1	1	Single family detached home at 1090 Magnolia Ave.
	2 11	1 1	Second dwelling unit at 3640 Catalina Dr. Second dwelling unit at 3287 Corte Vera Cruz
	11	4	
	1	9	Second dwelling units at 3733, 3741,3749, 3757, 3735, 3743, 3751, 3759 Adams St. and
Aug-23	1	4	1821 Guevara Rd. Single family detached homes at 3731, 3739, 3747, 3755 Adams St.
	1	3	Condominiums as part of Acacia Beach Homes at 231, 235, 239 Acacia Ave.
	3	1	Second dwelling unit at 5067 Los Robles Dr.
	6	1	Second dwelling unit at 1848 Pentas Ct.
	7	1	Second dwelling unit at 3165 Seabury St.
		19	
Sep-23	1	9	Condominiums as part of Coral Ridge and Coral Springs at Marja Acres
50p 20			Second dwelling units at 431 Tamarack Ave., 1081 Chestnut Ave., 3446 Madison St., 32
	1	5	Lincoln St. and 2860 Hope Ave.
	3	1	Second dwelling unit at 5133 Arbol Dr.
	5	259	Apartments as part of Aviara Apartments
	6 12	2 1	Second dwelling units at 3011 Quebrada Circle and 3004 Segovia Way Second dwelling unit 7882 Vista Higuera
	12	277	
	1	6	Second dwelling unit at 1344 Cynthia Ln, 2472 Tuttle St., 2926 & 2922 Highland Dr., 365
Oct-23			Monroe St. and 2778 James Dr. Single family detached homes at 2924, 2920, 2916, & 2912 Highland Dr., 1000 Grand A
	1	6	and 2780 James Dr.
	2	1	Second dwelling unit at 2754 Auburn Avenue
	6	1	Second dwelling unit at 1730 Catalpa Road
		14	
Nov-23	1	47	47 senior affordable apartment units at Marja Acres
101-20	1	3	Second dwelling units at 3403 Adams St., 3859 Margaret Way & 2906 Highland Dr.
	1	1	Single family detached home at 2910 Highland Dr.
	1	7	Condominiums as part of Phase 1 Coral Springs at Marja Acres
	6	1	Second dwelling unit at 6442 La Paloma St.
		59	
Dec-23	1	2	Second dwelling unit at 4207 Clearview Dr and 3221 Madison St.
	1	9	Condominiums at 310-326 Chinquapin Ave. as part of Cinquapin Coast Homes, building
	-		B&C
	1	3	Condominiums at 2670, 2672 & 2674 Roosevelt St. as part of The Roosevelt
	1	32	Condominiums at Marja Acres as part of Coral Springs Phase 2 & 3 and Coral Ridge Ph F1, F2 & F3
	20	2	Second dwelling unit at 6702 & 6704 Lonicera St.
	24	1	Second dwelling unit at 5221 Frost Ave.
		49	
lon 24	1	2	Second dwelling unit at 2707 & 2605 Highland Dr
Jan-24	1 8	2 1	Second dwelling unit at 2707 & 2605 Highland Dr. Second dwelling unit at 5034 Ashberry Rd.
	Ū	3	
eb-24	2	1	Second dwelling unit at 3549 Sierra Morena Ave
	6 12	2 1	Second dwelling units at 2924 Luciernaga St and 2113 Quebrada Cir Second dwelling unit at 2806 Atadero Ct
	12	4	Second dwelling drift at 2000 Aladelo Cl
Mar-24	1	1	Single family detached home at 4475 Adams St
	1	3	Second dwelling units at 1753 Andrea Ave and 3732 & 3734 Grecourt Way
	1	12	Condominiums as part of Plans A, B, & C Garfield Beach Homes Condominiums as part of The Roosevelt
	1 2	3 1	Second dwelling unit at 2731 Victoria Ave
	3	1	Second dwelling unit at 5234 Los Robles Dr.
	-	21	~
Apr-24	1	16	Condominiums as part of Phases F5 Coral Ridge, M5 and M6 Coral Springs at Marja Ac
	1	5	Second dwelling units at 2503 Davis Ave., 2499 Davis Ave., 2620 Roosevelt St #11, 26 Roosevelt St #12 and 4212 Skyline Road
		21	
		171	
		471	Total for Fiscal Year 2022-23 to date (10 Months)
		49	Total for Calendar Year 2023 to date (4 Months)

_

Summary of Non-Residential Permit Activity			
As of April 30, 2024			
Month	Commercial (Sq. Ft.)	Industrial (Sq. Ft.)	Project
Jul-23	13,498	0	Children's Paradise Preschool at 3375 Marron Rd.
	13,498	0	
Aug-23	0	0	
	0	0	
Sep-23	0	0	
	0	0	
Oct-23	0	0	
	0	0	
Nov-23	3,427	0	Chick-Fil-A new construction at 5848 Avenida Encinias
	3,427	0	
Dec-23		164,833	3 Ionis 3-story shell building at 2830 Whiptail Loop
		164,833	3
Jan-24	0	0	
	0	0	
Feb-24	0	0	
	0	0	
Mar-24	0	0	
	0	0	
Apr-24	0	0	
	0	0	
	16,925	164,833 181,758	Total for Fiscal Year 2022-23 to date (10 Months) Total Commercial and Industrial
	0		0 Total for Calendar Year 2023 to date (4 Months) Total Commercial and Industrial

<u>Note</u>: These figures are based upon *issuance* of building permits. They do not include remodels, minor additions, tenant improvements, or replacement of demolished buildings.