

May 2024

Development Monitoring Report

The Development Monitoring Report (DMR) is a monthly summary of building permits issued for all residential and non-residential activity in Carlsbad. This report is required by the Growth Management Ordinance. The purpose of the DMR is to track new and significant growth that adds to the City's housing stock and commercial/industrial square footage, or space.

Residential Activity

In May, Carlsbad issued building permits for 13 residential dwelling units, a decrease from 21 residential dwelling units permitted in April. In the northwest quadrant, building permits were issued for 11 residential dwelling units: 6 permits were issued for condominiums as part of Phase F4 Coral Ridge at Marja Acres; 3 permits were issued for condominiums as part of The Roosevelt at 2660, 2662 & 2664 Roosevelt St; 2 permits were issued for second dwelling units at 3956 Long Place and 1242 Hoover St. in the southeast quadrant building permits were issued for 2 residential dwelling units: 2 permits were issued for second dwelling units at 7796 Madrilena Way and 7022 Estella de Mar Rd. For the calendar year, building permits for 62 residential dwelling units have been issued as compared to 207 permits issued at this time in calendar year 2023.

Non-residential Activity

During May, no permits were issued for commercial and industrial space. Calendar year-to-date, no sq. ft. of commercial and industrial space has been permitted as compared to 269,572 sq. ft. of commercial and industrial space permitted at this time in calendar year 2023.

For residential and non-residential activity, the attached charts and tables provide additional information for calendar year-to-date and fiscal year-to-date comparison.

For information on a free subscription to this report, click the Email Notifications button on the City's homepage and scroll to Planning & Development; visit the City's home page at www.carlsbadca.gov.

Laureen Ryan

Laureen Ryan

Senior Management Analyst

Telephone: 442-339-2615 Fax: 760-602-8560 E-Mail: <u>Laureen.Ryan@carlsbadca.gov</u>

Development Activity Summary By Zone

Fiscal Year (FY) As of May 31, 2024 (11 Months)

Residential		
Zone	Dwelling Units	
1	201	
2 3 4	4	
3	3	
4		
5(NE) 5(NW)		
5(NW)		
5/Q\M\	259	
6	259 9 1 1	
7	1	
9	1	
9		
10		
11	1 2	
12	2	
13		
14		
14 15 16		
16		
17		
18		
19		
20	2	
21		
22		
21 22 23 24		
24	1	
25		
Total	484	

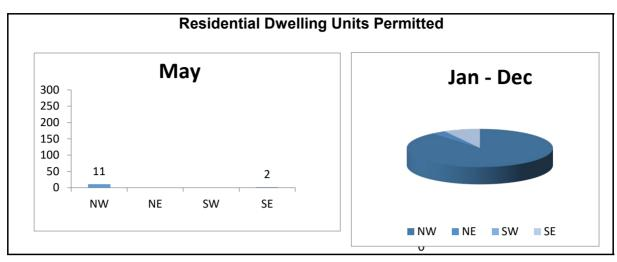
Non-residential			
	Square Feet Permitted		
Zone	Commercial	Industrial	
1			
2			
2 3 4	3,427		
4			
5(NE)			
5(NW)			
, ,			
5(SW)			
6 7			
7			
8			
9			
10			
11			
12			
13			
14			
15			
16		164,833	
17			
18			
19			
20			
21			
22 23			
23			
25	13,498		
Subtotal	16,925	164,833	
Total	181,	758	

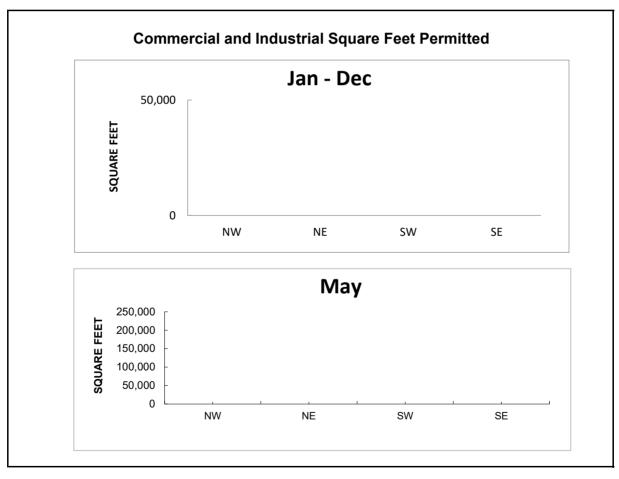
Calendar Year (CY) As of May 31, 2024 (5 Months)

Residential		
Zone	Dwelling Units	
1 2 3(NW) 4 5(NE)	53 2 1	
2	2	
3(NW)	1	
4		
5(NE)		
5(NW)		
5(SW)		
6	4	
5(NE) 5(NW) 5(SW) 6		
8	1	
9		
10		
11		
12 14	1	
14		
15 16		
16		
47		
17 18		
18 19		
19		
20		
21		
22		
21 22 23		
24		
25		
ZO Total	62	
Total	62	

N	on-residential		
Zone	Square Feet Permitted		
	Commercial	Industrial	
1			
2			
3 4			
4			
5(NW)			
5(NE)			
5(SW)			
6 7			
8			
9			
10			
11			
12			
13			
14			
15 16 17			
16			
17			
18			
19			
20			
21			
22			
23			
25			
Subtotal	0	0	
Total	0		

Activity By Quadrant, CY 2024 As of May 31, 2024 (5 Months)

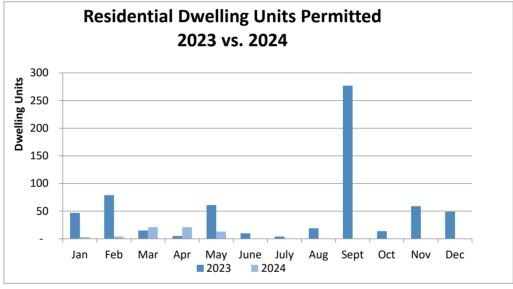


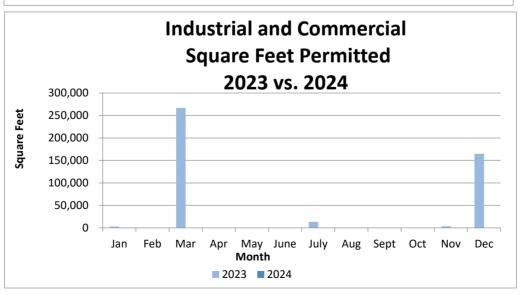


Activity Comparison to Date, CY 2023 vs CY 2024 As of May 31, 2024 (5 Months)

Residential Dwelling Units Permitted			
Month	2023	2024	
Jan	47	3	
Feb	79	4	
Mar	15	21	
Apr	5	21	
May	61	13	
June	10		
July	4		
Aug	19		
Sept	277		
Oct	14		
Nov	59		
Dec	49		
TOTALS	639	62	

Industrial and Commercial Square Feet Permitted			
Month	2023	2024	
Jan	2,715	0	
Feb	0	0	
Mar	266,857	0	
Apr	0	0	
May	0	0	
June	0		
July	13,498		
Aug	0		
Sept	0		
Oct	0		
Nov	3,427		
Dec	164,833		
TOTALS	451,330	0	

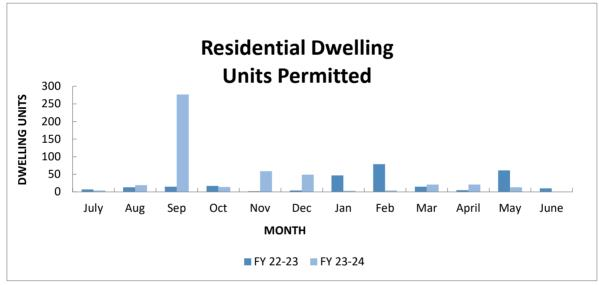


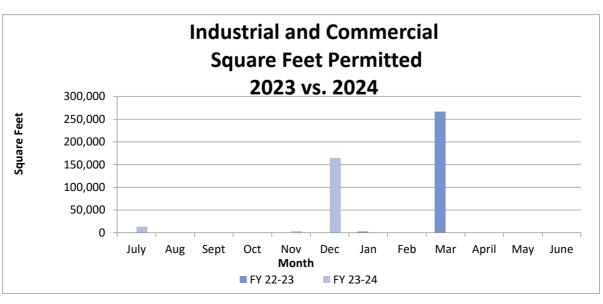


Activity Comparison to Date, FY 22-23 vs FY 23-24 As of May 31, 2024 (11 Months)

Dwelling Units Permitted FY-to-Date			
Month	FY 22-23	FY 23-24	
July	7	4	
Aug	13	19	
Sep	15	277	
Oct	17	14	
Nov	2	59	
Dec	4	49	
Jan	47	3	
Feb	79	4	
Mar	15	21	
April	5	21	
May	61	13	
June	10	,	
TOTALS	275	484	

Industrial and Commercial				
Square	Square Feet Permitted FY-to-Date			
Month	FY 22-23	FY 23-24		
July	0	13,498		
Aug	0	0		
Sept	0	0		
Oct	0	0		
Nov	0	3,427		
Dec	0	164,833		
Jan	2,715	0		
Feb	0	0		
Mar	266,857	0		
April	0	0		
May	0	0		
June	0			
TOTALS	269,572	181,758		





Summary of Residential Building Permit Activity As of May 31, 2024				
Month	Zone	Dwelling	Project	
Jul-23	1	Units	Second dwelling unit at 4904 Park Dr.	
Jul-23	1	1 1	Single family detached home at 1090 Magnolia Ave.	
	2	1	Second dwelling unit at 3640 Catalina Dr.	
	11	1	Second dwelling unit at 3287 Corte Vera Cruz	
		4		
	1	9	Second dwelling units at 3733, 3741,3749, 3757, 3735, 3743, 3751, 3759 Adams St. and	
Aug-23			1821 Guevara Rd.	
	1 1	4 3	Single family detached homes at 3731, 3739, 3747, 3755 Adams St. Condominiums as part of Acacia Beach Homes at 231, 235, 239 Acacia Ave.	
	3	3 1	Second dwelling unit at 5067 Los Robles Dr.	
	6	1	Second dwelling unit at 1848 Pentas Ct.	
	7	1	Second dwelling unit at 3165 Seabury St.	
		19		
Sep-23	1	9	Condominiums as part of Coral Ridge and Coral Springs at Marja Acres	
•	1	5	Second dwelling units at 431 Tamarack Ave., 1081 Chestnut Ave., 3446 Madison St., 3257	
	3		Lincoln St. and 2860 Hope Ave.	
	3 5	1 259	Second dwelling unit at 5133 Arbol Dr. Apartments as part of Aviara Apartments	
	6	2	Second dwelling units at 3011 Quebrada Circle and 3004 Segovia Way	
	12	1	Second dwelling unit 7882 Vista Higuera	
		277		
			Second dwelling unit at 1344 Cynthia Ln, 2472 Tuttle St., 2926 & 2922 Highland Dr., 3659	
Oct-23	1	6	Monroe St. and 2778 James Dr.	
	1	6	Single family detached homes at 2924, 2920, 2916, & 2912 Highland Dr., 1000 Grand Ave	
	2	1	and 2780 James Dr. Second dwelling unit at 2754 Auburn Avenue	
	6	1	Second dwelling unit at 1730 Catalpa Road	
		14	·	
N 00	1	47	47 senior affordable apartment units at Marja Acres	
Nov-23	1	3	Second dwelling units at 3403 Adams St., 3859 Margaret Way & 2906 Highland Dr.	
	1	1	Single family detached home at 2910 Highland Dr.	
	1	7	Condominiums as part of Phase 1 Coral Springs at Marja Acres	
	6	11	Second dwelling unit at 6442 La Paloma St.	
		59		
Dec-23	1	2	Second dwelling unit at 4207 Clearview Dr and 3221 Madison St.	
	1	9	Condominiums at 310-326 Chinquapin Ave. as part of Cinquapin Coast Homes, buildings	
	1	3	A, B & C Condominiums at 2670, 2672 & 2674 Roosevelt St. as part of The Roosevelt	
			Condominiums at Marja Acres as part of Coral Springs Phase 2 & 3 and Coral Ridge	
	1	32	Phase F1, F2 & F3	
	20 24	2 1	Second dwelling unit at 6702 & 6704 Lonicera St. Second dwelling unit at 5221 Frost Ave.	
	24	49	decond dwelling drift at 32211 lost Ave.	
		•	Consend described on the ACTOT & OCCOT Highland De	
Jan-24	1 8	2 1	Second dwelling unit at 2707 & 2605 Highland Dr. Second dwelling unit at 5034 Ashberry Rd.	
		3	Soona aroung and at 500 Friendship Na.	
E 1 6:		_	Constant described ASSAC Circus Manager	
Feb-24	2 6	1 2	Second dwelling unit at 3549 Sierra Morena Ave Second dwelling units at 2924 Luciernaga St and 2113 Quebrada Cir	
	12	1	Second dwelling unit at 2806 Atadero Ct	
		4		
Mor 24	4	4	Single family detected home at 4475 Adams C+	
Mar-24	1 1	1 3	Single family detached home at 4475 Adams St Second dwelling units at 1753 Andrea Ave and 3732 & 3734 Grecourt Way	
	1	12	Condominiums as part of Plans A, B, & C Garfield Beach Homes	
	1	3	Condominiums as part of The Roosevelt	
	2	1	Second dwelling unit at 2731 Victoria Ave	
	3	1 21	Second dwelling unit at 5234 Los Robles Dr.	
		21		
Apr-24	1	16	Condominiums as part of Phases F5 Coral Ridge, M5 and M6 Coral Springs at Marja Acres	
	1	5	Second dwelling units at 2503 Davis Ave., 2499 Davis Ave., 2620 Roosevelt St #11, 2620 Roosevelt St #12 and 4212 Skyline Road	
		21	1.0000 TO A OF IT A UTA TE IE ORYBITO FROM	
May-24	1	6	Condominiums as part of Phase F4 Marja Acres	
	1 1	3 2	Condominiums as part of The Roosevelt - 2660, 2662 & 2664 Roosevelt St Second dwelling units at 3956 Long Place and 1242 Hoover St	
		2	Second dwelling units at 7996 Madrilena Way and 7002 Estrella de Mar Rd.	
	6	2	Second dwelling drifts at 7790 Madrilena Way and 7002 Estrella de Mar Nd.	

484 Total for Fiscal Year 2022-23 to date (11 Months)
62 Total for Calendar Year 2023 to date (5 Months)

Notes: These figures are based upon issuance of building permits. They do not include additions, remodels, or replacements of either demolished units or units lost to fire. When a "second dwelling unit" is built as an integral part of a new main dwelling unit, two units are counted. "Custom home" indicates a unit for which no discretionary permit (other than a coastal development permit in the coastal zone) was required.

Summary of Non-Residential Permit Activity As of May 31, 2024				
Jul-23	13,498	0	Children's Paradise Preschool at 3375 Marron Rd.	
	13,498	0		
Aug-23	0	0		
	0	0		
Sep-23	0	0		
	0	0		
Oct-23	0	0		
	0	0		
Nov-23	3,427	0	Chick-Fil-A new construction at 5848 Avenida Encinias	
	3,427	0		
Dec-23		164,833	3 Ionis 3-story shell building at 2830 Whiptail Loop	
		164,833	3	
Jan-24	0	0		
	0	0		
Feb-24	0	0		
	0	0		
Mar-24	0	0		

16,925 164,833 Total for Fiscal Year 2022-23 to date (11 Months)
181,758 Total Commercial and Industrial
0 0 Total for Calendar Year 2023 to date (5 Months)
0 Total Commercial and Industrial

<u>Note</u>: These figures are based upon *issuance* of building permits. They do not include remodels, minor additions, tenant improvements, or replacement of demolished buildings.

Apr-24

May-24