#### Veterans Memorial Park Community Workshop

#### A Day at the Park March 9, 2019



#### Welcome

Thank you for coming! Introductions Purpose of today's meeting



# **Today's Topics**

- High level needs, priorities, ideas
- Questions will be broad
- Goal is understanding
- Lots more opportunities to come

# Today's Topics

- Not on today's agenda:
  - Park location
  - Timing
  - Other parks

## **Meeting Format**

- Brief overview
  - Don't need to be an expert
- Discussions at tables
  - Staff here to listen, record
- Report outs to hear from the room
- Identify themes, values

## **Meeting Format**

- No decisions made today
- Don't need to convince anyone
- Opportunity to learn what's important to you and each other
- Focus on the "why"

## Code for Civic Discourse

- Promote an **inclusive** environment where diverse perspectives are shared and considered.
- Listen attentively and ask questions **to understand** other's positions.
- Show **respect** for ideas and views presented, even when we disagree.
- Explain our positions by **fairly** presenting the reasons for them.
- Avoid personal attacks or other tactics that distract **attention** from the salient issues.

National Conflict Resolution Center

## After Today's Meeting

- Online input
- All input compiled, provided to project team
- Identify themes, values
- Use input to shape conceptual designs
- Future check in on community vision



- Tour starts at noon
- Snacks, coffee and water
- Restrooms

Project Background

## **Project Background**

- Location and make-up of the site
- Brief history of the park and city standards
- Elements of the master planning process





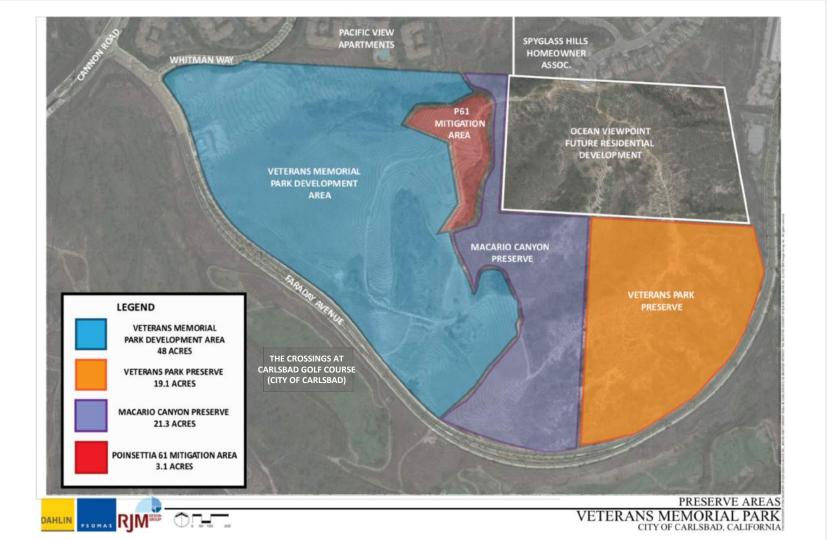
#### Park Site

al Tak

ELL

#### Park Site

- 91.5 acres total
- 43.5 acres preserved
- 48 acres developable



- In 1986, Council created performance standards through a Facilities and Improvements Plan
- Parks performance standard is three acres per 1,000 population within the four park districts
- The park districts align with the city's quadrants

- 91.5 acre park will equally count toward the standard in all quadrants (i.e., 22.875 acres ea.)
- Park is to serve as a regional recreation source
- To ensure the standard is met/exceeded in all quadrants, park is being master planned now

- In 1989, Council approved the park's name
- A 'community park' by General Plan definition
- Amenity types within such parks include passive and active recreation, and structures

- In 2015, City Council adopted the Parks & Recreation Department Master Plan
- Plan details community's priority rankings for park facilities/amenities and recreation programs
- \$23M has been set aside to build the park

## Master Planning Elements

- Project familiarization
- Aerial mapping and field surveying
- Environmental assessment and utilities identified
- Cultural and biological resources analysis
- Identification of opportunities and constraints

## Master Planning Elements

- Three rounds of community outreach intended
- First focuses on needs, values and priorities
- Input used to help shape conceptual designs
- Conceptual designs later presented and refined

### Master Planning Schedule

#### March – December 2019

Public input on priorities for the park, development and review of conceptual park design

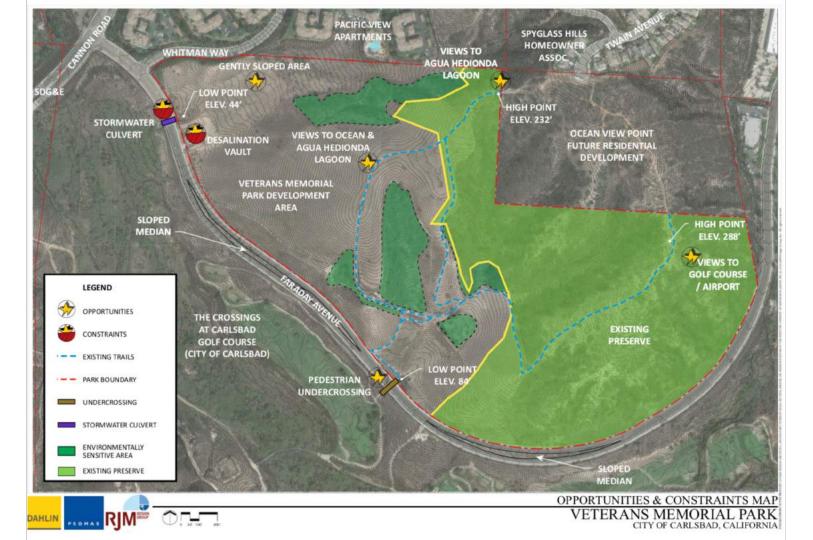
January – May 2020

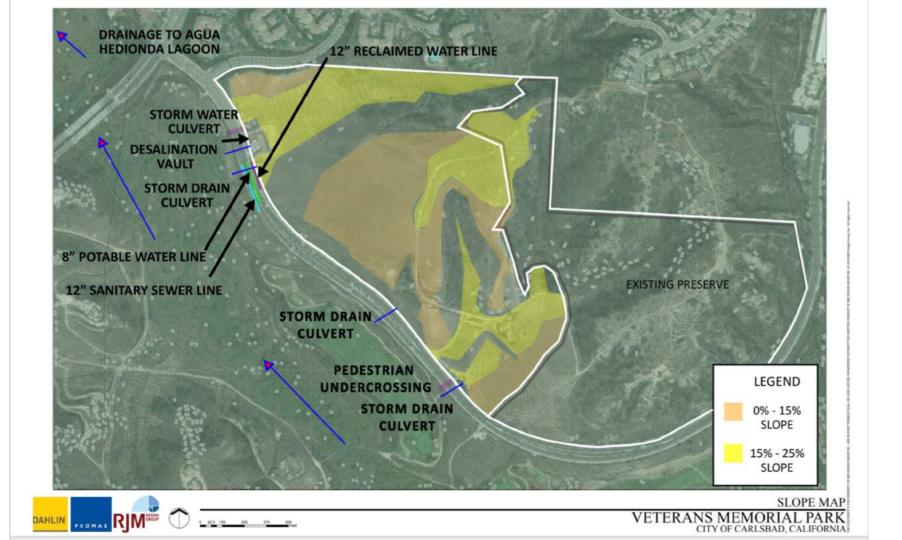
Development and submittal of the Conditional Use Permit and environmental report

June – October 2020

Final approval of the master plan through Planning Commission and City Council

#### Park Site Overview





### Opportunities

#### • Views

- West to Agua Hedionda Lagoon and ocean
- South/east to golf course, canyons and airport
- North to mountains
- Upper plateau allows for wide range of activities
- Major utilities in place along Faraday Avenue

#### Opportunities

- Pedestrian undercrossing to golf course trail
- Large habitat areas to be preserved in perpetuity
- Expansion of trails with varied degree of difficulty
- Proximity to golf course, discovery center and LEGOLAND

#### Constraints

- ADA / Reduced accessibility due to terrain
- Preserve areas / trails related amenities only
- Areas adjacent to habitat/limited development
- Steep slopes / limited recreation opportunities

### Constraints

- Housing to the north; future housing to the northeast
- Limited level access to the site
- Vehicle access limited

#### **Potential Amenities**

## Memorial







#### Passive Recreation Trails, vista points, rest areas





#### Passive Recreation Open turf areas







#### Passive Recreation Native garden, multi-use accessible paths







Passive Recreation Picnic, seating areas, shade structures



## Passive Recreation Public art, interpretive signage



#### Active Recreation Playgrounds, climbing walls







#### Active Recreation Outdoor skills facility, pump track





#### Active Recreation Outdoor fitness, exercise/parkour stations







### Active Recreation Bocce ball, Frisbee golf





## Gathering Spaces Small performance stage, multi-use plaza







### Structure /Utilities Restrooms, maintenance, concession





Park Vision

# Discussion #1

- 1. Introduce yourselves
- 2. What would you like to experience at this park?
- 3. How would you like to feel when you come to the park?

Making it Real

# Discussion #2

## How will you use this park?

# Discussion #3

# What else would you like us to consider about this park?

# Report Out

- How will you use the park?
- What else would you like us to consider about this park?

Wrap Up

# Wrap up

- Online survey
- Next opportunity for input
- Feedback about today's meeting
- Let's keep in touch
- Tour