# CITY OF CARLSBAD



# LOCAL COASTAL PROGRAM 2019

This page intentionally left blank

# CITY OF CARLSBAD LOCAL COASTAL PROGRAM

Recommended for Approval by Planning Commission, June 5, 1996 Resolutions No. 3922 and 3924 Approved by City Council, July 16, 1996 Ordinances No. NS 364 and NS 365 Effective Certification by Coastal Commission, October 9, 1996

\*\*\*

Kelly Ranch LCP Amendment (Mello II) Recommended for Approval by Planning Commission, April 7, 1999 Resolution No. 4494 Approved by City Council, May 18, 1999 Ordinance No. NS-483 Approved by Coastal Commission, July 11, 2000

\*\*\*

Smith Walsh LCP Amendment (Mello I) Recommended for Approval by Planning Commission, September 18, 2002 Resolution No. 5274 Approved by City Council, January 14, 2003 Ordinance No. NS-654 Approved by Coastal Commission, June 11, 2003

\*\*\*

Habitat Management Plan (Mello I, Mello II, Agua Hedionda) Recommended for Approval by Planning Commission, January 22, 2003 Resolution No. 5361 Approved by City Council, June 17, 2003 Resolution No. 2003-154 Approved by Coastal Commission, August, 8, 2003

\*\*\*

Agriculture Mitigation Fee Program Recommended for Approval by Planning Commission, March, 17, 2004 Resolution No. 5585 Approved by City Council, July 13, 2004 Resolution No. 2004-227 Approved by Coastal Commission, January 13, 2005

\*\*\*

NPDES Stormwater Update Approved by City Council, May 16, 2006 Resolution No. 2006-130 Approved by Coastal Commission, August 14, 2006

\*\*\*

Drainage Master Plan Update – LCPA 07-06 Approved by City Council, August 5, 2008 Resolution No. 2008-229 Approved by Coastal Commission, March 10, 2010 \*\*\*

Village Area Title Amendment – LCPA 10-01 Approved by City Council, July 13, 2010 Resolution No. 2010-188 Approved by Coastal Commission, December 7, 2011

\*\*\*

North Coast Corridor PWP/TREP Overlay – LCP-6-CAR-14-0815-1 Approved by the Coastal Commission, August 13, 2014

\*\*\*

Westin Hotel and Timeshare – LCP-6-CAR-16-0015-2 Part A Approved by City Council, August 23, 2016 Resolution No. 2016-178 Approved by the Coastal Commission, September 8, 2016

\*\*\*

Prop D Cannon Road Agricultural Open Space Zone – LCP-6-CAR-17-0032-4 Approved by City Council March 28, 2017 Ordinance No. CS-317 Approved by the Coastal Commission, August 9, 2017

\*\*\*

Village and Barrio Master Plan – LCP-6-CVR-18-0070-1 Approved by City Council August 27, 2019 Ordinance No. CS-357 Approved by the Coastal Commission, October 16, 2019

# TABLE OF CONTENTS Land Use

<u>Char</u>	Page				
I.	Intro	1			
	A.	The (	1		
	B.	The l	1		
	C.	3			
	D.	Histo	ory		
II.	Segme	6			
	II-1.	Mello I Segment			6
		A.	Land	Use Policies	6
			1.	Standard Pacific	6
			2.	Occidental Land Inc.	9
			3.	Rancho La Costa (Hunt Properties)	
			4.	Findings	
	II-2.	Mell	ment		
		A.	Back	ground	
		B.	Land	Use Policies	
			1.	Land Use Plan	
			2.	Agriculture	
			3.	Environmentally Sensitive Habitat	
			4.	Geologic, Floodplain and Shoreline Hazard Areas	68
			5.	Public Works and Public Services Capacities	85
			6.	Recreation and Visitor – Serving Uses	86
			7.	Shoreline Access	
			8.	Scenic and Visual Resources, Historic Resources	90
	II-3.	West Batiquitos Lagoon/Sammis Properties Segment			
		A.	Land		
		В.	Agric	cultural Lands	

III.

	C.	Gradin	g and Erosion Control	105		
	D.	Landscaping				
	E.	Environmentally Sensitive Habitat				
	F.	Public Access				
	G.	Archeology				
	H.	State Lands Commission Review				
	I.	Master Plan Approval				
II-4.	East B	_	os Lagoon/Hunt Properties Segment			
	A. Background					
	В.	Land Use Policies				
		1.	Land Use Categories	114		
		2.	Agriculture/Planned Development	116		
		3.	Environmentally Sensitive Habitat	116		
		4.	Grading and Erosion Control	117		
		5.	Landscaping	122		
		6.	Scenic and Visual Qualities	122		
		7.	Public Access	123		
		8.	State Lands Commission Review	124		
II-5. Agua Hedionda Lagoon Segment (NOT USED) (AGUA HEDIONDA LAGOON SEGMENT NOT USED – AREA DEFERRED CERTIFICATION)						
Implementation126						

NOTE: This document includes amended language and suggested modifications for:

- LCPA 97-09 (Kelly Ranch)
- LCPA 90-08(B) (Smith-Walsh)
- LCPA 02-10 (HMP)
- LCPA 01-15(A) (NPDES Updates)

# Exhibit List

<u>Chap</u>	apter/Exhibit Page					
Ι	Introduction					
I-1	Exhibit I-1	LCP Segment Boundaries	5			
II-1	Mello I					
II-1	Exhibit 3.3	Map X, Non-Prime Agricultural Land	31			
II-1	Exhibit 4.2	Soil Classifications				
II-2	Mello II					
II-2	Updated Map	X (Not in Use)	92			
II-2	Map Y	Urban Land Uses	93			
II-2	Exhibit 4.3	Agricultural Lands	94			
II-2	Exhibit 4.5	Lots Bordering Buena Vista Lagoon	95			
II-2	Exhibit 4.9	Encina Fishing Area	96			
II-2	Exhibit 4.10	Access Points	97			
II-3	West Batiquitos Lagoon/Sammis Properties					
II-3	Map A	Poinsettia Shores Master Plan	111			
II-3	Map B	LCP Amendment Boundary	112			
II-3	Map C					
II-4	East Batiquit	tos Lagoon/Hunt Properties				
II-4	Exhibit – Plan	Exhibit – Planning Sub-Area Map				
II-5	Agua Hedionda Lagoon Segment Area (NOT USED – AREA OF DEFERRED CERTIFICATION)					
IV	North Coast Corridor PWP/TREP Overlay					
IV	Map 1 – Carlsbad Overlay136					
IV	Map 2A – Car	Map 2A – Carlsbad Improvements North				
IV	Map 2B – Car	Map 2B – Carlsbad Improvements South				
IV	Map 3 – Carls	Map 3 – Carlsbad HMP Map Changes				

Local Coastal Program

# I. INTRODUCTION

# A. The Coastal Act

The Coastal Act of 1976 permanently established (January 1, 1977) the California Coastal Commission and replaced Proposition 20, an initiative passed in 1972. The Coastal Commission was initially established by the Proposition 20 initiative as an interim agency to prepare planning documents within a four year period. By passing the Coastal Act of 1976 the State Legislature created the mandate for preparation of Local Coastal Programs (LCP) and established the following goals:

- 1. Protect, maintain, and where feasible, enhance and restore the overall quality of the Coastal Zone environment and its natural and man-made resources.
- 2. Assure orderly, balanced utilization and conservation of Coastal Zone resources taking into account the social and economic needs of the people of the State.
- 3. Maximize public access to and along the coast and maximize public recreational opportunities in the Coastal Zone consistent with sound resource conservation principles and constitutionally protected rights of private property owners.
- 4. Assure priority for coastal-dependent development over other development on the coast.
- 5. Encourage State and local initiatives and cooperation in preparing procedures to implement coordinated planning and development for mutually beneficial uses, including educational uses, in the Coastal Zone.

The Act provides Coastal Resource Planning and Management Policies in Chapter 3 which serve as the basis for Local Coastal Program preparation. The Legislature also pointed out that conflicts in policy may be found in the Act and made the following clarification:

"The Legislature further finds and recognizes that conflicts may occur between one or more policies of the division. The Legislature therefore declares that in carrying out the provisions of this division such conflicts be resolved in a manner which on balance is the most protective of significant coastal resources. In this context, the Legislature declares that the broader policies which, for example, serve to concentrate development in close proximity to urban and employment centers may be more protective, overall, than specific wildlife habitat and other similar resource policies."

# **B.** The Local Coastal Program

The Coastal Act requires that its policies and provisions be implemented through preparation of a Local Coastal Program (LCP). Local Coastal Program is defined as the following:

"... a local government's (a) land use plans, (b) zoning ordinances, (c) zoning district maps, and (d) within sensitive coastal resources area, other implementing actions, which when taken together, meet the requirements of, and implement the provisions and policies of, this division at the local level."

Section 30500 of the Act states:

"Each local government lying, in whole or in part, within the coastal zone shall prepare a local coastal program for that portion of the coastal zone within its jurisdiction ..."

"The precise content of each local coastal program shall be determined by the local government, consistent with Section 30501, in full consultation with the commission and with full public participation."

Chapter 6, Article 2 of the Coastal Act sets forth "Procedure for Preparation, Approval and Certification of Local Coastal Programs." All LCPs must be prepared, reviewed and certified pursuant to this section. On certification of the LCP by the Commission, the local government will resume full permit authority in the Coastal Zone.

The Commission will continue to exercise permit authority in State tidelands. Appeals and LCP amendments will also be heard by the Commission. Development appeals are limited to the following:

- 1. Developments approved by the local government between the sea and the first public road paralleling the sea or within 300 feet of the inland extent of any beach or of the mean high tide line of the sea where there is no beach, whichever is the greater distance.
- 2. Developments approved by the local government not included within paragraph 1. located on tidelands, submerged lands, public trust lands, within 100 feet of any wetland, estuary, stream, or within 300 feet of the top of the seaward face of any coastal bluff.
- 3. Developments approved by the local government not included within paragraph 1. or 2. located in a sensitive coastal resource area if the allegation on appeal is that the development is not in conformity with the implementing actions of the certified local coastal program.
- 4. Any development approved by a coastal community that is not designated as the principle permitted use under zoning ordinance or zoning district map.
- 5. Any development which constitutes a major public works project or a major energy facility.

The Commission pursuant to Section 30519.5 of the Act is also required to review periodically the implementation of the Coastal Act through local government administration of the certified LCP. The section states review shall take place "from time to time, but at least once every five years."

# C. Public Participation

Carlsbad began "coastal planning" in the mid-1970's by undertaking land use studies with the Coastal Commission for the Agua Hedionda Lagoon. The City and Coastal Commission agreed to conduct a "pilot project" for coastal planning for the Agua Hedionda Lagoon area in 1976, prior to the adoption of The Coastal Act of 1976 by the State Legislature. Although the Agua Hedionda pilot project was complete before the "new" Coastal Act went into effect on January 1, 1977, it was agreed that submittal of the plan should take place after this date to allow the plan to be processed as the first Local Coastal Program. During plan preparation, 19 public hearings took place, and an additional nine were conducted during Coastal Commission processing. Carlsbad began city-wide LCP preparation in May of 1977.

A series of events took place during the effort to complete the Agua Hedionda "segment" and preparation of the remaining LCP (see History section, Page 3) which led to numerous additional LCP segments being created. In addition, a consulting firm (PRC Toups) was hired by the Coastal Commission to prepare LCP documents. During this period numerous public hearing were conducted by the City and consultant regarding various segments of the Carlsbad LCP. Because much of the LCP preparation was controversial, there was extensive press coverage, and variety of workshops relating to overall effort, as well as, segmentation.

In 1985, the Coastal Commission staff report on a major amendment for the Mello I and II segments (see History section, Page 3) stated the following:

"While the Carlsbad Mello I and II segments are unique in that they were prepared and approved by the Coastal Commission, they nevertheless involved detailed public participation at the local level. This participation included four public workshops held at the Carlsbad City Chambers by the consultant (PRC Toups), and two hearings by the San Diego Coast Regional Commission.

"Additionally, the State Coastal Commission held two public workshops and hearings on each LCP segment. These workshops and hearings occurred over a two year period from 1980 to 1981."

# D. History

The City of Carlsbad Local Coastal Program consists of six geographic segments: the Agua Hedionda Lagoon LCP segment comprised of (all acreage figures are approximate) 1,100 acres; the Carlsbad Mello I segment with 2,000 acres; the Carlsbad Mello II segment with 5,250 acres; the West Batiquitos Lagoon/Sammis Properties segment with 200 acres; the East Batiquitos Lagoon/Hunt Properties segment with 1,000 acres; and the Village-Barrio segment with 150 acres. The Village-Barrio segment has its own land use plan and implementation program and is not included in this document. See Exhibit I-1, on page 5, for segment locations.

Pursuant to the Public Resources Code Sections 30170 and 30171, the Coastal Commission was required to prepare and approve an LCP for identified portions of the City. This resulted in the two LCP segments known as the Mello I and Mello II segments (State legislator Henry Mello sponsored the legislation which created sections 30170 and 30171). The Mello I and II LCPs were approved by the Coastal Commission in September 1980 and June 1981, respectively. The Agua Hedionda land use plan was prepared by the City and approved by the Coastal Commission on July 1, 1982.

Preparation of the Mello I, Mello II and Agua Hedionda segments resulted in a number of issues and conflicts between the City and Commission over the years. These segments cover a good portion of the city's coastal zone and contain substantial amounts of undeveloped property. Among those issues which surfaced in the preparation of the LCPs were preservation of agricultural lands, protection of steep sloping hillsides and erosion control. The City found the policies of the certified Mello I and II segments regarding preservation of agriculture and steep sloping hillsides to be unacceptable. Following the certification of Mello I and II, the City pursued negotiations with the Commission through a City Council-formed special committee comprised of Commission staff and City officials to resolve issues. In September of 1984 the Governor signed Assembly Bill 3744 (effective January 1, 1985) which eliminated provisions for an "agricultural subsidy program" in Carlsbad's coastal zone.

In the summer of 1985, the City submitted two amendment requests to the Commission and, in October 1985, the Commission certified amendments 1-85 and 2-85 to the Mello I and II segments. These major amendments to the LCP involved changes to the agricultural preservation, steep slope and housing protection policies of the Mello I and II segments. After certification of these amendments, the City adopted the Mello I and II LCP segments and began the process of preparing documents for "effective" certification of the entire LCP.

The West Batiquitos Lagoon/Sammis Properties segment was certified in 1985 along with a coastal development permit for a project comprising the majority of the uplands within that segment. The master plan (Batiquitos Lagoon Educational Park) associated with this project served as the LCP implementing ordinances.

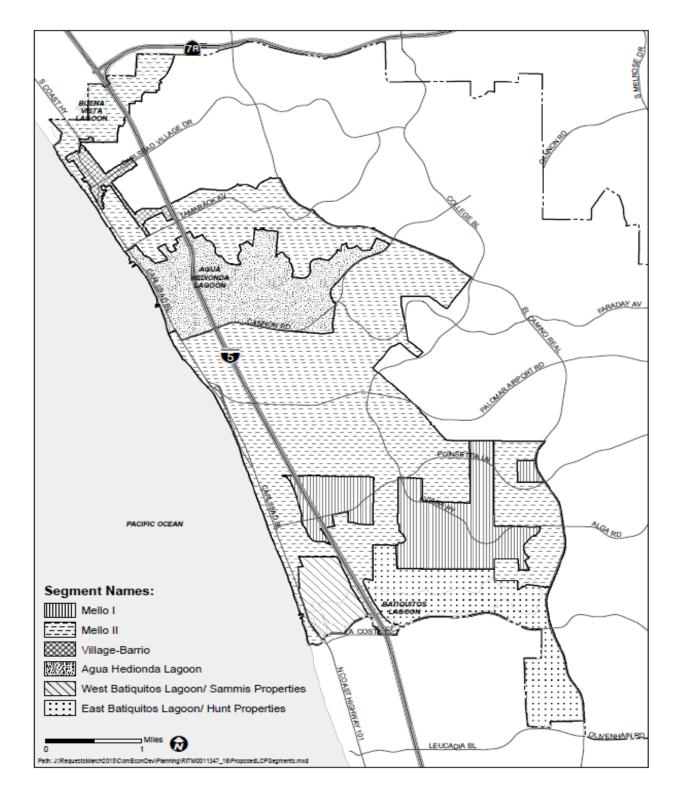
The Village-Barrio segment resulted from the combination of the former Village Area segment and an adjacent portion of the Mello II segment. Furthermore, the plan area of the Village Area segment (previously titled "Village Area Redevelopment" segment) was itself formerly part of the Mello II segment. In August 1984, the Commission approved the segmentation of this 100 acre area from the remainder of the Mello II LCP segment and, at the same time, approved the submitted land use plan for the area. In March of 1988, the Commission approved the Implementation Program for the Village Area Redevelopment segment. The City assumed permit authority for this segment on December 14, 1988. In November 2009, the title of this segment was changed to the "Village Area" segment due to the imminent (July 2010) expiration of the Village Redevelopment Plan; however, the boundaries and policies affecting this segment were unchanged.

In October 2019, the Commission approved the Village and Barrio Master Plan, expanded the boundaries of the former Village Area segment to include the adjacent Barrio neighborhood and changed its name to Village-Barrio segment. Since the Coastal Zone portion of the Barrio was in the Mello II segment, master plan approval included the transfer of this area from the Mello II segment to the Village-Barrio segment. Additionally, several small properties within the boundaries of the master plan were also transferred from the Mello II segment to the Village-Barrio segment. By so doing, all Coastal Zone portions of the master plan are part of the same segment. The Village and Barrio Master Plan serves as both the land use plan and implementation program for the Village-Barrio segment.

The East Batiquitos Lagoon/Hunt Properties segment is comprised of a portion of the original Mello I area and an area annexed (1985) to Carlsbad in and around Batiquitos Lagoon. An area of the segment known as Green Valley, south of the lagoon, the lagoon and the immediate north shore were previously part of the County of San Diego LCP (uncertified). All of this property, at the time of LCP preparation, was in one ownership (Hunt) and was the subject of the Pacific Rim master plan covering the lagoon and

north shore uplands. The segment was certified by the Commission (land use and master plan as implementing ordinances) in March of 1988.

Exhibit I-1 – LCP Segment Boundaries



# II. SEGMENT

# II-1. Mello I Segment

# A. Land Use Policies

(AB 462)	(Now PRC 30170)
Certified 9/80	Amended 10/85

# 1. STANDARD PACIFIC

Policy 1 – Maximum Density of Development

The Standard Pacific property shall be designated for a medium density residential development with a maximum density of 7 dwelling units per gross acre. The property shall be developed using the City's RD-M (Residential-Multiple Zone) or PC (Planned Community) in effect at the date of certification. An overlay zone shall be established incorporating the Coastal Act requirements. All permitted uses in the underlying zone shall be conditional uses in the overlay zone. Divisions of land and other developments as defined in the Coastal Act shall be in accord with the requirements of the Policies contained herein. Poinsettia Lane shall be extended only as generally shown on the PRC Toups land use map to the eastern boundary of the site. The location of Poinsettia Lane is in no way determined by this Local Coastal Program (LCP), however, this LCP is not intended to preclude access to agricultural areas to the east.

Development of the property may occur only under the provisions of the Pacific Rim Country Club and Resort Master Plan, and shall be subject to the requirement of Policy 2 "Agriculture/Planned Development."

# Policy 2 – Buffers

A sturdy fence capable of attenuating noise and dust impacts, generally to be a concrete block wall a minimum of 6 feet in height, shall be provided between residential development and agricultural areas to the north and east. As a partial alternative, utilization of natural topographic separations such as trees, Chaparral, and existing slopes is encouraged, to the extent that such separations can be incorporated into site planning and would accomplish adequate attenuation to noise and dust. Permanent maintenance of this area and any structures, through a homeowners association or other acceptable means, shall be provided as a condition of development.

#### Policy 3 – Drainage, Erosion Control

a. All development must include mitigation measures for the control of urban runoff flow rates and velocities, urban pollutants, erosion and sedimentation in accordance with the requirements of the City's Grading Ordinance, Storm Water Ordinance, Standard Urban Storm Water Mitigation Plan (SUSMP), City of Carlsbad Drainage Master Plan, and the additional requirements contained herein. The SUSMP, dated April 2003 and as amended, and the City of Carlsbad Drainage Master Plan are hereby incorporated into the LCP by reference. Development must also comply with the requirements of the Jurisdiction Urban Runoff Management Program (JURMP) and the San Diego County Hydrology Manual to the extent that these requirements are not inconsistent

with any policies of the LCP. Such mitigation shall become an element of the project and shall be installed prior to the initial grading. At a minimum, such mitigation shall require construction of all improvements shown in the City of Carlsbad Drainage Master Plan between the project site and the lagoon (including the debris basin), revegetation of all graded areas immediately after grading, and mechanism for permanent maintenance if the City declines to accept the responsibility. Construction of drainage improvements may be through formation of an assessment district or through any similar arrangement that allots costs among the various landowners in an equitable manner.

- b. Prior to making land use decisions, the City shall utilize methods available to estimate increases in pollutant loads and flows resulting from proposed future development. The City shall require developments to incorporate structural and non-structural best management practices (BMPs) to mitigate the projected increases to pollutant loads and minimize any increases in peak runoff rate.
- c. Water pollution prevention methods shall be implemented to the maximum extent practicable, and supplemented by pollutant source controls and treatment. Small collection strategies located at, or as close as possible to, the source (i.e., the point where water initially meets the ground) to minimize the transport of urban runoff and pollutants offsite and into a municipal separate storm sewer system (MS4) shall be utilized.
- d. Post-development runoff from a site shall not contain pollutant loads which cause or contribute to an exceedance of receiving water quality objectives or which have not been reduced to the maximum extent practicable.
- e. Development projects should be designed to comply with the following site design principles:
  - 1) Protect slopes and channels to decrease the potential for slopes and/or channels from eroding and impacting storm water runoff.
  - 2) To the extent practicable, cluster development on the least environmentally sensitive portions of a site while leaving the remaining land in a natural undisturbed condition.
  - 3) Preserve, and where possible, create or restore areas that provide important water quality benefits, such as riparian corridors, wetlands and buffer zones. Land acquisition of such areas shall be encouraged.
  - 4) Provide development-free buffer zones for natural water bodies.
  - 5) Minimize the amount of impervious surfaces and directly connected impervious surfaces in areas of new development and redevelopment.
  - 6) Where feasible implement site design/landscape features to slow runoff and maximize onsite infiltration of runoff.
  - 7) Properly design outdoor material storage areas (including the use of roof or awning covers) to minimize the opportunity for toxic compounds, oil and grease, heavy metals, nutrients, suspended solids and other pollutants from entering the storm water conveyance system.
  - 8) Incorporate roof or awning covers over trash storage areas to prevent off-site transport of trash and other pollutants from entering the storm water conveyance system.
  - 9) Limit disturbances of natural water bodies and natural drainage systems caused by development including roads, highways and bridges.
  - 10) Design streets and circulation systems to reduce pollutants associated with vehicles and traffic resulting from development.

- f. Priority projects identified in the SUSMP will incorporate structural BMPs and submit a Water Quality Technical Report as specified in the NPDES permit and in the SUSMP.
- g. Structural BMPs used to meet SUSMP requirements for priority projects shall be based on the California Stormwater Quality Association (CASQA) Stormwater Best Management Practice (BMP) Handbook, dated January 2003 or the current version of the publication, and designed to meet, infiltrate, filter or treat the runoff produced from each storm event up to and including the 85th percentile 24-hour storm event.
- h. Priority projects will include projects increasing impervious area by more than 2,500 square feet or by more than 10% of existing impervious area, that are in, adjacent to or drain directly to Environmentally Sensitive Areas (ESA), identified in the City of Carlsbad Standard Urban Storm Water Mitigation Plan (SUSMP) dated April 2003, using the definitions of "adjacent to" and "draining directly to" that are found in the SUSMP.
- i. The City shall include requirements in all coastal development permit approvals to inspect and maintain required BMPs for the life of the project.
- j. The City will encourage and support public outreach and education regarding the potential water quality impacts of development.
- k. Development shall minimize land disturbance activities during construction (e.g., clearing, grading and cut-and-fill), especially in erosive areas (including steep slopes, unstable areas and erosive soils), to minimize impacts on water quality of excessive erosion and sedimentation. Development shall incorporate soil stabilization BMPs on disturbed areas as soon as feasible.
- 1. Projects within 200 feet of the Pacific Ocean shall be dealt with as "Project Discharging to Receiving Water within Environmentally Sensitive Areas" as defined in Appendix I of the SUSMP, including being treated as a priority project if they create more than 2,500 square feet of impermeable surface or increase the impermeable surface on the property by more than 10%.
- m. Although residential developments of less than 10 units, including single family residences, are generally exempt from the SUSMP priority project requirements, they shall meet those requirements, including achievement of the numerical sizing standard, if they are in, within 200 feet of, or discharging directly to an ESA, including the Pacific Ocean; or shall provide a written report signed by a licensed civil engineer showing that as the project is designed they are mitigating polluted runoff, including dry weather nuisance flows, to the maximum extent practicable.
- n. Detached residential homes shall be required to use efficient irrigation systems and landscape designs or other methods to minimize or eliminate dry weather flow, if they are within 200 feet of an ESA, coastal bluffs or rocky intertidal areas.
- o. The following minor revisions may occur to the Carlsbad SUSMP Storm Water Standards dated April 2003 without an LCP amendment:
  - 1) Addition of new Best Management Practices (BMPs) found to be more protective of water quality than current BMPs or removal of BMPs found to be ineffective. (This does not include removal of BMPs or categories of BMPs on the basis that the City finds them to be infeasible or impracticable).

- 2) Addition of new development categories as Priority Projects.
- 3) Addition of new coastal waters to the map of Environmentally Sensitive Areas.
- 4) Reductions in the area of impervious surfaces used to designate a specific category of Priority Project.
- p. Any minor changes made pursuant to the above list shall be accompanied by a finding that the changes will improve and better protect coastal water quality. The City Engineer or Planning Director shall notify the Executive Director in writing of any of the above listed changes. For any changes not included in the above list, the City shall contact the Executive Director to determine whether an LCP amendment is necessary, and if necessary, shall subsequently apply for an LCP amendment for the changes.

#### Policy 4 - Parking

Parking shall be in conformance with the requirements of the City of Carlsbad Zoning Ordinance.

<u>Policy 5</u> – Environmental Impact Report

Biological and cultural resources on the site shall be identified, and any adverse impacts associated with development mitigated, through a site specific environmental impact report (EIR). Proposed mitigation shall be incorporated in the project design.

#### 2. OCCIDENTAL LAND, INC.

#### Policy 1 – Land Uses

The "Occidental Land, Inc." landowners elected to pay an agriculture conversion fee as required by the Agricultural Subsidy Program established by the Mello II LCP Segment (AB 1971) adopted and certified by the Coastal Commission on June 3, 1981. With the election to pay the agriculture conversion fee, the Agricultural Subsidy Program allowed the "Occidental Land, Inc." properties to be developed in accordance with the land uses described below.

Pursuant to State Legislation in 1984, the Agricultural Subsidy Program was replaced with the Agriculture Conversion Mitigation Fee (Public Resource Code Section 30171.2 and 30171.5) (Mello II Segment Policy 2-1 Option 3).

As per Public Resource Code Section 30171.2, the land use policies established in 1981 by the adoption of the Mello II Segment remained "operative" even though the Agricultural Subsidy Program was replaced.

The Occidental Land parcels are hereby designated as follows:

- (1) The area located east of Interstate 5 and north of Poinsettia Lane shall be designated for residential use at a maximum density of 8 dwelling units per acre.
- (2) The area located east of Interstate 5 and south of Poinsettia Lane shall be designated for residential use at a maximum density of 8 dwelling units per acre.

- (3) The area located west of Interstate 5 and south of Poinsettia Lane shall be designated for visitorserving or neighborhood commercial development according to Chapter 21.26 of the Carlsbad Zoning Ordinance.
- (4) The area located west of Interstate 5 and north of Poinsettia Lane shall be designated for visitorserving or neighborhood commercial development according to Chapter 21.26 of the Carlsbad Zoning Ordinance, provided that a minimum of 35% is developed as visitor serving uses.

# <u>Policy 2</u> – Drainage, Erosion Control

- All development must include mitigation measures for the control of urban runoff flow rates and a. velocities, urban pollutants, erosion and sedimentation in accordance with the requirements of the City's Grading Ordinance, Standard Urban Storm Water Mitigation Plan (SUSMP), City of Carlsbad Drainage Master Plan, and the additional requirements contained herein. The SUSMP, dated April 2003 and as amended, and the City of Carlsbad Drainage Master Plan are hereby incorporated into the LCP by reference. Development must also comply with the requirements of the Jurisdictional Urban Runoff Management Program (JURMP) and the San Diego County Hydrology Manual to the extent that these requirements are not inconsistent with any policies of the LCP. Such mitigation shall become an element of the project and shall be installed prior to initial grading. Mitigation shall also require construction of all improvements shown in the City of Carlsbad Drainage Master Plan and amendments thereto between the project site and the lagoon (including the debris basin), revegetation of all graded areas immediately after grading, and a mechanism for permanent maintenance if the City declines to accept responsibility. The offsite drainage improvements shall be reimbursable to Occidental by use of assessment districts, development agreements or other appropriate means acceptable to the City.
- b. Prior to making land use decisions, the City shall utilize methods available to estimate increases to pollutant loads and flows resulting from proposed future development. The City shall require developments to incorporate structural and non-structural best management practices (BMPs) to mitigate the projected increases in pollutant loads and minimize any increases to peak runoff rate.
- c. Water pollution prevention methods shall be implemented to the maximum extent practicable, and supplemented by pollutant source controls and treatment. Small collection strategies located at, or as close as possible to, the source (i.e., the point where water initially meets the ground) to minimize the transport of urban runoff and pollutants offsite and into a municipal separate storm water system (MS4) shall be utilized.
- d. Post-development runoff from a site shall not contain pollutant loads which cause or contribute to an exceedance of receiving water quality objectives or which have not been reduced to the maximum extent practicable.
- e. Development projects should be designed to comply with the following site design principles:
  - 1) Protect slopes and channels to decrease the potential for slopes and/or channels from eroding and impacting storm water runoff.
  - 2) To the extent practicable, cluster development on the least environmentally sensitive portions of a site while leaving the remaining land in a natural undisturbed condition.

- 3) Preserve, and where possible, create or restore areas that provide important water quality benefits, such as riparian corridors, wetlands and buffer zones. Land acquisition of such areas shall be encouraged.
- 4) Provide development-free buffer zones for natural water bodies.
- 5) Minimize the amount of impervious surfaces and directly connected impervious surfaces in areas of new development and redevelopment.
- 6) Where feasible implement site design/landscape features to slow runoff and maximize on-site infiltration of runoff.
- 7) Properly design outdoor material storage areas (including the use of roof or awning covers) to minimize the opportunity for toxic compounds, oil and grease, heavy metals, nutrients, suspended solids and other pollutants from entering the storm water conveyance system.
- 8) Incorporate roof or awning covers over trash storage to prevent off-site transport of trash and other pollutants from entering the storm water conveyance system.
- 9) Limit disturbances of natural water bodies and natural drainage systems caused by development including roads, highways and bridges.
- 10) Design streets and circulation systems to reduce pollutants associated with vehicles and traffic resulting from development.
- f. Priority projects identified in the SUSMP will incorporate structural BMPs and submit a Water Quality Technical Report as specified in the NPDES permit and in the SUSMP.
- g. Structural BMPs used to meet SUSMP requirements for priority projects shall be based on the California Stormwater Quality Association (CASQA) Stormwater Best Management Practice (BMP) Handbook, dated January 2003 or the current version of that publication, and designed to meet, infiltrate, filter or treat the runoff produced from each storm event up to and including the 85th percentile 24-hour storm event.
- h. Priority projects will include projects increasing impervious area by more than 2,500 square feet or by more than 10% of existing impervious area, that are in, adjacent to or drain directly to "Environmentally Sensitive Areas" (ESA) identified in the City of Carlsbad Standard Urban Storm Water Mitigation Plan (SUSMP) dated April 2003, using the definitions of "adjacent to" and "draining directly to" that are found in the SUSMP.
- i. The City shall include requirements in all coastal development permit approvals to inspect and maintain required BMPs for the life of the project.
- j. The City will encourage and support public outreach and education regarding the potential water quality impacts of development.
- k. Development shall minimize land disturbance activities during construction (e.g., clearing, grading and cut-and-fill), especially in erosive areas (including steep slopes, unstable areas and erosive soils), to minimize impacts on water quality of excessive erosion and sedimentation. Development shall incorporate soil stabilization BMPs on disturbed areas as soon as feasible.
- 1. Projects within 200 feet of the Pacific Ocean shall be dealt with as "Projects Discharging to Receiving Waters within Environmentally Sensitive Areas" as defined in Appendix I of the SUSMP, including being treated as a priority project if they create more than 2,500 square feet of impermeable surface or increase the impermeable surface on the property by more than 10%.

- m. Although residential developments of less than 10 units, including single family residences, are generally exempt from the SUSMP priority project requirements, they shall meet those requirements, including achievement of the numerical sizing standard, if they are in, within 200 feet of, or discharging directly to an ESA, including the Pacific Ocean; or shall provide a written report signed by a licensed civil engineer showing that as the project is designed they are mitigating polluted runoff, including dry weather nuisance flows, to the maximum extent practicable.
- n. Detached residential homes shall be required to use efficient irrigation systems and landscape designs or other methods to minimize or eliminate dry weather flow, if they are within 200 feet of an ESA, coastal bluffs or rocky intertidal areas.
- o. The following minor revisions may occur to the Carlsbad SUSMP Storm Water Standards dated April 2003 without an LCP amendment:
  - 1) Addition of new Best Management Practices (BMPs) found to be more protective of water quality than current BMPs or removal of BMPs found to be ineffective. (This does not include removal of BMPs or categories of BMPs on the basis that the City finds them to be infeasible or impractical).
  - 2) Addition of new development categories as Priority Projects.
  - 3) Addition of new coastal waters to the map of Environmentally Sensitive Areas.
  - 4) Reductions in the area of impervious surfaces used to designate a specific category of Priority Project.
- p. Any minor changes made pursuant to the above list shall be accompanied by a finding that the changes will improve and better protect coastal water quality. The City Engineer or Planning Director shall notify the Executive Director in writing of any of the above listed changes. For any changes not included in the above list, the City shall contact the Executive Director to determine whether an LCP amendment is necessary, and if necessary, shall subsequently apply for an LCP amendment for the changes.

# Policy 3 – Parking

In the event of commercial and/or residential development pursuant to a coastal development permit; parking shall be in conformance with the requirements of the City of Carlsbad Zoning Ordinance.

# Policy 4 – Environmental Impact Report

In the event of commercial and/or residential development pursuant of a coastal development permit, biological and cultural resources on the site shall be identified, and any adverse impacts associated with development mitigated, through a site specific environmental impact report (EIR). Proposed mitigation shall be incorporated in the project design.

# 3. RANCHO LA COSTA (HUNT PROPERTY)

Policy 1 – Not Used

#### Policy 2 - Not Used

- (1) Development of the property may occur only under the provisions of Master Plan, and shall be subject to the requirements of Policy 2 "Agriculture/Planned Development."
- (2) The land uses allowed by the Master Plan shall be compatible with the City of Carlsbad General Plan as amended<sup>1</sup> to provide a combination of residential, commercial (including visitor serving) and open space uses.
- (3) Residential density permitted through the Master Plan shall not exceed that allowed by the City of Carlsbad General Plan<sup>2</sup>.
- (4) All land uses and intensity of use shall be compatible with the protection of sensitive coastal resources.
- (5) Land use intensity shall be consistent with that allowed by the Carlsbad Growth Management Ordinance (Chapter 21.90, Carlsbad Municipal Code)<sup>3</sup>.

The property shall be developed using the existing planned community zone with the additional requirements contained in the policies herein. All developments as defined by the Coastal Act require a coastal development permit and master plan that is consistent with the Carlsbad General Plan. Conversion of any portion of these non-prime agricultural lands as shown on the PRC Toups maps (See Exhibit 3.3) to urban uses pursuant to the master plan shall be allowed if the following findings are made:

- (1a) Conversion would preserve prime agricultural land or concentrate development consistent with Section 30250 of the Public Resources Code; or
- (1b) Continued or renewed agriculture is no longer feasible; or
- (1c) Payment of an agricultural conversion mitigation fee in an amount not less than \$5,000 and not more than \$10,000 per net converted acre has been made; and
- (2) Conversion would be compatible with continued agricultural use on surrounding lands;
- (3) The master plan provides overriding benefits to the resources of Batiquitos Lagoon;
- (4) The master plan provides significant protection and enhancement of environmentally sensitive habitats above and beyond the existing land use control's current requirements.

The amount of agricultural conversion mitigation fee shall be determined by the City Council at the time it considers a development permit for conversion of the property to urban uses and shall reflect the per acre cost of preserving prime agricultural land pursuant to paragraph 1a. The fee shall be deposited in the State Coastal Conservancy Fund and shall be expended in the following order of priority:

<sup>&</sup>lt;sup>1</sup>and adopted as of March 1, 1988.

<sup>&</sup>lt;sup>2</sup>adopted as of March 1, 1988.

<sup>&</sup>lt;sup>3</sup>as adopted as of March 1, 1988, except that any increase in the total number of dwelling units proposed in the Master Plan (2836) shall require review and approval of the Coastal Commission through the LCP amendment process.

- (1) Restoration of natural resources and wildlife habitat in Batiquitos Lagoon, including but not limited to payment for operation and maintenance of a Lagoon enhancement program.
- (2) Development of an interpretive center at Buena Vista Lagoon.
- (3) Restoration of beaches managed for public use in the City of Carlsbad.
- (4) Purchase of agricultural lands for continued agricultural production within the Carlsbad Coastal Zone as determined by the Carlsbad City Council.
- (5) Agricultural improvements which will aid in the continuation of remaining agricultural production within the Carlsbad Coastal Zone as determined by the Carlsbad City Council.

<u>Policy 3</u> – Drainage and Erosion Control

Under the P-C Zone requirements and the development intensities established in Policy 1 – Maximum Density of Development, the development shall conform to the following additional development standards:

Any development proposal that affects steep slopes (25% inclination or greater) shall be required to prepare a slope map and analysis for the affected slopes. Steep slopes are identified on the PRC Toups maps. The slope mapping and analysis shall be prepared during the CEQA environmental review on a project-by-project basis and shall be required as a condition of a coastal development permit.

- (1) For those slopes mapped as possessing endangered plant/animal species and/or Coastal Sage Scrub and Chaparral plant communities, the following policy language would apply:
  - (a) Slopes of 25% grade and over shall be preserved in their natural state, unless the application of this policy would preclude any reasonable use of the property, in which case an encroachment not to exceed 10% of the steep slope area over 25% grade may be permitted. For existing legal parcels, with all or nearly all of their area in slope area over 25% grade, encroachment may be permitted; however, any such encroachment shall be limited so that at no time is more than 20% of the entire parcel (including areas under 25% slope) permitted to be disturbed from its natural state. This policy shall not apply to the construction of roads or the City's Circulation Element or the development of utility systems. Uses of slopes over 25% may be made in order to provide access to flatter areas if there is no less environmentally damaging alternative available.
  - (b) No further subdivisions of land or utilization of Planned Unit Developments shall occur on lots that have their total area in excess of 25% slope unless a Planned Unit Development is proposed which limits grading and development to not more than 10% of the total site area.
  - (c) Slopes and areas remaining undisturbed as a result of the hillside review process, shall be placed in a permanent open space easement as a condition of development approval. The purpose of the open space easement shall be to reduce the potential for localized erosion and slide hazards, to prohibit the removal of native vegetation except for creating

firebreaks and/or planting fire retardant vegetation and to protect visual resources of importance to the entire community.

- (2) For all other steep slope areas, the City Council may allow exceptions to the above grading provisions provided the following mandatory findings to allow exceptions are made:
  - (a) A soils investigation conducted by a licensed soils engineer has determined the subject slope area to be stable and grading and development impacts mitigatable for at least 75 years, or life of structure.
  - (b) Grading of the slope is essential to the development intent and design.
  - (c) Slope disturbance will not result in substantial damage or alteration to major wildlife habitat or native vegetation areas.
  - (d) If the area proposed to be disturbed is predominated by steep slopes and is in excess of 10 acres, no more than one third of the total steep slope area shall be subject to major grade changes.
  - (e) If the area proposed to be disturbed is predominated by steep slopes and is less than 10 acres, complete grading may be allowed only if no interruption of significant wildlife corridors occurs.
  - (f) Because north-facing slopes are generally more prone to stability problems and many cases contain more extensive natural vegetation, no grading or removal of vegetation from these areas will be permitted unless all environmental impacts have been mitigated. Overriding circumstances are not considered adequate mitigation.
- (3) Drainage and runoff shall be controlled so as not to exceed at any time the rate associated with property in its present state, and appropriate measures shall be taken on and/or <u>offsite</u> to prevent siltation of lagoons and other environmentally sensitive areas.
- (4) The appropriate measures shall be installed prior to onsite grading.
- (5) All undevelopable slopes shall be placed in open space easements as a condition of development approval.
- (6) (a) All development must include mitigation measures for the control of urban runoff flow rates and velocities, urban pollutants, erosion and sedimentation in accordance with the requirements of the City's Grading Ordinance, Storm Water Ordinance, Standard Urban Storm Water Mitigation Plan (SUSMP), City of Carlsbad Drainage Master Plan, with the additions and changes adopted herein, such that a natural drainage system is generally preserved for the eastern undeveloped watersheds, but that storm drains are allowed for those western portions of the watershed which have already been incrementally developed. The SUSMP, dated April 2003 and as amended, the City of Carlsbad Drainage Master Plan are hereby incorporated into the LCP by reference. Development must also comply with the requirements of the Jurisdictional Urban Runoff Management Program (JURMP) and the San Diego County Hydrology Manual to the extent that these requirements are not inconsistent with any policies of the LCP.

- (b) Prior to making land use decisions, the City shall utilize methods available to estimate increase in pollutant loads and flows resulting from proposed future development. The City shall require developments to incorporate structural and non-structural best management practices (BMPs) to mitigate the projected increases in pollutant loads and minimize any increases in peak runoff rate.
- (c) Water pollution prevention methods shall be implemented to the maximum extent practicable, and supplemented by pollutant source controls and treatment. Small collection strategies located at, or as close as possible to, the source (i.e., the point where water initially meets the ground) to minimize the transport of urban runoff and pollutants offsite and into a municipal separate storm sewer system (MS4) shall be utilized.
- (d) Post-development runoff from a site shall not contain pollutant loads which cause or contribute to an exceedance of receiving water quality objectives or which have not been reduced to the maximum extent practicable.
- (e) Development projects should be designed to comply with the following site design principles:
  - 1) Protect slopes and channels to decrease the potential for slopes and/or channels from eroding and impacting storm water runoff.
  - 2) To the extent practicable, cluster development on the least environmentally sensitive portions of a site while leaving the remaining land in a natural undisturbed condition.
  - 3) Preserve, and where possible, create or restore areas that provide important water quality benefits, such as riparian corridors, wetlands and buffer zones. Land acquisition of such areas shall be encouraged.
  - 4) Provide development-free buffer zones for natural water bodies.
  - 5) Minimize the amount of impervious surfaces and directly connected impervious surfaces in areas of new development and redevelopment.
  - 6) Where feasible implement site design/landscape features to slow runoff and maximize on-site infiltration of runoff.
  - 7) Properly design outdoor material storage areas (including the use of roof or awning covers) to minimize the opportunity for toxic compounds, oil and grease, heavy metals, nutrients, suspended solids and other pollutants from entering the storm water conveyance system.
  - 8) Incorporate roof or awning covers over trash storage areas to prevent off-site transport of trash and other pollutants from entering the storm water conveyance system.
  - 9) Limit disturbances of natural water bodies and natural drainage systems caused by development including roads, highways and bridges.
  - 10) Design streets and circulation systems to reduce pollutants associated with vehicles and traffic resulting from development.
- (f) Priority projects identified in the SUSMP will incorporate structural BMPs and submit a Water Quality Technical Report as specified in the NPDES permit and in the SUSMP.

- (g) Structural BMPs used to meet SUSMP requirements for priority projects shall be based on the California Stormwater Quality Association (CASWA) Stormwater Best Management Practice (BMP) Handbook, dated January 2003 or the current version of that publication, and designed to meet, infiltrate, filter or treat the runoff produced from each storm event up to and including the 85th percentile 24-hour storm event.
- (h) Priority projects will include projects increasing impervious area by more than 2,500 square feet or by more than 10% of existing impervious area, that are in, adjacent to or drain directly to Environmentally Sensitive Areas (ESA), identified in the City of Carlsbad Standard Urban Storm Water Mitigation Plan (SUSMP) dated April 2003, using the definitions of "adjacent to" and "draining directly to" that are found in the SUSMP.
- (i) The City shall include requirements in all coastal development permit approvals to inspect and maintain required BMPs for the life of the project.
- (j) The City will encourage and support public outreach and education regarding the potential water quality impacts of development.
- (k) Development shall minimize land disturbance activities during construction (e.g., clearing, grading and cut-and-fill), especially in erosive areas (including steep slopes, unstable areas and erosive soils), to minimize impacts on water quality of excessive erosion and sedimentation. Development shall incorporate soil stabilization BMPs on disturbed areas as soon as feasible.
- (1) Projects within 200 feet of the Pacific Ocean shall be dealt with as "Projects Discharging to Receiving Waters within Environmentally Sensitive Areas" as defined in Appendix I of the SUSMP, including being treated as a priority project if they create more than 2,500 square feet of impermeable surface or increase the impermeable surface on the property by more than 10%.
- (m) Although residential developments of less than 10 units, including single family residences, are generally exempt from the SUSMP priority project requirements, they shall meet those requirements, including achievement of the numerical sizing standard, if they are in, within 200 feet of, or discharging directly to an ESA including the Pacific Ocean; or shall provide a written report signed by a licensed civil engineer showing that as the project is designed they are mitigating, polluted runoff, including dry weather nuisance flows, to the maximum extent practicable.
- (n) Detached residential homes shall be required to use efficient irrigation systems and landscape designs or other methods to minimize or eliminate dry weather flow, if they are within 200 feet of an ESA, coastal bluff or rocky intertidal areas.
- (o) The following minor revisions may occur to the Carlsbad SUSMP Storm Water Standards dated April 2003 without an LCP amendment:
  - Addition of new Best Management Practices (BMPs) found to be more protective of water quality than current BMPs or removal of BMPs found to be ineffective. (This does not include removal of BMPs or categories of BMPs on the basis that the City finds them to be infeasible of impractical).

- 2) Addition of new development categories as Priority Projects.
- 3) Addition of new coastal waters to the map of Environmentally Sensitive Areas.
- 4) Reduction in the area of impervious surfaces used to designate a specific category of Priority Project.
- (p) Any minor changes made pursuant to the above list shall be accompanied by a finding that the changes will improve and better protect coastal water quality. The City Engineer or Planning Director shall notify the Executive Director in writing of any of the above listed changes. For any changes not included in the above list, the City shall contact the Executive Director to determine whether an LCP amendment is necessary, and if necessary, shall subsequently apply for an LCP amendment for the changes.
- (7) Mitigation measures tailored to project impacts and consistent with the control of cumulative development shall be implemented prior to development in accordance with the following additional criteria:
  - (a) Submittal of a runoff control plan designed by a licensed engineer qualified in hydrology and hydraulics, which would assure no increase in peak runoff rate from the developed site over the greatest discharge expected from the existing undeveloped site as a result of a 10-year frequency storm. Runoff control shall be accomplished by a variety of measures, including, but not limited to, onsite catchment basins, detention basins, siltation traps and energy dissipators and shall not be concentrated in one area or a few locations.
  - (b) Detailed maintenance arrangements and various alternatives for providing the ongoing repair and maintenance of any approved drainage and erosion control facilities.
  - (c) All permanent runoff and erosion control devices shall be developed and installed prior to or concurrent with any onsite grading activities.
  - (d) All areas disturbed by grading, but not completed during the construction period, including graded pads, shall be planted and stabilized prior to October 1st with temporary or permanent (in the case of finished slopes) erosion control measures and native vegetation. The use of temporary erosion control measures, such as berms, interceptor ditches, sandbagging, filtered inlets, debris basins and silt traps, shall be utilized in conjunction with plantings to minimize soil loss from the construction site. Said planting shall be accomplished under the supervision of a licensed landscaped architect and shall consist of seeding, mulching, fertilization and irrigation adequate to provide 90 percent coverage within 90 days. Planting shall be repeated, if the required level of coverage is not established. This requirement shall apply to all disturbed soils, including stockpiles.

# Policy 4 – Buffer/Open Space

A sturdy fence, generally a minimum of a 6 ft. concrete block wall, shall be provided between residential development and agricultural areas. Natural topographic separations such as trees, Chaparral, and slopes shall be included if those features would be protected by the provisions of Policies 1 through 3. Permanent maintenance through a homeowners association or other acceptable means shall be provided

as a condition of development. Roads shall be designed as much as possible to function as buffers between agriculture and residences. The P-C zone requirement of open space can be used in conjunction with this requirement.

Policy 5 – Parking/Siting

Due to severe site constraints, innovative siting and design criteria (including shared use of driveways, clustering, tandem parking, pole construction) shall be incorporated in the master plan to minimize the paved surface area.

Policy 6 - Environmental Impact Report

Biological and cultural resources on the site shall be identified, and any adverse impacts associated with development mitigated, through a site specific environmental impact report (EIR). Proposed mitigation shall be incorporated in the project design.

<u>Policy 7</u> – Protection of Sensitive Native Vegetation Areas

The Carlsbad Habitat Management Plan (HMP) is a comprehensive, citywide program to identify how the city, in cooperation with federal and state agencies, can preserve the diversity of habitat and protect sensitive biological resources within the city and the Coastal zone.

The HMP has been prepared as part of the San Diego County Multiple Habitat Conservation Program (MHCP). The MHCP will establish a coordinated habitat preserve system to protect listed species and rare native vegetation while accommodating regional development needs. The HMP provides a comprehensive plan for creation and management of proposed preserve areas in the coastal zone, along with appropriate criteria for development requirements and delineation of development/preservation boundaries. The creation of an effective habitat preserve requires a careful balancing of acquisition, preservation and mitigation requirements, as well as enforceable monitoring, remediation and an adequately funded maintenance program for the preserve area.

Section 30240(a) of the Coastal Act establishes a specific mandate for resource preservation. It states, in part, "environmentally sensitive habitat areas shall be protected against any significant disruption of habitat values…" Environmentally sensitive habitat area (ESHA) is defined in Section 30107.5 of the Coastal Act as "any area in which plant or animal life or their habitats are either rare or especially valuable because of their special nature or role in an ecosystem and which could be easily disturbed or degraded by human activities and developments.

The regional nature of the habitat preservation effort sets the MHCP and HMP apart from other plans affecting ESHA, where the noncomprehensive nature of the plans and lack of regional resource protection standards require more stringent limitations to coastal ESHA impacts for individual sites. The clustering and concentration of development away from sensitive areas that will result from the proposed standards contained in the HMP and identified in the policies below will provide a larger, more contiguous preserve area than if development on the same properties were to be approved on a lot-by-lot basis.

# 7-1.1 Habitat Management Plan

The document titled "Habitat Management Plan for Natural Communities in the City of Carlsbad, December 1999 with Two Addenda" (hereafter referred to as HMP) is incorporated herein by reference. The Second Addendum dated December 2002 contains additional conservation standards and habitat protection policies that apply within the Coastal Zone. The HMP has been developed so as to implement and be consistent with all other provisions of this LCP, as amended. Any changes to the HMP that affect development within the coastal zone (including, but not limited to, changes to mitigation requirements) shall be certified by the Coastal Commission as LCP amendments prior to becoming effective.

# 7-1.2 Environmentally Sensitive Habitat Areas (ESHA)

Pursuant to Section 30240 of the California Coastal Act, environmentally sensitive habitat areas, as defined in Section 30107.5 of the Coastal Act, shall be protected against any significant disruption of habitat values, and only uses dependent on those resources shall be allowed within those areas.

# 7-1.3 Coastal Sage Scrub

Coastal Sage Scrub is a resource of particular importance to the ecosystems of the Coastal Zone, due in part to the presence of the Coastal California gnatcatcher (Federal Threatened) and other species. Properties containing Coastal Sage Scrub shall conserve a minimum 67% of the Coastal Sage Scrub and 75% of the gnatcatchers onsite. Conservation of gnatcatchers shall be determined in consultation with the wildlife agencies.

# 7-1.4 Oak Woodland

An oak woodland is a closed to relatively open stand of trees within which a dominant tree species is a species of oak. In coastal southern California, that species is generally Coast Live Oak (Quercus agrifolia), which is commonly found on slopes and riparian situations. Shrubs vary from occasional to common and the herb layer is often continuous and dominated by a variety of annual grasses.

# 7-1.5 Streams

A stream is a topographical feature with a clear bed and bank that periodically conveys water.

# 7-1.6 Ephemeral Drainages and Ephemeral Streams

Ephemeral drainages and ephemeral streams are topographic features that convey water, but only during and shortly after rainfall events in a typical year.

# 7-1.7 Wetlands

Pursuant to California Public Resources Code Section 30121 and Title 14, California Code of Regulations Section 13577(b), 'wetland' means lands within the coastal zone, which may be covered periodically or permanently with shallow water and include saltwater marshes, freshwater marshes, open or closed brackish water marshes, swamps, mudflats and fens. Wetland shall include land where the water table is at, near or above the land surface long enough to promote the formation of hydric soils or to support the growth of hydrophytes and shall also include those types of wetlands where vegetation is

lacking and soil is poorly developed or absent as a result of frequent and drastic fluctuations of surface water levels, wave action, water flow, turbidity or high concentrations of salts or other substances in the substrate. A preponderance of hydric soils or a preponderance of wetland indicator species shall be considered presumptive evidence of wetland conditions.

Wetlands shall be delineated following the definitions and boundary descriptions in Section 13577 of the California Code of Regulations.

Pursuant to California Public Resources Code Section 30233, no impacts to wetlands shall be allowed except as provided in that Section.

# 7-1.8 Wetland Mitigation Requirements

If impacts to a wetland are allowed consistent with Policy 7-1.7, mitigation shall be provided at a ratio of 3:1 for riparian impacts and 4:1 for saltwater or freshwater wetland or marsh impacts.

#### 7-1.9 No Net Loss of Habitat

There shall be no net loss of Coastal Sage Scrub, Maritime Succulent Scrub, Southern Maritime Chaparral, Southern Mixed Chaparral, Native Grassland and Oak Woodland within the Coastal Zone of Carlsbad. Mitigation for impacts to any of these habitat types, when permitted, shall include a creation component that achieves the no net loss standard. Substantial restoration of highly degraded areas (where effective functions of the habitat type have been lost) may be substituted for creation subject to the consultation and concurrence of the U.S. Fish and Wildlife Service and the California Department of Fish and Game (wildlife agencies). The Coastal Commission shall be notified and provided an opportunity to comment upon proposed substitutions of substantial restoration for the required creation component. Development shall be consistent with Policy 7-1.2 of this section, unless proposed impacts are specifically identified in the HMP; these impacts shall be located to minimize impacts to Coastal Sage Scrub and maximize protection of the Coastal California gnatcatcher and its habitat.

#### 7-1.10 Upland Habitat Mitigation Requirements

Where impacts to the habitants stated in 7-1.9 are allowed, mitigation shall be provided as follows:

- a. The no net loss standard shall be satisfied as stated in 7-1.9. Typically this will consist of creation of the habitat type being impacted (or substantial restoration where allowed) at a ratio of at least 1:1 as provided in the HMP.
- b. Onsite preservation is not eligible for mitigation credit in the coastal zone except as provided in subsection g. below.
- c. Impacts to Coastal Sage Scrub shall be mitigated at an overall ratio of 2:1, with the creation component satisfying half of the total obligation. The remainder of the mitigation obligation shall be satisfied pursuant to the provisions of the HMP.
- d. Impacts to Southern Maritime Chaparral or Maritime Succulent Scrub shall be mitigated at an overall ratio of 3:1, with the creation component satisfying one-third of the total obligation. The remainder of the mitigation obligation shall be satisfied pursuant to the provisions of the HMP.

- e. Impacts to Southern Mixed Chaparral, Native Grassland and Oak Woodland shall be mitigated respectively at ratios of 1:1, 3:1 and 3:1, with the creation component satisfying the obligation or one-third of the total obligation. The remainder of the mitigation obligation shall be satisfied pursuant to the provisions of the HMP.
- f. Mitigation for impacts within the coastal zone should be provided within the coastal zone if possible, particularly the 1:1 creation component, in order to have no net loss of habitat within the coastal zone. Mitigation measures on land outside the Coastal Zone may be acceptable if such mitigation would clearly result in higher levels of habitat protection and value and/or would provide significantly greater mitigation ratios and the mitigation area is part of the HMP. Land area inside and outside the coastal zone which serves as mitigation for habitat impacts in the coastal zone shall be permanently retired from development potential and secured as part of the HMP preserve management plan as a condition of development approval.
- g. Onsite of off-site open space preserve areas may be utilized to satisfy required mitigation for habitat impacts associated with development if the preserve areas are disturbed and suitable for restoration or enhancement, or they are devoid of habitat value and therefore suitable for the 1:1 mitigation component requiring creation or substantial restoration of new habitat. Substantial restoration is restoration that has the effect of qualitatively changing habitat type and may meet the creation requirement if it restores habitat type that was historically present, but has suffered habitat conversion or such extreme degradation that most of the present dominant species are not part of the original vegetation. Substantial restoration contrasts with enhancement activities, which include weeding or planting within vegetation that retains its historical character, and restoration of disturbed areas to increase the value of existing habitat which may meet other mitigation requirements pursuant to the HMP.
- h. Habitat mitigation requirements other than the creation or substantial restoration component may be partially or wholly fulfilled by acquisition of existing like habitat and/or retirement of development credits on existing like habitat with permanent preservation as part of the HMP preserve management plan.
- i. All mitigation areas, onsite and offsite, shall be secured with a conservation easement in favor of the wildlife agencies. In addition, a preserve management plan shall be prepared for the mitigation areas, to the satisfaction of the City, the wildlife agencies and the Coastal Commission. The preserve management plan shall ensure adequate funding to protect the preserve as open space and to maintain the biological values of the mitigation areas in perpetuity. Management provisions and funding shall be in place prior to any impacts to habitat. At a minimum, monitoring reports shall be required as a condition of development approval after the first and third year of habitat mitigation efforts. The preserve management plan shall be incorporated into the Implementation Plan of the LCP through an LCP amendment within one year of Commission certification of the HMP as part of the certified LCP.
- j. If any conflict should arise between the Policies of the LCP and the provisions of the HMP, the LCP shall take precedence. If any conflict should arise between the policies of the certified Mello I LUP and the certified Implementation Plan the policies of the certified Mello I LUP shall take precedence.

# 7-1.11 Highly Constrained Properties

There are properties in the Coastal Zone that are entirely or almost entirely constrained by environmentally sensitive habitat area (ESHA). In these cases, one of the following additional standards shall apply:

- a. If more than 80% of the property by area is covered with ESHA at least 75% of the property shall be conserved, OR
- b. If the City, with the concurrences of the wildlife agencies and the Coastal Commission through an LCP amendment, approved a Hardline preserve boundary for any of the above-described properties as part of the HMP, then the amount of onsite preservation as identified in the Hardline boundary shall apply.
- 7-1.12 Buffers and Fuel Modification Zones

Buffers shall be provided between all preserved habitat areas and development. Minimum buffer widths shall be provided as follows:

- a. 100 feet for wetlands
- b. 50 feet for riparian areas
- c. 20 feet for all other native habitats (coastal sage scrub, southern maritime chaparral, maritime succulent scrub, southern mixed chaparral, native grassland, oak woodland).

Buffer widths shall be measured from the edge of preserved habitat nearest the development to the closest point of development. For wetlands and riparian areas possessing an unvegetated bank or steep slope (greater than 25%), the buffer shall be measured from the top of the bank or steep slope rather than the edge of habitat, unless there is at least 50 feet between the riparian or wetland area and the toe of the slope. If the toe of the slope is less than 50 feet from the wetland or riparian area, the buffer shall be measured from the top of the slope.

Any proposed reductions in buffer widths for a specific site shall require sufficient information to determine that a buffer of lesser width will protect the identified resources. Such information shall include, but is not limited to, the size and type of the development and/or proposed mitigation (such as planting of vegetation or the construction of fencing) that will also achieve the purposes of the buffer. The California Department of Fish and Game, the U.S. Fish and Wildlife Service, and the Coastal Commission staff shall be consulted in such buffer determinations.

No development, grading or alterations, including clearing of vegetation, shall occur in the buffer area, except for:

- a. Fuel modification Zone 3 to a maximum of 20 feet for upland and non-riparian habitat. No fuel modification shall take place within 50 feet of riparian areas, wetlands or oak woodland.
- b. Recreation trails and public pathways within the first 15 feet of the buffer closest to the development, provided that construction of the trail or pathway and its proposed use is consistent with the preservation goals for the adjacent habitat and that appropriate measures are taken for physical separation from sensitive areas.

Buffer areas that do not contain native habitat shall be landscaped using native plants. Signage and physical barriers such as walls or fences shall be required to minimize edge effects of development.

7-1.13 Hardline Preserve Boundaries

The purpose of the standards listed above is to ensure that the future development is sited to preserve the maximum amount of ESHA within the coastal zone, and to establish viable habitat corridors and preserve areas. If the City, with the concurrence of the wildlife agencies and the Coastal Commission through an LCP amendment subsequently approves a Hardline preserve boundary for any properties as part of the HMP, then the onsite preservation included in the Hardline preserve boundary shall apply.

# 7-1.14 Steep Slope Encroachments

The percentage of steep slope encroachment allowed by the drainage and erosion control policies may be modified for development consistent with the habitat protection policies listed above and approved as part of the adopted HMP.

### 7-1.15 Invasive Plants

The use of invasive plant species in the landscaping for developments such as those identified in Table 12 of the HMP shall be prohibited.

# 4. FINDINGS

The Commission hereby finds and declares as follows:

(1) Agriculture

The Mello Bill Properties (AB462) LCP contains a number of issues related to preservation of agricultural lands. These issues pertain to suitability of the soils for agricultural use, economic feasibility of agriculture, necessity of buffer areas between agricultural and urban uses, and relationship to the balance of the Carlsbad LCP and a comprehensive city-wide agricultural preservation program. Findings dealing with these issues and supporting the policy recommendations are provided below:

(a) <u>Suitability of the Soils</u> – The Mello Bill Properties contain a variety of soil types. These soil types include Class III and IV soils designated by the Soil Conservation Service of the U.S. Department of Agriculture as suitable for growing truck crops, tomatoes, flowers and other crops. In the case of the Standard Pacific and Rancho La Costa properties, portions of the sites include soils designated as Class VIII with little or no agricultural value (Ref. Figure 1 of the PRC Toups Report for soil designations).

The California Coastal Act of 1976 contains the following provisions related to preservation of agricultural lands:

#### SEC. 30241

The maximum amount of prime agricultural land shall be maintained in agricultural production to assure the protection of the areas' agricultural economy, and conflicts shall be minimized between agricultural and urban land uses through all of the following:

- (a) By establishing stable boundaries separating urban and rural areas, including, where necessary, clearly defined buffer areas to minimize conflicts between agricultural and urban land uses.
- (b) By limiting conversions of agricultural lands around the periphery of urban areas to the lands where the viability of existing agricultural use is already severely limited by conflicts with urban uses and where the conversion of the lands would complete a logical and viable neighborhood and contribute to the establishment of a stable limit to urban development.
- (c) By developing available lands not suited for agriculture prior to the conversion of agricultural lands.
- (d) By assuring that public service and facility expansions and nonagricultural development do not impair agricultural viability, either through increased assessment costs or degraded air and water quality.
- (e) By assuring that all divisions of prime agriculture lands, except those conversions approved pursuant to sub-division (b) of this section, and all development adjacent to prime agricultural lands shall not diminish the productivity of such prime agricultural lands.

### SEC. 30242

All other lands suitable for agricultural use shall not be converted to nonagricultural uses unless (1) continued or renewed agricultural use is not feasible, or (2) such conversion would preserve prime agricultural land or concentrate development consistent with Section 30250. Any such permitted conversion shall be compatible with continued agricultural use on surrounding lands.

(2) Environmentally Sensitive Habitat

The PRC Toups Report identifies the Coastal Sage Scrub and mixed Chaparral found on the steeper slopes of the Rancho La Costa property as having significant habitat resource value. These areas exhibit a large number and diversity of both plant and animal species, several of which could be threatened because of conversion to urban or agricultural use. The Coastal Plan identifies Batiquitos Lagoon, as a resource of statewide significance and an environmentally sensitive habitat. All of the Standard Pacific and Rancho La Costa properties are located in the Batiquitos Lagoon Watershed. A portion of Occidental is so located. Batiquitos Lagoon is approximately 600 acres and provides habitat for more than 75 species of waterfowl and shore birds, including migratory shore birds which feed in the shallow ponds both west and east of the freeway. Batiquitos Lagoon is given priority protection under Section 30233(c) because it has been identified as a critical coastal wetland by the Department of Fish and Game.

Sections 30230, 30231, 30233, 30236 and 30240 of the Coastal Act are applicable to environmentally sensitive habitat areas. Essentially all these provisions of the Coastal Act are concerned with the preservation and protection of environmentally sensitive habitat areas. Environmentally sensitive habitat areas are defined as "any area in which plant or animal life or their habitats are either rare or especially valuable because of their special nature or role in an ecosystem and which could be easily disturbed or degraded by human activities and developments" (Coastal Act, Section 30107.5). Batiquitos Lagoon can be adversely impacted by development in a number of ways. Batiquitos Lagoon is directly affected by such things as

erosion of the upland hill areas transporting sediment into the lagoon, and by excessive nutrient loads from agricultural land uses. The steep slopes which contain the coastal mixed Chaparral on the Rancho La Costa site will be degraded or destroyed by extensive grading activity.

To protect Batiquitos Lagoon from increased sedimentation as a result of urbanization, PRC Toups recommended conformance to the draft Carlsbad Master Drainage Plan and restriction of construction on slopes in excess of 25%. The Carlsbad Master Drainage Plan proposes phased incremental construction of underground sewers along all of the drainage courses in the Mello I Bill LCP area. The Master Drainage Plan also proposes a new grading ordinance that provides controls over urban runoff, but does not contain any restrictions upon grading season.

There are two problems with sedimentation that are of special concern to the Commission because of their effects on Batiquitos: increased sedimentation from the urban development process, and increased streambed erosion resulting from paving and storm drains in urbanized areas. Several publications note the dramatic increase in sediment production caused by urbanization, "Effects of Urbanization of Sedimentation and Flood flows in Colma Basin, California" by J. M. Knott USGS notes an increase in sedimentation to 130 times predevelopment rates. Increases of 100-fold are also noted in <u>Evaluation and Control of Soil Erosion in Urbanizing Watersheds</u> by Chang-Ning Chen while even more dramatic increases are related in "Control of Sediments Resulting from Highway Construction and Land Development" by the U.S. Environmental Protection Agency, 1971. The Commission has observed these effects throughout San Diego County, and finds that stringent controls over the timing of grading and policies to assure revegetation are necessary to minimize these increases. The policies of the certified LCP provide controls and policies analogous to those required by the Commission in its permit decisions.

The second major problem with sedimentation, and the major long term concern, is increased flood flows due to urbanization. The Commission's own consultant, Karen Prestegard, in "Stream and Lagoon Channels of the Los Peñasquitos Watershed, California, with an Evaluation of Possible Effects of Proposed Urbanization," reported that increased urban runoff can cause streambed erosion for periods of 20 to 30 years, and is the major cause of increased sediment deposition in San Diego County. The problems of streambed erosion have been dramatic in San Diego, notably at Crest and Luz Canyons, and also within the watershed of Batiquitos Lagoon in the formation of a canyon along Batiquitos Lane, and in the dramatic increases in deltas at the western and eastern end of the lagoon. The Commission finds that phased construction of storm drains is not sufficient to mitigate the effects of urbanization because unlined portions of drainageways continue to erode at an even more rapid rate after construction upstream. The Commission is also concerned that construction of artificial drainageways avoids the benefits of filtration of urban runoff accomplished through natural drainageways. Within the LCP area, there are two drainageways along the western edge of the property where urbanization has already caused serious erosion problems. Portions of Occidental Land and the entire Standard Pacific site drain into this area. In these two areas, natural drainageways are no longer practical. The PRC Toups Report recommended installation of artificial drains on an incremental basis (project by project). The Commission finds that such a recommendation would exacerbate the erosion and rejects that recommendation. Instead, the Commission has adopted policies that require construction of drainage facilities to resolve existing erosion problems prior to any further development. The policy language provides for use of an assessment district, or any similar method, so that all developers causing the erosion problem would contribute equitably to

the solution. The Commission recognizes that this may place an additional burden on the initial developer, but notes that methods such as development agreements are in common use in San Diego County. The Commission also notes that installation of artificial drains are generally more economical than detention of storm water onsite. Finally, the immediate resolution of the existing erosion problem is strongly encouraged by the provision of Section 30231 that "productivity...shall be maintained and, where feasible, restored through controlling runoff.

In the remainder of the LCP (principally the Rancho La Costa site) it is possible and of substantial benefit to the preservation of the lagoon to design a drainage system that maintains existing, natural drainageways. Therefore, LCP policies have been adopted which require controls preventing increased runoff to be included as an integral element of development.

Although the approach outlined in these policies and in these findings relies heavily upon engineered facilities to reduce peak runoff, it must be recognized that there are limits to the effectiveness of such controls. Rancho La Costa is a series of steep canyons draining in a northsouth direction into Batiquitos Lagoon. It contains highly erodible soils and is very susceptible to degradation. Further, because of the proximity of this area to the lagoon, and because it takes a period of up to five years for revegetation to reduce sedimentation below the levels of an undisturbed site, land use designations must reflect the limitations of the land. Without such limits on overall development intensity, grading of the site could lead to massive siltation during and after initial grading, regardless of mitigation measures. The Commission cannot agree that the PRC Toups recommendation of an overall density of 0 to 4 units per acre provides for land uses reflecting the limitations of the land. Further, the PRC Toups recommendation to concentrate development off of slopes in excess of 25% do not articulate a compelling distinction for not restricting development on slopes between 10% and 25%. The information in the background reports indicates that virtually all of the land in this LCP over 10% slope (and some of the land under 10% slope) is identified within the LCP as having moderate to high, or very high erosion hazard by the Soil Conservation Service. Therefore, the Commission finds that it is necessary to provide land use policies that establish land use intensities reflecting the limitations of the natural terrain. The policies, approved in this staff recommendation recognize the relationship of development density to the natural carrying capacity of the land, only as so revised can the Commission find the Land Use Plan consistent with the habitat protection policies of the Coastal Act.

(3) Hazard Areas

The Mello Bill LCP indicates that geographical hazards can be grouped into two basic categories:

- (a) Landslides, slope instability, and soil erosion problems.
- (b) Seismic hazards.

Section 30253 of the Coastal Act indicates that new development shall "minimize risks to life and property in areas of high geologic, flood, and fire hazard..." and "assure stability and structural integrity, and neither create nor contribute significantly to erosion, geologic instability, or destruction of the site or surrounding area..."

In the technical background report on hazards, prepared by PRC Toups Corporation, landslide prone areas have been generally identified. None are within the Mello Bill LCP. However,

much of the Mello Bill LCP contains properties designated as "accelerated erosion prone areas" which drain into Batiquitos Lagoon. Much of the Mello Bill LCP properties are designated by the U.S. Department of Agriculture Soil Conservation Service as having a high erosion hazard. Because of this, and the fact that Batiquitos Lagoon is an environmentally sensitive habitat area, the Commission finds that the additional erosion control policies are necessary. These policies require that development:

- conform to the draft Carlsbad Master Drainage Plan;
- limit time of year for grading to the dry season;
- control increased runoff;
- maintain drainage and erosion control facilities;
- plant and stabilize graded areas; and
- be concentrated on the flatter portions of the site.

With these policies, the Commission finds the Mello Bill LCP in conformity with Section 30253 of the Coastal Act.

With regards to seismic hazards, the Mello Bill LCP recognizes that there is a "relatively very high earthquake hazard in the study area." However, no proven active faults exist in the study area. The technical background report on hazards prepared by PRC Toups Corporation recommends that Uniform Building Code be implemented and that geologic/soils investigations be prepared for all subdivisions to mitigate potential seismic risks. The City of Carlsbad currently follows their procedures. The Commission finds that while additional technical search assessing seismic hazards should be encouraged, the implementation of the above procedures are adequate to find the LCP in conformity with Section 30253 of the Coastal Act.

(4) Public Works

As part of the technical background reports prepared by PRC Toups Corporation for the balance of the Carlsbad LCP, an evaluation of sewer, water, and traffic circulation systems in the City of Carlsbad was performed. These issues, which are basically city-wide or regional issues, are more appropriately addressed in the balance of the Carlsbad LCP. The PRC Toups Report contains the following summary statement.

"In summary, major water, sewer and traffic circulation systems are either available or must be provided across the southern section of Carlsbad to serve urban development to the east. These systems can also serve the Mello Bill properties. The issues, therefore, concern alignment of these needed facilities. Most important of these systems concerns the construction of Poinsettia Lane. This road is needed as a major arterial by 1995. A complete analysis of transportation needs and projections is contained within the Public Works Technical Paper within the Carlsbad LCP."

The Commission finds that the issues of water, sewer, and traffic circulation and the alignment of these facilities are more appropriately addressed in the balance of the Carlsbad LCP. With regards to access, Poinsettia Lane may be extended from its current terminus eastward to the eastern boundary of the Standard Pacific site. In the balance of the Carlsbad LCP, the extension of Poinsettia Lane through coastal zone agricultural areas shall be analyzed. The Commission

makes no finding at this time that the road is needed, or may be extended. With this stipulation, the Commission finds the Mello Bill LCP in conformity with Section 30254 of the Coastal Act.

(5) Recreation and Visitor-Serving Facilities

Several Coastal Act policies require consideration of visitor-serving uses. The Mello Bill highlighted public recreation as one of the Chapter 3 policies to be specifically addressed in this LCP. Other applicable policies of the Act include Sections 30212.5, 30213, 30222, 30223 and 302500(c). Of particular interest is 30222 which states:

"The use of private lands suitable for visitor-serving commercial recreational facilities designed to enhance public opportunities for coastal recreation shall have priority over private residential, general industrial, or general commercial development, but not over agriculture or coastal-dependent industry."

This section of the Act clearly indicates that sites suitable for visitor-serving commercial recreational facilities have priority over private residential, general commercial and industrial uses, <u>but not over agriculture</u>. The Occidental Land, Inc. property located adjacent to I-5 is appropriate for visitor-serving facilities. The need for additional visitor-serving facilities in the Carlsbad area is documented by PRC Toups and its technical background report. If Occidental elects to develop according to a master plan, it is required to provide 35% of the commercial uses as visitor-serving. The Commission finds that such a policy is required to implement Section 30222. The Commission finds that it has protected public recreational opportunities by encouraging visitor-serving uses.

(6) Visual/Land Resources

Sections 30244, 30251 and 30252 of the Coastal Act address the visual resource issues. In response to these Sections of the Coastal Act, PRC Toups recommends several actions, including:

- $\Box$  sign control;
- □ parking requirements;
- □ implementation of the Scenic Preservation Overlay Zone of the City of Carlsbad on the Occidental Land, Inc. property;
- preservation of natural vegetation on steep slopes; and
- preservation/mitigation of archaeological resources.

The purpose of these recommendations is to ensure that visual, archaeological and natural resources are protected, preserved or where necessary mitigated prior to construction; and, that new development will not visually degrade the area. This is of particular concern to the Occidental Land, Inc. property, adjacent to I-5 a major coastal access route. Rancho La Costa property, which is in the viewshed of Batiquitos Lagoon is adequately protected by the erosion control standards discussed above. These standards will require development to be sited away from the visible steep slopes.

Additional conditions on sign control will minimize visual obstruction of coastal views associated with unnecessary large signs.

# (7) Public Access

Public access pursuant to Sections 30210 through 30214 was not appropriate for two reasons. First, none of the properties are located between the shoreline and the first public road and thus provided no opportunity for direct physical access to the shoreline. Second, the properties covered by this LCP are not contiguous and provide no access to shoreline, and thus access could not have been provided internally within the LCP boundaries or under the express requirements of Section 30212. Therefore, the Commission finds that the requirement of Public Resources Code Section 30500(a) that each land use plan contain a "specific public access component" is not relevant to this LCP.

(8) Alternatives to the Proposed Project

The Commission's regulations and the California Environmental Quality Act Section 21000 et seq. require an analysis of feasible less environmentally damaging alternatives to projects (Section 21002). The three basic alternatives under consideration are (1) the Toups recommendation; (2) the Regional Staff recommendation; and (3) the State staff recommendation. The Commission concludes that its specific findings on agriculture and environmentally sensitive habitat areas contained herein meet the CEQA requirements for analyzing feasible alternative that may be less environmentally damaging. The Commission has required additional drainage measures to mitigate the adverse effects of residential development on Batiquitos Lagoon and has found that such measures are feasible by using development agreements or other measures to distribute the expenses of such measures equitably among property owners.

(9) Effect of Commission Action

The Commission finds that Parts I - IV and VI of the staff recommendation adopted September 18, 1980, the revised policies and findings herein, and the implementing ordinances included as Attachments 1 through 5 and incorporated herein by this reference are the certified LCP and constitute for all purposes of the Coastal Act the certified LCP for the properties included in the Mello Bill. Pursuant to Section 30519 and the Section 00140 of the LCP implementing regulations, the certified LCP is effective on the date of this decision. The actual transfer of coastal development permit issuing authority shall take place upon receipt of a resolution from the Carlsbad City Council indicating that it has adopted the procedural ordinance contained in Attachment 5. Prior to receipt of the resolution indicating that the ordinance is in effect and the City is ready to undertake the permit-issuing responsibilities based on the certified LCP, landowners may apply to the Commission for coastal development permits to be reviewed and issued pursuant to the Land Use Plan policies and the implementing ordinances contained herein.

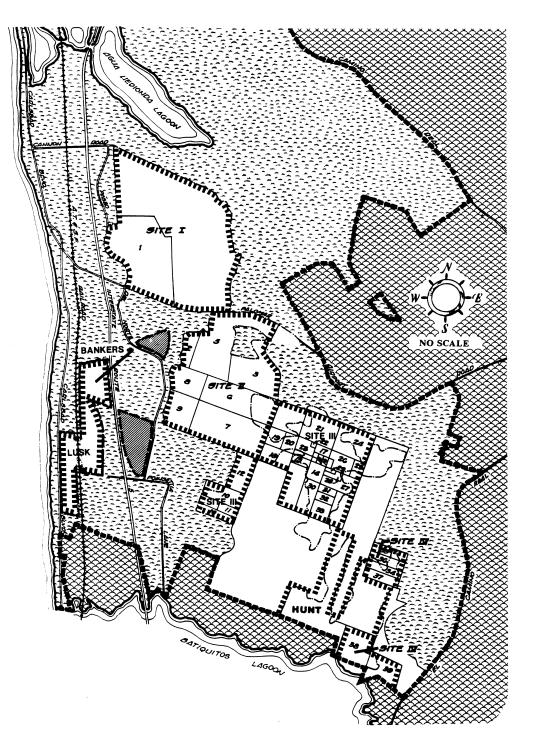


Exhibit 3.3 – Map X - Non-Prime Agricultural Lands

# Exhibit 4.2 – Soil Classification



# II-2. Mello II Segment

# A. Background

### 1. LAND USE POLICY PLAN FORMAT

This document contains all land use policies for development and conservation of coastal land and water areas within the geographic area described in Section 30171 of the Public Resources Code (Coastal Act). This plan has been prepared by the staff of the California Coastal Commission, with assistance and professional services provided by the firm of PRC Toups Corporation, as required by the provisions of AB1971 (Mello), adopted by the State Legislature in 1980. Mello II was adopted on July 1, 1982. This plan also reflects the City sponsored amendment that affected agricultural preservation and the treatment of steep slopes. The City's amendment was approved by the Commission on October 24, 1985.

# **B.** Land Use Policies

### 1. LAND USE PLAN

The Land Use Policy Plan, which is the "land use plan" of the Local Coastal Program (LCP) for this area of Carlsbad, is divided into the following policy areas:

Allowable Land Uses Agriculture Environmentally Sensitive Habitat Areas Geologic, Floodplain, and Shoreline Hazard Areas Public Works and Public Services Capacities Recreation and Visitor-Serving Uses Shoreline Access Scenic and Visual Resources Exhibits

**NOTE:** The following is an unofficial listing of Mello II LCP Segment Policies. This listing can provide a quick reference to applicable LCP policies.

#### LOCAL COASTAL PROGRAM: MELLO II SEGMENT LAND USE PLAN

LOCAL COASTAL PROGRAM BOUNDARY	EXHIBIT 1
LAND USE: MELLO II SEGMENT (AB 1971)	EXHIBIT 2.2

Policy 1-1 – Allowable Land Uses (Mello II)

Policy 1-2 – Maximum Density of Development

#### 2. AGRICULTURE

#### Policy 2-1 – Agriculture: Conservation of Coastal Agricultural Lands

(a) Basic Agricultural Policies

- (1) Coastal Agriculture
- (2) Conversion of Coastal Agriculture
- (3) Conversion Options
  Option 1 Mitigation
  Option 2 Determination of Agricultural Feasibility
  Option 3 Agricultural Conversion Mitigation Fee
- (4) Underlying Urban Designations of Coastal Agriculture
- (5) Conversions of Coastal Agriculture Inconsistent with Underlying Urban Designation
- (b) Designated Coastal Agricultural Lands
- (c) Permitted Uses on Designated Coastal Agricultural Lands
  - (1) On Class I-IV Agricultural Lands
  - (2) On Class V-VIII Agricultural Lands

Policy 2-2 - "Mixed-Use" Development

- (a) Basic Permitted Uses on Existing Legal Parcels
- (b) Conditional Uses and Land Divisions
  - (1) On Class I-IV Agricultural Lands
  - (2) On Class V-VIII Agricultural Lands
- (c) Uses Conditionally Permissible Pursuant to Development of all Legal Parcels as a Single Unit Subject to a Master Plan

Policy 2-3 - Lands Historically In Agriculture Yet Not Designated Coastal Agriculture

- (a) State owned parcel northerly of the intersection of Palomar Airport Road and Carlsbad Boulevard
- (b) Burroughs & Ecke Parcels
- (c) Ukegawa parcel
- <u>Policy 2-4</u> Small Scattered Ineffective Agricultural Lands
- <u>Policy 2-5</u> City Support of Farm Cooperative/Flower Auction
- Policy 2-6 City Support of Efficient Agricultural Water Usage
- Policy 2-7 City Support of Low Cost Agricultural Water
- Policy 2-8 City Support of Agricultural Drainage Projects
- Policy 2-9 Agricultural Labor Force
- Policy 2-10 City Support of County Farm Advisor and Agricultural Commission

### 3. ENVIRONMENTALLY SENSITIVE HABITAT AREAS

Policy 3-1 – Slopes and Preservation of Vegetation

Policy 3-2 – Buena Vista Lagoon

Policy 3-3 - Batiquitos Lagoon

<u>Policy 3-4</u> – Grading and Landscaping Requirements

Policy 3-5 – Kelly Ranch/Macario Canyon Area

- (a) Maximum Density of Development
- (b) Coastal Commission Permit 6-84-617 Agriculture
- (c) Preservation of Steep Slopes, Sensitive Vegetation and Erosion Control
  - (1) Areas and Slopes Possessing Endangered Species and/or Coastal Sage Scrub and Chaparral Plant Communities
  - (2) Drainage and Runoff Rates
  - (3) Installation Timing of Drainage and Runoff Control Measures
- (d) Park Purposes (Macario Canyon)
- (e) Brush Management
- (f) Siting/Parking
- (g) Roads in Open Space
- (h) Other Uses in Open Space
- (i) Water Quality
- (j) Vista Points
- (k) Public Trails
- (1) Public Streets/Gated Communities

<u>Policy 3-6</u> – Environmentally Sensitive Habitat Areas

Policy 3-7 – Wetlands and Riparian Resources

Policy 3-8 – Buffer Zones

### 4. GEOLOGIC, FLOODPLAIN, AND SHORELINE HAZARD AREAS

Policy 4-1 – Coastal Erosion

- (a) Development Along Shoreline
- (b) Beach Sand Erosion
- (c) Shoreline Structures
- (d) Undevelopable Shoreline Features

Policy 4-2 – Landslides and Slope Instability

Policy 4-3 – Accelerated Soil Erosion

- (a) Areas west of I-5 and the existing Paseo Del Norte, and along El Camino Real upstream of existing storm drains
- (b) All other areas
  - (1) Slopes possessing endangered species and/or Coastal Sage Scrub and Chaparral plant communities
  - (2) All Other Steep Slope Areas
  - (3) Required Runoff Control Plan
  - (4) Required Drainage or Erosion Control Facility Maintenance Arrangements
  - (5) Installation and Timing of Permanent Runoff and Erosion Control Devices
  - (6) Required Open Space Easements on Undeveloped Slopes

Policy 4-4 – Removal of Natural Vegetation

- Policy 4-5 Soil Erosion Control Practices
- Policy 4-6 "Sediment Control" Practices
- Policy 4-7 Flood Hazards
- (a) Storm Drainage Facilities in Developed Areas
- (b) City's Grading Ordinance
- (c) Storm Drainage Facilities in Undeveloped Areas
- (d) Financing New Drainage Facilities
- (e) 100-Year Floodplain
- (f) City of Carlsbad Drainage Master Plan
- Policy 4-8 Seismic Hazards

### 5. PUBLIC WORKS AND PUBLIC SERVICES CAPACITIES

- Policy 5-1 Regional Sewage Transportation System
- Policy 5-2 Future Sewage Treatment
- Policy 5-3 Untreated Reclaimed Water
- Policy 5-4 Ten Percent Reserve Sewage Capacity for Coastal Dependent Recreation for Visitor-Serving Uses
- Policy 5-5 Poinsettia Lane

### 6. RECREATION AND VISITOR-SERVING USES

Policy 6-1 – Additional City Parks

Policy 6-2 – Regional Park

- Policy 6-3 Encina Fishing Area
- Policy 6-4 Need For Additional Overnight Camping
- Policy 6-5 Need For 200 Additional Hotel-Motel Rooms, and Visitor Serving Uses
- Policy 6-6 Additional Visitor-Serving Facilities at Elm Avenue and Carlsbad Boulevard
- Policy 6-7 Small Boat Launching Facility at South Carlsbad State Beach
- Policy 6-8 Definition of Visitor-Serving Commercial Uses, and East End of Buena Vista Lagoon
- Policy 6-9 Properties Fronting Carlsbad Boulevard Adjacent to and Including South Carlsbad State Beach

Policy 6-10 - Lower Cost Visitor-Serving Recreational Uses

- 7. SHORELINE ACCESS
  - Policy 7-1 Cypress Avenue and Ocean Street Area
  - Policy 7-2 Shoreline Access Signage
  - Policy 7-3 Access Along Shorelines
  - Policy 7-4 Carlsbad Boulevard and Palomar Airport Road Area
  - Policy 7-5 Access on South Carlsbad State Beach
  - Policy 7-6 Buena Vista Lagoon
  - Policy 7-7 Encina Power Plant Shore Area
  - Policy 7-8 North End of Ocean Street
  - Policy 7-9 South Carlsbad State Beach Parking
  - Policy 7-10 Parking
  - Policy 7-11 State Beach Lands
  - Policy 7-12 Seaward of Ocean Street
  - Policy 7-13 Visual Access

Policy 7-14 – Vertical Shoreline Accessway Width

Policy 7-15 – South Carlsbad State Beach: Conversion to a Day Use Beach, and Vertical Access on MacMahon Property

### 8. SCENIC AND VISUAL RESOURCES, HISTORIC RESOURCES

- Policy 8-1 Site Development Review
- Policy 8-2 Potentially Historic Structures
- Policy 8-3 Infill Development Design Review
- <u>Policy 8-4</u> Archaeological and Paleontological Resources

Policy 8-5 – Signage

### 9. EXHIBITS

- 1. Boundary Local Coastal Program
- 1.1 Boundary: Mello I Segment (AB 462)
- 1.2 Boundary: Mello II Segment (AB 1971)
- 2.2 Land Use: Mello II Segment (AB 1971)
- 3.3 Coastal Agriculture Overlay Zone
- 4.2 Generalized Agricultural Soils: Class I-IV, V-VIII
- 4.5 First Row of Lots Bordering Buena Vista Lagoon/May Co. Properties
- 4.9 Recreation & Visitor-Serving Uses
  - (a) Encina Fishing Area Policy 6-3
  - (b) 40 Acres of Visitor-Serving Use Policies 6-5 and 6-6
  - (c) Fronting Carlsbad Boulevard adjacent to and including South Carlsbad State Beach Policy 6-9
- 4.10 Shoreline Access

# POLICY 1-1 ALLOWABLE LAND USES (MELLO II)

Allowable uses are those that are consistent with both the General Plan and the Local Coastal Program.

# POLICY 1-2 MAXIMUM DENSITY OF DEVELOPMENT

Residential densities shall be permitted and based on the underlying LCP land use designation. The residential land use designations shall represent the maximum density permitted subject to application of requested density bonuses pursuant to Chapter 21.86 of the Carlsbad Municipal Code and the applicable resource protection provisions of the certified LCP.

#### 2. AGRICULTURE

### POLICY 2-1 CONSERVATION OF AGRICULTURAL LANDS

- (a) Basic Agricultural Policies
  - (1) Coastal Agriculture:

Consistent with the provisions of Sections 30241 and 30242 of the Coastal Act, it is the policy of the City to contribute to the preservation of the maximum amount of prime agricultural land throughout the coastal zone by providing for the balanced, orderly conversion of designated non-prime coastal agricultural lands. Non-prime agricultural lands identified on Map X, including the 301.38 acre Carltas Property, are designated Coastal Agriculture and shall be permitted to convert to urban uses subject to the agricultural mitigation or feasibility provisions set forth in the LCP. Any acreage under the control of a public entity for a public recreation or open space use shall be exempt from Policy 2-1 and be permitted to convert from an agricultural use without satisfying one of the three conversion options.

(2) Conversion of Coastal Agriculture:

Conversion of designated coastal agricultural lands shall be permitted provided that: a) conversion would preserve prime agricultural lands within the statewide coastal zone consistent with Sections 30241 and 30242 or concentrate new development consistent with Section 30250 of the Coastal Act; or b) continued or renewed agricultural use is not feasible.

(3) Conversion Options:

Conversion of non-prime coastal agricultural lands shall be permitted pursuant to either Option 1 - Mitigation, Option 2 - (Feasibility Analysis) or Option 3 - Conversion Fee as set forth below in this policy. Consistent with Section 30242 of the Act, no feasibility analysis shall be required if a landowner selects Option 1 or Option 3.

#### Option 1 – <u>Mitigation (Prime Land Exchange)</u>

Non-prime coastal agricultural lands shall be converted to urban use consistent with the Carlsbad General Plan if, prior to approval of a subdivision map, a mitigation program is in effect that permanently preserves one acre of prime agricultural land within the statewide Coastal Zone for each acre of net impacted agricultural land in the LCP that is converted. For purposes of calculating required mitigation acreage, net impacted agricultural lands are the parcels and acreages designated on Map X and the 301.38 acre Carltas Property and areas containing sensitive coastal resources that would preclude development.

The standards and procedures for such a mitigation program shall be set forth in LCP implementing ordinances. Recipients of prime agricultural land interests pursuant to this policy shall be limited to:

- a) local or state agencies; or,
- b) tax exempt organizations whose principal charitable purposes are consistent with the agricultural mitigation program and qualify under Section 501(c)(3) of the U.S. Internal Revenue Code. Further, mitigation priority shall be given to preserving prime agricultural lands in the coastal zones of counties selected by the State Coastal Conservancy for pilot programs funding, and other counties with similarly qualified programs.

### Option 2 – Determination of Agricultural Feasibility

If the feasibility of continued agriculture is questionable, either the City or involved landowners may complete an agricultural feasibility study for: a) all coastal agricultural lands in the LCP; b) 3 or 4 subareas (See Exhibit 3.3) which constitute logical subunits; or c) contiguous landholdings in a single ownership of at least 100 acres. If Option 2 is selected, that portion of the study area determined to be feasible for continued agriculture, if any, may be converted upon request of the landowner to urban use subject to compliance with the provisions of Option 1 above. That portion of the study area determined not to be feasible for continued agriculture could be converted only after: a) the City approves the feasibility study; b) an LCP amendment is prepared and submitted to the Coastal Commission that provides for the conversion; and c) the Coastal Commission certifies the LCP amendment as to its conformance with the Coastal Act.

### Option 3 – Agricultural Conversion Mitigation Fee

In lieu of the procedures established by subsection B or subsection C of this section, property may be converted to urban uses upon payment of an agricultural conversion mitigation fee.

This fee is separate and distinct from the mitigation fee established by Section 301717.5 of the Public Resources Code, which applies to certain properties outside the Mello I and Mello II segments of the City's local coastal program, is collected and administered by the State Coastal Conservancy and has different expenditure priorities.

The amount of the fee shall be determined by the City Council at the time it considers a Coastal Development permit for urban development of the property. The fee shall not be less than five thousand dollars nor more than ten thousand dollars per net converted acre of agricultural land and shall reflect the approximate cost of preserving prime agricultural land pursuant to subsection B of this section. The fees shall be paid prior to the issuance of building permits for the project. All mitigation fees collected under this section shall be deposited in the City of Carlsbad LCP Agricultural Mitigation Fees Fund and shall be expended by the City of Carlsbad subject to the recommendations of an advisory committee to be established by City Council action. The advisory committee shall have city and Coastal Conservancy staff and community representation. The intent is not to establish priorities for Program use, but rather to promote equitable distribution amongst the allowable uses outlined below. The advisory committee may also develop policies or procedures for the review of requests and the allocation of funds. The allowable uses for the Agricultural Mitigation Fees are:

- a) Restoration of the coastal and lagoon environment including but not limited to acquisition, management and/or restoration involving wildlife habitat or open space preservation
- b) Purchase and improvement of agricultural lands for continued agricultural production, or for the provision of research activities or ancillary uses necessary for the continued production of agriculture and/or aquaculture in the City's Coastal Zone, including but not limited to farm worker housing
- c) Restoration of beaches for public use including but not limited to: local and regional sand replenishment programs, vertical and lateral beach access improvements, trails, and other beach-related improvements that enhance accessibility, and/or public use of beaches
- d) Improvements to existing or proposed lagoon nature centers

For purposes of implementation, neither Option 1 nor Option 2 nor Option 3 shall have priority over the other.

(4) Underlying Urban Designations of Coastal:

To maximize and expedite the preservation of prime agricultural lands throughout the state coastal zone, all parcels designated coastal agriculture in the LCP including the 301.38 acre Carltas Property shall have an underlying urban land use designation as identified on Map Y, and the Carlsbad Ranch Specific Plan. Conversions of coastal agriculture land permitted by the City in conformance with either Option 1 or Option 2 or Option 3 as set forth in Policy 2 shall be consistent with the land use designations on Map Y and the Carlsbad Ranch Specific Plan.

(5) Conversions of Coastal Agriculture Inconsistent with Underlying Urban Designations:

Conversions of parcels designated coastal agriculture that are requested for uses other than the underlying land use designation on Map Y and the Carlsbad Ranch Specific Plan shall be subject to an LCP amendment to allow the City and Coastal Commission to determine the consistency of proposed urban uses with other applicable provisions of the LCP and the Coastal Act.

(b) Designated Coastal Agricultural Lands

"Designated Coastal Agricultural Lands" are those agricultural lands identified on Map X (See Exhibit 3.3) attached to the Land Use Plan certified on October 24, 1985. The following are the lands identified on Map X (See Exhibit 3.3):

Approximate Acres	
Site II	377
Site III	275
Site IV	109
Lusk	93
Bankers	27
Hunt (Mello I LCP Segment)	200
Carltas	301.38
TOTAL:	1,382.38

# Approximate Acres

(c) Permitted Uses on Designated Coastal Agricultural Lands

The land uses described below shall apply to any designated coastal agricultural land which has <u>not</u> been approved for development.

- (1) On any Class I through Class IV Agricultural Lands: (See Exhibit 4.2) the following uses only are permitted:
  - a) Cattle, sheep, goats and swine production, provided that the number of anyone or combination of said animals shall not exceed one animal per half acre of lot area. Structures for containing animals shall not be located within fifty feet of any habitable structure on the same parcel, nor within three hundred feet of an adjoining parcel zoned for residential uses.
  - b) Crop production.
  - c) Floriculture.
  - d) Horses, private use.
  - e) Nursery crop production.
  - f) Poultry, rabbits, chinchillas, hamsters and other small animals, provided not more than twenty-five of any one or combination thereof shall be kept within fifty feet of any habitable structure, nor within three hundred feet of an adjoining parcel zoned for residential uses.
  - g) Roadside stands for display and sale of products produced on the same premises, with a floor area not exceeding two hundred square feet, and located not nearer than twenty feet to any street or highway.
  - h) Tree farms.
  - i) Truck farms.
  - j) Wildlife refuges and game preserves.
  - k) Other uses or enterprises similar to the above customarily carried on in the field of general agriculture including accessory uses such as silos, tank houses, shops, barns, offices, coops, stables, corrals, and similar uses required for the conduct of the uses above.
  - 1) One single family dwelling per existing legal building parcel.

- (2) On any Class V through VIII Agricultural Lands (See Exhibit 4.2) the following uses only are permitted:
  - a) All of the permitted uses listed above.
  - b) Hay and feed stores.
  - c) Nurseries, retail and wholesale.
  - d) Packing sheds, processing plants and commercial outlets for farm crops, provided that such activities are not located within 100 feet of any lot line.
  - e) Greenhouses, provided all requirements for yard setbacks and height as specified in Chapter 21.07 of the Code are met.

### POLICY 2-2 <u>LCPA 90-08 CARLSBAD RANCH SPECIFIC PLAN "MIXED-USE"</u> <u>DEVELOPMENT</u>

This policy provides conditional development standards for the area of approximately 423 acres north of Palomar Airport Road, east of Paseo del Norte, and east of Car Country Drive (See Exhibit 4.3). All such lands owned either by Carltas or Ecke or their successors in interest shall be permitted, pursuant to approval of a Specific Plan to convert certain agricultural lands to residential and/or non-residential (including tourist-serving commercial) development as a means of providing supplementary uses which will assist in the retention of agricultural and public recreation uses on the remaining portions of these parcels. It should be noted that residential uses are possible only where they do not conflict with the Airport Influence Area and where they are compatible with adjacent uses.

- (a) <u>Basic Permitted Uses on Existing Legal Parcels</u> Where each existing legal parcel as of July 14, 1987, (See Exhibit 4.3) is developed individually, permitted uses shall be those described above in Policy 2-1 C <u>Permitted Uses on Designated Coastal Agricultural Lands</u>.
- (b) <u>Uses Conditionally Permissible Pursuant to the Development of the Entire Area Subject to a</u> <u>Specific Plan</u>.
  - (1) Consistent with the Carlsbad General Plan residential, commercial (including tourist serving commercial), and other non-residential uses may be developed on up to 92.6 acres of the approximately 423 acre site subject to a Specific Plan for the entire site. Development of land within the Agricultural Preserve will be subject to the provisions of the Williamson Act and specifically the Land Conservation Contract in effect at the time of development. Additional acreage beyond the 92.6 acres shall be permitted to be developed subject to approval of a Local Coastal Program Amendment, Specific Plan Amendment and compliance with Policy 2-1 of the Mello II Land Use Plan.
  - (2) Development shall be clustered along Palomar Airport Road, Paseo del Norte, and Cannon Road and clustered on the first major ridge area as designated on Exhibit 4.3A.
  - (3) Any amendment to the location of the developable area shall be required to prove that the new area for development is not more suitable for agriculture than the previously developable area. The intent of this requirement is to cluster development on lands least suitable for agriculture.

- (4) All remaining lands as shown on Exhibit 4.3 shall as a condition of the Specific Plan be preserved in agriculture and/or public recreation for as long as feasible. Feasibility shall be determined for the entire area covered by this restriction. Further, feasibility shall be subject to the requirements of the Mello II Coastal Agricultural Overlay Zone Section 21.82.060(c).
- (5) Pursuant to Section 51257 of the Government Code, the boundaries of the lands designated for agriculture may be amended.

Item No. 6 on page 8 of Exhibit "C" which deals with the amendment to the Local Coastal Plan was received by CCC action to read as follows:

- (6) As an interim step (prior to a complete Specific Plan) up to a 35 acre portion of the 137 acres of developable land located adjacent and easterly to Phase I of Carlsbad Car Country may be developed as a Phase II expansion of Carlsbad Car Country pursuant to a Specific Plan.
- (7) The 92.6 acres of developable land includes the remaining developable portion of the original 482 acre site (See Exhibit 4.3A) that has not been developed.
- (8) The Specific Plan shall provide a mix, location and intensity of land uses that are compatible with and will not adversely impact the long term viability of agricultural and/or public recreation uses.
- (9) All development shall include special treatment buffers either through design or through physical barriers that stabilize the urban-agricultural boundaries and limit to a level of insignificance agricultural impacts on the urban uses.
- (10) All tenants of developable portions of the site shall be notified as to the requirements of the Specific Plans and agricultural uses on the designated land.
- (11) In implementing the Specific Plan all land owners and tenants within the 423 acre site shall waive any right to file nuisance claims against normal agricultural operations.
- (12) All development shall be located so as to not interfere with normal agricultural operations including but not limited to cultivation, irrigation, and spraying.
- (13) As a condition of approval of either the Specific Plan or the Specific Plan for the Phase II expansion of Carlsbad Car Country, whichever occurs first, the property owners (Carltas and/or Ecke or their successors in interest) shall record a deed restriction endorsed by the Coastal Commission or it successor in interest and the City of Carlsbad that the agricultural lands identified on Exhibit 4.3 are designated for agricultural uses and any modification of use shall require an LCP amendment. As a condition to any amendment to the developable area, the property owner shall execute an amendment to the deed restriction reflecting the modification to restricted and unrestricted lands.

- (14) It is recognized that roads can function as buffers between dissimilar land uses as well as providing access to uses. Therefore, roads may be located entirely or partially or not at all within areas designated for agricultural use. The decision to include or exclude (either partially or entirely) roads shall be a condition of the coastal development permit that includes the construction of the road.
- (15) In order to tie the eastern and western agricultural areas together the proposed north/south road shall incorporate a grade separation at its northerly portion. The grade separation shall be of sufficient dimensions to allow farm vehicles and equipment to move freely between the east and west and shall remain in place so long as agriculture is continued east and west of the north-south road.
- (16) Concurrent with the construction of the proposed north/south road the developer shall grade area Y as shown on Exhibit "A," subject to the satisfaction of the Planning Director so as to create an area level enough to allow the same type of agriculture that occurs westerly of the west ridge to continue around the ridge on the south facing slopes of said ridge. In order to ensure agricultural viability the developer shall amend the soils after grading the area to be equivalent to the existing Class III Marina soils in capability.
- (17) All structures to be located in the future developable area shall be set back a minimum of 25 feet from the adjacent area designated for agriculture.
- (18) A solid wall or fence shall be installed around the entire perimeter of the developable area. The wall (fence) shall be a minimum 6 feet in height and shall be incorporated into the grading where feasible. The intent of this measure is to provide a physical barrier between agricultural and urban uses. The wall or fence shall function to both restrict uncontrolled access into agricultural areas and to reduce drift of dust and spray materials into urban areas. The perimeter wall or fence shall be constructed concurrent with development of the property, except that, if the road is built in one phase, which would open the access through the agricultural lands, an appropriate barrier shall be incorporated along the roadway. Alternative forms of barriers may be considered provided they satisfy the intent of this measure.
- (19) Windbreaks (landscaped) shall be installed on the developable portions to aid in reducing the effects of farm spraying and dust generation.
- (20) Landscape plant material in the developable area shall be selected for resistance to pests, particularly aphids, thrips, white fly and spider mites. Landscape plantings shall be inspected routinely for presence of pests and treated as required to control them. All pests shall be eliminated by means that do not adversely impact agricultural crops.
- (21) Landscaping with herbaceous plantings shall be discouraged, since they are likely to be hosts of the pests likely to invade the farm crops.
- (22) Drainage water from buildings, streets, parking areas and landscape in the development shall be disposed of through storm drains or otherwise in a manner that will avoid any runoff onto farming areas whether planted or fallow.

- (23) If development of the proposed developable portion impacts water rates on the agricultural land then the developer shall subsidize the water rates to the extent that they equal farm water rates.
- (24) The developer shall notify in a manner satisfactory to the City Attorney all tenants/users of this proposed developable portion that the area is subject to dust, pesticides, and odors associated with adjacent farm operations and that the tenants/users occupy the area at their own risk.
- (25) The cost of the above mitigation measures shall be borne by the developer and shall not be passed on to the agricultural operators (existing or future). For all agricultural land that Carltas or its successor in interest chooses not to farm on a yearly basis, a reasonable effort shall be made to offer the agricultural land for lease or rent at a value equal to or less than the average prevailing market rents for similarly situated coastal agricultural land found within a 30 mile radius of the Carltas property.
- (26) As part of a farm operator's lease, there shall be a requirement to keep dirt roads watered regularly to minimize dust impacts on crops as well as on adjacent non-agricultural uses.
- (27) The approximately 72.07 acres contained in areas 3 and 5 as shown on Exhibit 4.3 shall be used for agriculture or open space subject to the provisions of Carlsbad Municipal Code Chapter 21.209 Cannon Road Agricultural/Open Space (CR-A/OS) Zone.

### POLICY 2-3 LANDS HISTORICALLY IN AGRICULTURE YET NOT DESIGNATED COASTAL AGRICULTURE

The following properties which have been in agricultural production in the past shall be permitted to convert to urban uses. Because of unique circumstances associated with these parcels, conversion to urban uses would not create any significant adverse impact on the area's agricultural economy, directly or indirectly, and such conversion would therefore not require the mitigation.

(a) <u>State Owned Parcel Northerly of the Intersection of Palomar Airport Road and Carlsbad</u> <u>Boulevard</u>

The 20-acre parcel owned by the State of California, APN 210-09-7, located west of the AT&SF Railroad tracks at the Palomar Airport Road/Carlsbad Boulevard interchange, may be converted to Public Recreation use. This property is surrounded by major streets and the railroad, with residential development conflicts arising on the northern and western boundaries. The site will be needed for beach parking facilities as the demand for beach access increases in the future. The property should remain in agricultural production until such time as parking facilities can be constructed by the State of California. Approximately 1,500 parking spaces could be provided on the site, giving excellent public access to the entire stretch of underdeveloped South Carlsbad State Beach. (See also Policy 7-9)

(b) <u>Burroughs and Ecke Parcels</u>

The 50-acre parcel owned (APN 210-09-0) by Burroughs Corporation and the 6-acre parcel (APN 210-09-0) owned by Ecke located south of Cannon Road between I-5 and the AT&SF Railroad tracks may be converted to commercial uses. These properties are in effect isolated vacant properties within a developed commercial area. The San Diego Gas and Electric Co.

power plant is located to the north, a major retail commercial development ("Car Country") is immediately across the freeway to the east, industrial development is on the southern boundary, and residential development is to the west separated by the AT&SF Railroad tracks and the State-owned property described in Policy 2-3 a. above.

(c) <u>Ukegawa Parcel</u>

The 13.89 acre parcel (APN 212-040-25) owned by Ukegawa, located on the south side of Palomar Airport Road, may be converted to industrial uses that should be supportive of the agricultural economy. The site has not been in use for field crop production for many years, and has been the subject of numerous authorized and unauthorized fills in recent years. Because of the substantial importation of fill dirt, the site cannot be designated as possessing agricultural soils. Because of the access available to Palomar Airport Road on the parcel, and its location between agricultural lands and developed industrial uses to the east, the site shall be designated for Planned Industrial use, and should be developed for agricultural processing purposes. Conversion of these parcels to urban uses will complete the development of established developed areas, thereby contributing to the creation of stable urban/rural boundaries. Such conversion should reduce market pressures for the conversion to urban uses of other agricultural lands suitable for continued agricultural production.

# POLICY 2-4 SMALL SCATTERED INEFFECTIVE AGRICULTURAL LANDS

Approximately 100 acres of agricultural use are located in scattered parcels along El Camino Real both north and south of Aqua Hedionda Lagoon. The small individual size of these parcels, together with the fact that they are not contiguous, precludes their effective use as agricultural land in the future. These lands are therefore designated for residential development, at a maximum density of one dwelling unit per acre as rural residential estate Section 21.09 or as residential agriculture zone, Section 21.08 of Carlsbad Zoning Ordinance. No further land divisions shall be allowed in the area under current agricultural production except in compliance with these policies.

# POLICY 2-5 <u>CITY SUPPORT OF FARM COOPERATIVE/FLOWER AUCTION</u>

The City supports the efforts of the floriculture industry and/or the University of California Extension Service to establish a farm cooperative and/or flower auction in the North San Diego County area.

# POLICY 2-6 CITY SUPPORT OF EFFICIENT AGRICULTURAL WATER USAGE

The City will take measures to reduce the reliance of agricultural users on imported water. The City will seek reductions in per capita water consumption and will support efforts at reclaiming sewage effluent for re-use in agricultural production, and will seek to capture runoff waters in appropriate areas for use in agricultural production.

# POLICY 2-7 CITY SUPPORT OF LOW COST AGRICULTURAL WATER

The City supports the policy of the Metropolitan Water District and its member agencies to provide water to agricultural users at a lower rate than to domestic users, and recommends that the Metropolitan Water District offer its agricultural water rate only to lands designated for agricultural use in the Land Use Element of the General Plan of the City. The City also encourages the San Diego County Water Authority and the local retail water agencies to consider additional reductions in the agricultural water rate.

### POLICY 2-8 CITY SUPPORT OF AGRICULTURAL DRAINAGE PROJECTS

The City will support proposals for public expenditures for minor drainage improvements and other similar projects which are designed to make land more suitable for agricultural use, within areas designated in the Land Use Element of the General Plan for continued agricultural use.

#### POLICY 2-9 AGRICULTURAL LABOR FORCE

The City intends to keep the Federal Government well-informed regarding local agriculture's reliance on a foreign labor force, and will ensure that Federal officials are cognizant of local needs so that any contemplated changes in Federal immigration laws or policies will not be made without consideration of those needs.

### POLICY 2-10 <u>CITY SUPPORT OF COUNTY FARM ADVISOR AND AGRICULTURAL</u> <u>COMMISSION</u>

The City will continue to support the County Farm Advisor and the Agriculture Commissioners in their respective educational and regulatory roles intended to provide advice to agriculturists and home gardeners, to direct the 4-H program, and to ensure that pesticides are properly used.

### 3. ENVIRONMENTALLY SENSITIVE HABITAT AREAS

### POLICY 3-1 CARLSBAD HABITAT MANAGEMENT PLAN

Certain areas of Carlsbad coastal zone have very high habitat value. These areas are not suitable for farming. These areas exhibit a large number and diversity of both plant and animal species, several of which are threatened because of extensive conversion of mixed Chaparral and Coastal Sage Scrub habitats to urban or agricultural uses. Also, well-established and well-maintained vegetation is a major deterrent to soil erosion and attendant difficulties.

The Carlsbad Habitat Management Plan (HMP) is a comprehensive, citywide program to identify how the city, in cooperation with federal and state agencies, can preserve the diversity of habitat and protect sensitive biological resources within the city and the Coastal zone.

The HMP has been prepared as part of the San Diego County Multiple Habitat Conservation Program (MHCP). The MHCP will establish a coordinated habitat preserve system to protect listed species and rare native vegetation while accommodating regional development needs. The HMP provides a comprehensive plan for creation and management of proposed preserve areas in the coastal zone, along with appropriate criteria for development requirements and delineation of development/preservation boundaries. The creation of an effective habitat preserve requires a careful balancing of acquisition, preservation and mitigation requirements, as well as enforceable monitoring, remediation, and an adequately funded maintenance program for the preserve area.

Section 30240(a) of the Coastal Act establishes a specific mandate for resource preservation. It states, in part, "(e)nvironmentally sensitive habitat areas shall be protected against any significant disruption of habitat values..." Environmentally sensitive habitat area (ESHA) is defined in Section 30107.5 of the Coastal Act as "any area in which plant or animal life or their habitats are either rare or especially valuable because of their special nature or role in an ecosystem and which could be easily disturbed or degraded by human activities and developments."

The regional nature of the habitat preservation effort sets the MHCP and HMP apart from other plans affecting ESHA, where the noncomprehensive nature of the plans and lack of regional resource protection standards require more stringent limitations to coastal ESHA impacts for individual sites. The clustering and concentration of development away from sensitive areas that will result from the proposed standards contained in the HMP and identified in the policies below will provide a larger, more contiguous preserve area than if development on the same properties were to be approved on a lot-by-lot basis.

### 3-1.1 Habitat Management Plan

The document titled "Habitat Management Plan for Natural Communities in the City of Carlsbad, December 1999 with Two Addenda" (hereafter referred to as HMP) is incorporated herein by reference. The Second Addendum dated December 2002 contains additional conservation standards and habitat protection policies that apply within the Coastal Zone. The HMP has been developed so as to implement and be consistent with all other provisions of this LCP, as amended. Any changes to the HMP that affect development within the coastal zone (including, but not limited to, changes to mitigation requirements) shall be certified by the Coastal Commission as LCP amendments prior to becoming effective.

### 3-1.2 Environmentally Sensitive Habitat Areas (ESHA)

Pursuant to Section 30240 of the California Coastal Act, environmentally sensitive habitat areas, as defined in Section 30107.5 of the Coastal Act, shall be protected against any significant disruption of habitat values, and only uses dependent on those resources shall be allowed within those areas.

#### 3-1.3 Coastal Sage Scrub

Coastal Sage Scrub is a resource of particular importance to the ecosystems of the Coastal Zone, due in part to the presence of the Coastal California gnatcatcher (Federal Threatened) and other species. Properties containing Coastal Sage Scrub shall conserve a minimum 67% of the Coastal Sage Scrub and 75% of the gnatcatchers onsite, Conservation of gnatcatchers shall be determined in consultation with the wildlife agencies.

#### 3-1.4 Oak Woodland

Oak woodland is a closed to relatively open stand of trees within which a dominant tree species is a species of Oak. In coastal southern California, that species is generally Coast Live oak (Quercus agrifolia), which is commonly found on slopes and riparian situations. Shrubs vary from occasional to common, and the herb layer is often continuous and dominated by a variety of annual grasses.

#### 3-1.5 Streams

A stream is a topographical feature with a clear bed and bank that periodically conveys water.

#### 3-1.6 Ephemeral Drainages and Ephemeral Streams

Ephemeral drainages and ephemeral streams are topographic features that convey water, but only during and shortly after rainfall events in a typical year.

### 3-1.7 Wetlands

Pursuant to California Public Resources Code Section 30121 and Title 14, California Code of Regulations Section 13577(b), 'wetland' means lands within the coastal zone, which may be covered periodically or permanently with shallow water and include saltwater marshes, freshwater marshes, open or closed brackish water marshes, swamps, mudflats, and fens. Wetland shall include land where the water table is at, near, or above the land surface long enough to promote the formation of hydric soils or to support the growth of hydrophytes, and shall also include those types of wetlands where vegetation is lacking and soil is poorly developed or absent as a result of frequent and drastic fluctuations of surface water levels, wave action, water flow, turbidity or high concentrations of salts or other substances in the substrate. A preponderance of hydric soils or a preponderance of wetland indicator species shall be considered presumptive evidence of wetland conditions.

Wetlands shall be delineated following the definitions and boundary descriptions in Section 13577 of the California Code of Regulations.

Pursuant to California Public Resources Code Section 30233, no impacts to wetlands shall be allowed except as follows:

- a. The diking, filling, or dredging of open coastal waters, wetlands, estuaries, and lakes shall be permitted in accordance with other applicable provisions of this division, where there is no feasible less environmentally damaging alternative, and where feasible mitigation measures have been provided to minimize adverse environmental effects, and shall be limited to the following:
  - (1) New or expanded port, energy, and coastal-dependent industrial facilities, including commercial fishing facilities.
  - (2) Maintaining existing, or restoring previously dredged, depths in existing navigational channels, turning basins, vessel berthing and mooring areas, and boat launching ramps.
  - (3) In wetland areas only, entrance channels for new or expanded boating facilities; and in a degraded wetland, identified by the Department of Fish and Game pursuant to subdivision (b) of Section 30411, for boating facilities if, in conjunction with such boating facilities, a substantial portion of the degraded wetland is restored and maintained as a biologically productive wetland. The size of the wetland area used for boating facilities, including berthing space, turning basins, necessary navigation channels, and any necessary support service facilities, shall not exceed 25 percent of the degraded wetland.
  - (4) In open coastal waters, other than wetlands, including streams, estuaries, and lakes, new or expanded boating facilities and the placement of structural pilings for public recreational piers that provide public access and recreational opportunities.
  - (5) Incidental public service purposes, including but not limited to, burying cables and pipes or inspection of piers and maintenance of existing intakes and outfall lines.
  - (6) Mineral extraction, including sand for restoring beaches, except in environmentally sensitive areas.

- (7) Restoration purposes.
- (8) Nature study, aquaculture, or similar resource dependent activities.
- b. Dredging and spoils disposal shall be planned and carried out to avoid significant disruption to marine and wildlife habitats and water circulation. Dredge spoils suitable for beach replenishment should be transported for such purposes to appropriate beaches or into suitable long shore current systems.
- c. In addition to the other provisions of this section, diking, filling, or dredging in existing estuaries and wetlands shall maintain or enhance the functional capacity of the wetland or estuary. Any lagoon alterations shall be limited to very minor incidental public facilities, restorative measures, and nature study, if otherwise in accordance with this division.
- d. Erosion control and flood control facilities constructed on watercourses can impede the movement of sediment and nutrients, which would otherwise be carried by storm runoff into coastal waters. To facilitate the continued delivery of these sediments to the littoral zone, whenever feasible, the material removed from these facilities may be placed at appropriate points on the shoreline in accordance with other applicable provision of this division, where feasible mitigation measures have been provided to minimize adverse environmental effects. Aspects that shall be considered before issuing a coastal development permit for such purposes are the method of placement, time of year of placement, and sensitivity of the placement area.
- 3-1.8 Wetland Mitigation Requirements

If impacts to a wetland are allowed consistent with Policy 3-1.7, mitigation shall be provided at a ratio of 3:1 for riparian impacts and 4:1 for saltwater or freshwater wetland or marsh impacts.

3-1.9 No Net Loss of Habitat

There shall be no net loss of Coastal Sage Scrub, Maritime Succulent Scrub, Southern Maritime Chaparral, Southern Mixed Chaparral, Native Grassland, and Oak Woodland within the Coastal Zone of Carlsbad. Mitigation for impacts to any of these habitat types, when permitted, shall include a creation component that achieves the no net loss standard. Substantial restoration of highly degraded areas (where effective functions of the habitat type have been lost) may be substituted for creation subject to the consultation and concurrence of the U.S. Fish and Wildlife Service and the California Department of Fish and Game (wildlife agencies). The Coastal Commission shall be notified and provided an opportunity to comment upon proposed substitutions of substantial restoration for the required creation component. Development shall be consistent with Policy 3-1.2 of this section, unless proposed impacts are specifically identified in the HMP; these impacts shall be located to minimize impacts to Coastal Sage Scrub and maximize protection of the Coastal California gnatcatcher and its habitat.

3-1.10 Upland Habitat Mitigation Requirements

Where impacts to the habitats stated in 3-1.9 are allowed, mitigation shall be provided as follows:

51

a. The no net loss standard shall be satisfied as stated in 3-1.9. Typically this will consist of creation of the habitat type being impacted (or substantial restoration where allowed) at a ratio of

at least 1:1 as provided in the HMP.

- b. Onsite preservation is not eligible for mitigation credit in the coastal zone. Onsite or off-site open space preserve areas may be utilized to satisfy required mitigation for habitat impacts associated with development if the preserve areas are disturbed and suitable for restoration or enhancement, or they are devoid of habitat value and therefore suitable for the 1:1 mitigation component requiring creation or substantial restoration of new habitat. Substantial restoration is restoration that has the effect of qualitatively changing habitat type and may meet the creation requirement if it restores habitat type that was historically present, but has suffered habitat conversion or such extreme degradation that most of the present dominant species are not part of the original vegetation. Substantial restoration that retains its historical character, and restoration of disturbed areas to increase the value of existing habitat which may meet other mitigation requirements pursuant to the HMP.
- c. Impacts to Coastal Sage Scrub shall be mitigated at an overall ratio of 2:1, with the creation component satisfying half of the total obligation. The remainder of the mitigation obligation shall be satisfied pursuant to the provisions of the HMP.
- d. Impacts to Southern Maritime Chaparral or Maritime Succulent Scrub shall be mitigated at an overall ratio of 3:1, with the creation component satisfying one-third of the total obligation. The remainder of the mitigation obligation shall be satisfied pursuant to the provisions of the HMP.
- e. Impacts to Southern Mixed Chaparral, Native Grassland, and Oak Woodland shall be mitigated respectively at ratios of 1:1, 3:1, and 3:1 with the creation component satisfying the obligation or one-third of the total obligation. The remainder of the mitigation obligation shall be satisfied pursuant to the provisions of the HMP.
- f. Mitigation for impacts within the coastal zone should be provided within the coastal zone if possible, particularly the 1:1 creation component, in order to have no net loss of habitat within the coastal zone. Mitigation measures on land outside the Coastal Zone may be acceptable if such mitigation would clearly result in higher levels of habitat protection and value and/or would provide significantly greater mitigation ratios, and the mitigation area is part of the HMP. Land area inside and outside the coastal zone which serves as mitigation for habitat impacts in the coastal zone shall be permanently retired from development potential and secured as part of the HMP preserve management plan as a condition of development approval.
- g. Habitat mitigation requirements other than the creation or substantial restoration component may be partially or wholly fulfilled by acquisition of existing like habitat and/or retirement of development credits on existing like habitat with permanent preservation as part of the HMP preserve management plan.
- h. All mitigation areas, onsite and offsite, shall be secured with a conservation easement in favor of the wildlife agencies. In addition, a preserve management plan shall be prepared for the mitigation areas, to the satisfaction of the City, the wildlife agencies, and the Coastal Commission. The preserve management plan shall ensure adequate funding to protect the preserve as open space and to maintain the biological values of the mitigation areas in perpetuity.

Management provisions and funding shall be in place prior to any impacts to habitat. At a minimum, monitoring reports shall be required as a condition of development approval after the first and third year of habitat mitigation efforts. The preserve management plan shall be incorporated into the Implementation Plan of the LCP through an LCP amendment within one year of Commission certification of the HMP as part of the certified LCP.

- i. If any conflict should arise between these Policies of the LCP and the provisions of the HMP, the LCP shall take precedence. If any conflict should arise between the policies of the certified Mello II LUP and the certified Implementation Plan, the policies of the certified Mello II LUP shall take precedence.
- 3-1.11 Highly Constrained Properties

There are properties in the Coastal Zone that are entirely or almost entirely constrained by environmentally sensitive habitat area (ESHA). In these cases, one of the following additional standards shall apply:

- If more than 80% of the property by area is covered with ESHA at least 75% of the property shall be conserved, OR
- If the City, with the concurrences of the wildlife agencies and the Coastal Commission through an LCP amendment, approves a Hardline preserve boundary for any of the above-described properties as part of the HMP, then the amount of onsite preservation as identified in the Hardline boundary shall apply.
- 3-1.12 Buffers and Fuel Modification Zones

Buffers shall be provided between all preserved habitat areas and development. Minimum buffer widths shall be provided as follows:

- a. 100 ft. for wetlands
- b. 50 ft. for riparian areas
- c. 20 ft. for all other native habitats (coastal sage scrub, southern maritime chaparral, maritime succulent scrub, southern mixed chaparral, native grassland, oak woodland)

Any proposed reductions in buffer widths for a specific site shall require sufficient information to determine that a buffer of lesser width will protect the identified resources. Such information shall include, but is not limited to, the size and type of the development and/or proposed mitigation (such as planting of vegetation or the construction of fencing) that will also achieve the purposes of the buffer. The California Department of Fish and Game, the U.S. Fish and Wildlife Service, and the Coastal Commission staff shall be consulted in such buffer determinations.

No development, grading, or alterations, including clearing of vegetation, shall occur in the buffer area, except for:

a. Modification Zone 3 to a maximum of 20 ft. for upland and non-riparian habitat. No fuel modification shall take place within 50 ft. of riparian areas, wetlands, or oak woodland.

b. For buffer areas 50 ft. or greater in width, recreation trails and public pathways within the first 15 feet of the buffer closest to the development, provided that construction of the trail or pathway and its proposed use is consistent with the preservation goals for the adjacent habitat, and that appropriate measures are taken for physical separation from sensitive areas.

Buffer areas that do not contain native habitat shall be landscaped using native plants. Signage and physical barriers such as walls or fences shall be required to minimize edge effects of development.

3-1.13 Invasive Plants

The use of invasive plant species in the landscaping for developments such as those identified in Table 12 of the HMP shall be prohibited.

### POLICY 3-2 BUENA VISTA LAGOON

Developments located along the first row of lots bordering Buena Vista Lagoon, including the parcel at the mouth of the lagoon (See Exhibit 4.5), shall be designated for residential development at a density of up to 4 dwelling units per acre. Proposed development in this area shall be required to submit topographic and vegetation mapping and analysis, as well as soils reports, as part of the coastal development permit application. Such information shall be provided as a part of or in addition to any required Environmental Impact Report, and shall be prepared by qualified professionals and in sufficient detail to enable the City to locate the boundary of wetland and upland areas and areas of slopes in excess of 25%. Topographic maps shall be submitted at a scale sufficient to determine the appropriate developable areas, generally not less than a scale of 1" - 100" with a topographic contour interval of 5 feet, and shall include an overlay delineating the location of the proposed project. Criteria used to identify any wetlands existing on the site shall be those of Section 30121 of the Coastal Act and based upon the standards of the Local Coastal Program mapping regulations, and shall be applied in consultation with the State Department of Fish and Game.

Development shall be clustered to preserve open space for habitat protection. Minimum setbacks of at least 100 feet from wetlands shall be required in all development, in order to buffer such sensitive habitat areas from intrusion unless otherwise permitted pursuant to Policy 3-1.12. Such buffer areas, as well as other open space areas required in permitted development to preserve habitat areas, shall be permanently preserved for habitat uses through provision of an open space easement as a condition of project approval. In the event that a wetland areas is bordered by steep slopes (in excess of 25%) which will act as a natural buffer to the habitat area, a buffer area of less than 100 feet in width may be permitted.

The density of any permitted development shall be based upon the <u>net</u> developable area of the parcel, excluding any portion of a parcel which is in wetlands.

Storm drain alignments as proposed in the City of Carlsbad Drainage Master Plan which would be carried through or empty into Buena Vista Lagoon shall not be permitted, unless such improvements comply with the requirements of Sections 30230, 30231, 30233, and 30235 of the Coastal Act by maintaining or enhancing the functional capacity of the lagoon in a manner acceptable to the State Department of Fish and Game.

Land divisions shall only be permitted on parcels bordering the Lagoon pursuant to a single planned unit development permit for the entire original parcel.

# POLICY 3-3 BATIQUITOS LAGOON

Erosion, drainage, and sedimentation of Batiquitos Lagoon were previously addressed, in the certified Local Coastal Program prepared by the Coastal Commission for the areas subject to AB462 (Mello I Segment) (See Exhibit 1.1). Development within the area which is the subject of that plan AB462 (Mello I Segment), and of AB1971 (Mello II Segment), shall also be required to meet those same policies. Much of the Batiquitos Lagoon watershed is designated in this plan for continued agricultural use which does not require a coastal development permit. When a coastal development will be carried out in a manner that assures protection of the water quality of the Lagoon. Removal of major vegetation, for instance, requires a coastal development permit, and such permitted activity shall be conditioned to limit the manner, time, and location of vegetation removal so as to minimize soil erosion.

Development shall be clustered to preserve sensitive habitat areas and maintain the maximum amount of permanent open space feasible. At a minimum, the following policies shall regulate development in areas adjacent to the lagoon:

- a) A minimum setback of 100 feet from the wetland shall be required, with the wetland area determined as described in Policy 3-2, Buena Vista Lagoon on Page 56.
- b) At least two-thirds (2/3) of any permitted development shall be clustered on the half of the property furthest away from the lagoon at the base of the bluff.
- c) Existing mature trees shall be preserved.
- d) An offer to dedicate land for public recreation use, in favor of the City of Carlsbad or State Coastal Conservancy and irrevocable for a term of 21 years, shall be required as a condition of development. The required land dedication shall be of a size adequate to accommodate public use facilities including some picnic tables and public parking, and shall include a public access trail parallel to the lagoon shore of at least 15 feet in width with unobstructed views to the lagoon.
- e) To facilitate provision of public use areas and preservation of environmentally sensitive lands, and to maintain the outstanding visual resources in the area surrounding the lagoon, an additional density credit of one dwelling unit per acre of developed land shall be provided for each two and one half per cent  $(2\frac{1}{2}\%)$  of total lot area, excluding wetlands, which is maintained in open space and public recreation in excess of fifty per cent (50%) of the total lot area, excluding wetlands.
- f) Land divisions shall only be permitted on parcels bordering the lagoon pursuant to a single planned development permit over the entire original parcel. The base residential density shall be a maximum of 12 dwelling units per gross acre, excluding wetlands, subject to increase as provided in Policy 3-3 e) above.

### POLICY 3-4 GRADING AND LANDSCAPING REQUIREMENTS

Permitted new development shall comply with the following requirements:

a) All development must include mitigation measures for the control of urban runoff flow rates and velocities, urban pollutants, erosion and sedimentation in accordance with the requirements of

the City's Grading Ordinance, Storm Water Ordinance, Standard Urban Storm Water Mitigation Plan (SUSMP), City of Carlsbad Drainage Master Plan, and the following additional requirements. The SUSMP, dated April 2003 and as amended, the City of Carlsbad Drainage Master Plan are hereby incorporated into the LCP by reference. Development must also comply with the requirements of the Jurisdictional Urban Runoff Management Program (JURMP) and the San Diego County Hydrology Manual to the extent that these requirements are not inconsistent with any policies of the LCP.

- b) All graded areas shall be landscaped prior to October 1st of each year with either temporary or permanent landscaping materials, to reduce erosion potential. Such landscaping shall be maintained and replanted if not well-established by December 1st following the initial planting.
- c) Prior to making land use decisions, the City shall utilize methods available to estimate increases in pollutant loads and flows resulting from proposed future development. The City shall require developments to incorporate structural and non-structural best management practices (BMPs) to mitigate the projected increases in pollutant loads and minimize any increases in peak runoff rate.
- d) Water pollution prevention methods shall be implemented to the maximum extent practicable, and supplemented by pollutant source controls and treatment. Small collection strategies located at, or as close as possible to, the source (i.e., the point where water initially meets the ground) to minimize the transport of urban runoff and pollutants offsite and into a municipal separate storm sewer system (MS4) shall be utilized.
- e) Post-development runoff from a site shall not contain pollutant loads which cause or contribute to an exceedance of receiving water quality objectives or which have not been reduced to the maximum extent practicable.
- f) Development projects should be designed to comply with the following site design principles:
  - 1. Protect slopes and channels to decrease the potential for slopes and/or channels from eroding and impacting storm water runoff.
  - 2. To the extent practicable, cluster development on the least environmentally sensitive portions of a site while leaving the remaining land in a natural undisturbed condition.
  - 3. Preserve, and where possible, create or restore areas that provide important water quality benefits, such as riparian corridors, wetlands and buffer zones. Land acquisition of such areas shall be encouraged.
  - 4. Provide development-free buffer zones for natural water bodies.
  - 5. Minimize the amount of impervious surfaces and directly connected impervious surfaces in areas of new development and redevelopment.
  - 6. Where feasible implement site design/landscape features to slow runoff and maximize on-site infiltration of runoff.
  - 7. Properly design outdoor material storage areas (including the use of roof or awning covers) to minimize the opportunity for toxic compounds, oil and grease, heavy metals, nutrients, suspended solids and other pollutants from entering the storm water conveyance system.
  - 8. Incorporate roof or awning covers over trash storage areas to prevent off-site transport of trash and other pollutants from entering the storm water conveyance system.

- 9. Limit disturbances of natural water bodies and natural drainage systems caused by development including roads, highways and bridges.
- 10. Design streets and circulation systems to reduce pollutants associated with vehicles and traffic resulting from development.
- g) Priority projects identified in the SUSMP will incorporate structural BMPs and submit a Water Quality Technical Report as specified in the NPDES permit and in the SUSMP.
- h) Structural BMPs used to meet SUSMP requirements for priority projects shall be based on the California Stormwater Quality Association (CASQA) Stormwater Best Management Practice (BMP) Handbook, dated January 2003 or the current version of that publication, and designed to meet, infiltrate, filter or treat the runoff produced from each storm event up to and including the 85th percentile 24-hour storm event.
- i) Priority projects will include projects increasing impervious area by more than 2,500 square feet or by more than 10% of existing impervious area, that are in, adjacent to or drain directly to Environmentally Sensitive Areas (ESA), identified in the City of Carlsbad Standard Urban Storm Water Mitigation Plan (SUSMP) dated April 2003, using the definitions of "adjacent to" and "draining directly to" that are found in the SUSMP.
- j) The City shall include requirements in all coastal development permit approvals to inspect and maintain required BMPs for the life of the project.
- k) The City will encourage and support public outreach and education regarding the potential water quality impacts of development.
- Development shall minimize land disturbance activities during construction (e.g., clearing, grading and cut-and-fill), especially in erosive areas (including steep slopes, unstable areas and erosive soils), to minimize impacts on water quality of excessive erosion and sedimentation. Development shall incorporate soil stabilization BMPs on disturbed areas as soon as feasible.
- m) Projects within 200 feet of the Pacific Ocean shall be dealt with as "Projects Discharging to Receiving Waters within Environmentally Sensitive Areas" as defined in Appendix I of the SUSMP, including being treated as a priority project if they create more than 2,500 square feet of impermeable surface or increase the impermeable surface on the property by more than 10%.
- n) Although residential developments of less than 10 units, including single family residences, are generally exempt from the SUSMP priority project requirements, they shall meet those requirements, including achievement of the numerical sizing standard, if they are in, within 200 feet of, or discharging directly to an ESA, including the Pacific Ocean; or shall provide a written report signed by a licensed civil engineer showing that as the project is designed they are mitigating polluted runoff, including dry weather nuisance flows, to the maximum extent practicable.
- o) Detached residential homes shall be required to use efficient irrigation systems and landscape designs or other methods to minimize or eliminate dry weather flow, if they are within 200 feet of an ESA, coastal bluff or rocky intertidal areas.
- p) The following minor revisions may occur to the Carlsbad SUSMP Storm Water Standards dated April 2003 without an LCP amendment:

- 1. Addition of new Best Management Practices (BMPs) found to be more protective of water quality than current BMPs or removal of BMPs found to be ineffective. (This does not include removal of BMPs or categories of BMPs on the basis that the City finds them to be infeasible or impracticable.)
- 2. Addition of new development categories as Priority Projects.
- 3. Addition of new coastal waters to the map of Environmentally Sensitive Areas.
- 4. Reduction in the area of impervious surfaces used to designate a specific category of Priority Project.
- q) Any minor changes made pursuant to the above list shall be accompanied by a finding that the changes will improve and better protect coastal water quality. The City Engineer or Planning Director shall notify the Executive Director in writing of any of the above listed changes. For any changes not included in the above list, the City shall contact the Executive Director to determine whether an LCP amendment is necessary, and if necessary, shall subsequently apply for an LCP amendment for the changes.

### POLICY 3-5 KELLY RANCH/MACARIO CANYON AREA

(a) <u>Maximum Density of Development</u>

Residential densities in the 433-acre Kelly Ranch shall be permitted and based on the underlying LCP Land Use designation. The residential land use designations shall represent the maximum density permitted subject to application of requested density bonuses pursuant to Chapter 21.86 of the Carlsbad Municipal Code and the applicable resource protection provisions of the certified LCP.

Approximately 2.8 acres located adjacent to and west of Cannon Road, CDP 98-47 are designated Open Space with an interpretive center for Agua Hedionda Lagoon designated as an allowable use.

(b) <u>Coastal Commission Permit 6-84-617 Agriculture</u>

Agricultural preservation policies for the 433-acre Kelly Ranch have been deleted by LCP amendment of 1-85.

(c) <u>Preservation of Steep Slopes, Sensitive Vegetation and Erosion Control</u>

Any development proposal that affects steep slopes (25% inclination or greater) shall be required to prepare a slope map and analysis for the affected slopes. The slope mapping and analysis shall be prepared during CEQA environmental review on a project-by-project basis and shall be required as a condition of a coastal development permit.

- (1) Areas and Slopes Possessing Endangered Species and/or Coastal Sage Scrub and Chaparral Plant communities – For those slopes possessing endangered plant/animal species and/or coastal sage scrub and chaparral plant communities, the following policy language applies:
  - a) Coastal Sage Scrub and Chaparral plant communities shall be preserved in their natural state within designated open space areas shown on the LCP Kelly Ranch Open Space map.

- b) Restoration of the disturbed areas within the delineated open space shall be required as a condition of subdivision approval and shall be developed in consultation with the Department of Fish and Game. The disturbed areas shall be revegetated and existing vegetation enhanced with native species to serve as upland transitional habitat to low-lying wetlands and environmentally sensitive habitat areas north and west of Cannon Road. The restoration and enhancement plan shall include a maintenance and monitoring component to assure long-term productivity and continuance of the habitat value.
- c) Upon dedication of a conservation easement or in fee dedication, or upon recordation of offers to dedicate the Kelly Ranch Open Space to the City of Carlsbad or other public entity, development of steep slopes over 25% grade may occur in areas outside the designated open space. Such encroachment shall be approved by the Department of Fish and Game and the U.S. Fish and Wildlife Service as consistent with the State and Federal Endangered Species Act. Dedication will assure preservation of a viable upland habitat corridor and scenic hillsides.
- d) Slopes and habitat areas within the designated open space shall be placed in a permanent open space conservation easement or dedicated in fee as a condition of subdivision approval. The purpose of the open space easement shall be to reduce the potential for localized erosion and slide hazards, to prohibit the removal of native vegetation except for creating authorized firebreaks and/or planting fire retardant vegetation and to protect visual resources of importance to the entire community. The easement shall be granted to the City of Carlsbad to be maintained and managed as part of the LCP open space system for Kelly Ranch.
- (2) Drainage and Runoff Rates Drainage and runoff shall be controlled so as not to exceed at any time the rate associated with the property in its present state, and appropriate measures shall be taken on and/or offsite to prevent siltation of lagoons and other environmentally sensitive areas.
- (3) Installation Timing of Drainage and Runoff Control Measures The appropriate measures shall be installed prior to onsite grading.
- (d) Brush Management A fire suppression plan shall be required for all residential development adjacent to designated open space subject to approval by the City of Carlsbad Fire Department. The fire suppression plan shall incorporate a combination of building materials, sufficient structural setbacks from native vegetation and selective thinning designed to assure safety from fire hazard, protection of native habitat, and landscape screening of the residential structures. No portions of brush management Zone 1 and 2 as defined in the City of Carlsbad Landscape Manual shall occur in designated open space areas. Zone 3 may be permitted within designated open space upon written approval of the Fire Department and only when native fire retardant planting is permitted to replace high and moderate fuel species required to be removed.
- (e) Siting/Parking Due to severe site constraints, innovative siting and design criteria (including shared use of driveways, clustering, tandem parking, pole construction) shall be incorporated to minimize paved surface area. Dwelling units shall be clustered in the relatively flat portions of the site.

- (g) Roads in Open Space Access roads shall be a permitted use within designated open space subject to an approved coastal development permit, only when necessary to access flatter areas and when designed to be the least environmentally damaging feasible alternative. Wildlife corridors shall be required when necessary to facilitate wildlife movement through the open space area.
- (h) Other Uses in Open Space The designated open space on Planning Area D may be modified to accommodate daycare facilities and RV parking which meet the following criteria, subject to an approved coastal development permit:
  - 1) In no case shall the designated open space corridor be less than 800 feet including the desiltation basin on Planning Area E;
  - 2) No development shall encroach into jurisdictional wetlands mapped by the ACOE;
  - 3) The facilities shall be located on the least environmentally sensitive portion of the site and within non-native grassland and/or disturbed agricultural area to the maximum extent possible; and
  - 4) The area utilized for these uses shall be the minimum size necessary to satisfy the requirements of the City of Carlsbad Zoning Code.
- (i) Water Quality:
  - a. All development must include mitigation measures for the control of urban runoff flow rates and velocities, urban pollutants, erosion and sedimentation in accordance with the requirements of the City's Grading Ordinance, Storm Water Ordinance, Standard Urban Storm Water Mitigation Plan (SUSMP), City of Carlsbad Drainage Master Plan, and the following additional requirements. The SUSMP, dated April 2003 and as amended, the City of Carlsbad Drainage Master Plan are hereby incorporated into the LCP by reference. Development must also comply with the requirements of the Jurisdictional Urban Runoff Management Program (JURMP) and the San Diego County Hydrology Manual to the extent that these requirements are not inconsistent with any policies of the LCP.
  - b. Prior to making land use decisions, the City shall utilize methods available to estimate increases in pollutant loads and flows resulting from proposed future development. The City shall require developments to incorporate structural and non-structural best management practices (BMPs) to mitigate the projected increases in pollutant loads and minimize any increases in peak runoff rate.
  - c. Water pollution prevention methods shall be implemented to the maximum extent practicable, and supplemented by pollutant source controls and treatment. Small collection strategies located at, or as close as possible to, the source (i.e., the point where water initially meets the ground) to minimize the transport of urban runoff and pollutants offsite and into a municipal separate storm sewer system (MS4) shall be utilized.
  - d. Post-development runoff from a site shall not contain pollutant loads which cause or contribute to an exceedance of receiving water quality objectives or which have not been reduced to the maximum extent practicable.

- e. Development projects should be designed to comply with the following site design principles:
  - 1. Protect slopes and channels to decrease the potential for slopes and/or channels from eroding and impacting storm water runoff.
  - 2. To the extent practicable, cluster development on the least environmentally sensitive portions of a site while leaving the remaining land in a natural undisturbed condition.
  - 3. Preserve, and where possible, create or restore areas that provide important water quality benefits, such as riparian corridors, wetlands and buffer zones. Land acquisition of such areas shall be encouraged.
  - 4. Provide development-free buffer zones for natural water bodies.
  - 5. Minimize the amount of impervious surfaces and directly connected impervious surfaces in areas of new development and redevelopment.
  - 6. Where feasible implement site design/landscape features to slow runoff and maximize on-site infiltration of runoff.
  - 7. Properly design outdoor material storage areas (including the use of roof or awning covers) to minimize the opportunity for toxic compounds, oil and grease, heavy metals, nutrients, suspended solids and other pollutants from entering the storm water conveyance system.
  - 8. Incorporate roof or awning covers over trash storage areas to prevent off-site transport of trash and other pollutants from entering the storm water conveyance system.
  - 9. Limit disturbances of natural water bodies and natural drainage systems caused by development including roads, highways and bridges.
  - 10. Design streets and circulation systems to reduce pollutants associated with vehicles and traffic resulting from development.
- f. Priority projects identified in the SUSMP will incorporate structural BMPs and submit a Water Quality Technical Report as specified in the NPDES permit and in the SUSMP.
- g. Structural BMPs used to meet SUSMP requirements for priority projects shall be based on the California Stormwater Quality Association (CASQA) Stormwater Best Management Practice (BMP) Handbook, dated January 2003 or the current version of that publication, and designed to meet, infiltrate, filter or treat the runoff produced from each storm event up to and including the 85th percentile 24-hour storm event.
- h. Priority projects will include projects increasing impervious area by more than 2,500 square feet or by more than 10% of existing impervious area, that are in, adjacent to or drain directly to Environmentally Sensitive Areas (ESA), identified in the City of Carlsbad Standard Urban Storm Water Mitigation Plan (SUSMP) dated April 2003, using the definitions of "adjacent to" and "draining directly to" that are found in the SUSMP.
- i. The City shall include requirements in all coastal development permit approvals to inspect and maintain required BMPs for the life of the project.
- j. The City will encourage and support public outreach and education regarding the potential water quality impacts of development.

- k. Development shall minimize land disturbance activities during construction (e.g., clearing, grading and cut-and-fill), especially in erosive areas (including steep slopes, unstable areas and erosive soils), to minimize impacts on water quality of excessive erosion and sedimentation. Development shall incorporate soil stabilization BMPs on disturbed areas as soon as feasible.
- 1. Projects within 200 feet of the Pacific Ocean shall be dealt with as "Projects Discharging to Receiving Waters within Environmentally Sensitive Areas" as defined in Appendix I of the SUSMP, including being treated as a priority project if they create more than 2,500 square feet of impermeable surface or increase the impermeable surface on the property by more than 10%.
- m. Although residential developments of less than 10 units, including single family residences, are generally exempt from the SUSMP priority project requirements, they shall meet those requirements, including achievement of the numerical sizing standard, if they are in, within 200 feet of, or discharging directly to an ESA, including the Pacific Ocean; or shall provide a written report signed by a licensed civil engineer showing that as the project is designed they are mitigating polluted runoff, including dry weather nuisance flows, to the maximum extent practicable.
- n. Detached residential homes shall be required to use efficient irrigation systems and landscape designs or other methods to minimize or eliminate dry weather flow, if they are within 200 feet of an ESA, coastal bluffs or rocky intertidal areas.
- o. The following minor revisions may occur to the Carlsbad SUSMP Storm Water Standards dated April 2003 without an LCP amendment:
  - 1. Addition of new Best Management Practices (BMPs) found to be more protective of water quality than current BMPs or removal of BMPs found to be ineffective. (This does not include removal of BMPs or categories of BMPs on the basis that the City finds them to be infeasible or impracticable.)
  - 2. Addition of new development categories as Priority Projects.
  - 3. Addition of new coastal waters to the map of Environmentally Sensitive Areas.
  - 4. Reduction in the area of impervious surfaces used to designate a specific category of Priority Project.
- p. Any minor changes made pursuant to the above list shall be accompanied by a finding that the changes will improve and better protect coastal water quality. The City Engineer or Planning Director shall notify the Executive Director in writing of any of the above listed changes. For any changes not included in the above list, the City shall contact the Executive Director to determine whether an LCP amendment is necessary, and if necessary, shall subsequently apply for an LCP amendment for the changes.

In addition the following shall apply:

New development and significant redevelopment of private and publicly owned properties, must incorporate design elements and/or Best Management Practices (BMPs) which will effectively prevent runoff contamination, and minimize runoff volume from the site in the developed condition, to the greatest extent feasible. At a minimum, the following specific requirements shall be applied to development of type and/or intensity listed below:

### Residential Development

Development plans for, or which include residential housing development with greater than 10 housing units shall include a drainage and polluted runoff control plan prepared by a licensed engineer, designed to infiltrate, filter or treat the volume of runoff produced from each and every storm event up to and including the 85th percentile 24-hour runoff event, prior to conveying runoff in excess of this standard to the stormwater conveyance system. The plan shall be reviewed and approved by the consulting soils engineer or engineering geologist to ensure the plan is in conformance with their recommendations. The plan shall be designed in consideration of the following criteria, and approved prior to issuance of a coastal development permit:

- a) Maximize the percentage of permeable surfaces and green space to allow more percolation of runoff into the ground and/or design site with the capacity to convey or store peak runoff from a storm and release it at a slow rate so as to minimize the peak discharge into storm drains or receiving water bodies;
- b) Use porous materials for or near walkways and driveways where feasible;
- c) Incorporate design elements which will serve to reduce directly connected impervious area where feasible. Options include the use of alternative design features such as concrete grid driveways, and/or pavers for walkways
- d) Runoff from driveways, streets and other impervious surfaces shall be collected and directed through a system of vegetated and/or gravel filter strips or other media devices, where feasible. Selected filter elements shall be designed to 1) trap sediment, particulates and other solids and 2) remove or mitigate contaminants through infiltration and/or biological uptake. The drainage system shall also be designed to convey and discharge runoff from the building site in a non-erosive manner.
- e) Selected BMPs shall be engineered and constructed in accordance with the design specifications and guidance contained in the California Stormwater Best Management Practices Handbook (Municipal).
- f) The plan must include provisions for regular inspection and maintenance of structural BMPs, for the life of the project.

#### Parking Lots

Development plans for, or which include parking lots greater than 5,000 sq. ft. in size and/or with 25 or more parking spaces, susceptible to stormwater, shall:

a) Incorporate BMPs effective at removing or mitigating potential pollutants of concern such as oil, grease, hydrocarbons, heavy metals, and particulates from stormwater leaving the developed site, prior to such runoff entering the stormwater conveyance system, or any receiving water body. Options to meet this requirement include the use of vegetative filter strips or other media filter devices, clarifiers, grassy swales or berms, vacuum devices or a combination thereof. Selected BMPs shall be designed to collectively infiltrate, filter or treat the volume of runoff produced from each and every storm event up to and including the 85th percentile 24-hour runoff event. BMPs shall be engineered and constructed in accordance with the guidance and specifications provided in the California Stormwater Best Management Practices Handbooks (Commercial and Industrial).

All Development

- a) A public education program designed to raise the level of awareness of water quality issues around the lagoon including such elements as catch basin stenciling and public awareness signs;
- b) A landscape management plan that includes herbicide/pesticide management.

Such measures shall be incorporated into project design through a water quality/urban runoff control plan and monitoring program to ensure the discharge from all proposed outlets is consistent with local and regional standards. Such measures shall be required as a condition of coastal development permit approval at the subdivision and/or development stage, as appropriate.

- (j) Vista Points Public vista points shall be provided at two locations, one in Planning Area J and the other either entirely within Planning Area L or including portions of Planning Area L and the disturbed high points of adjacent Planning Area D, to provide views of the Pacific Ocean, Agua Hedionda Lagoon and its environs, and shall be accessible to the public at large. Vista points may be located in disturbed open space areas subject to approval by the Department of Fish and Game. Support parking shall be provided and may be located either on-street or off-street within close proximity to the vista point(s). Dedications necessary to provide the vista points and access to the vista points shall be a condition of coastal development permit approval at the subdivision stage.
- (k) Public Trails A public trails system that links Agua Hedionda Lagoon, the interpretive center, the street system, open space areas and public vista point(s) shall be provided in consultation with California Department of Fish and Game. Trails provided outside of the public right-of-way shall be dedicated by easement as a condition of subdivision approval. Trail improvements may be a combination of sidewalks within the public right-of-way and, for segments located outside of the public right-of-way, as defined in the Open Space Conservation and Resource Management Plan. Trails shall be installed concurrent with residential development and are indicated on Exhibit 19 (Conceptual Open Space & Conservation Map).
- (1) Public Streets/Gated Communities The street systems shall provide public access and support parking for the public trail system and vista points in the residential developments located in Planning Areas J, K and L of Kelly Ranch. Public access may be provided through public streets, or private streets with public access easements or deed restriction. Private gated communities shall not be permitted within those planning areas.

# POLICY 3-6 SEAPOINTE / ENCINAS CREEK

Permitted uses within the wetlands and designated upland buffer of the Ward property (portion of Parcel #214-010-01) shall be limited to access paths in uplands, aquaculture, fencing, nature study projects or similar resource dependent uses, wetland restoration projects and other improvements necessary to protect wetlands.

### POLICY 3-7 <u>CITY OWNED LANDS ADJACENT TO MACARIO CANYON AND VETERANS</u> <u>MEMORIAL PARK</u>

The City of Carlsbad owns approximately 521 acres in and adjacent to Macario Canyon. A municipal golf course has been proposed for a portion of the property, and a public park is planned for another portion. Development of the property shall be subject to the following policies regarding protection of habitat:

- a. The impact and conservation areas for the Municipal Golf Course are shown as a Hardline design in the HMP (Figure 8 Revised), and which shall serve as the standard of review for determining areas in which development may occur in the future. Areas shown for conservation shall not be impacted or disturbed except for revegtation, restoration and other similar activities related to mitigation. Areas shown for impact may be fully developed with appropriate mitigation.
- b. Any impacts to Coastal Sage Scrub shall be mitigated by on-site creation at a rate of 2:1 in compliance with the no net loss standard stated in Policy 3-1.2. Onsite revegetation or restoration may be done on agricultural, disturbed or non-native grassland areas. For impacts to the Coastal California gnatcatcher, additional mitigation shall be provided by acquisition and preservation at a 1:1 ratio of land supporting gnatcatchers. Impacts to dual criteria slopes shall not exceed 10% in compliance with Policy 4-3(b).
- c. In order to provide a viable north-south wildlife corridor across Macario Canyon, the area shown on the HMP Hardline map as "Veterans Memorial Park Wildlife Corridor" shall be conserved concurrent with any impacts to the Macario Canyon property. No development shall occur within the Wildlife Corridor except a designated trail and rest areas along the trail.
- d. Protection and management of all mitigation areas shall be consistent with Policy 3-1.10.f and h.
- e. The area shown as "Veterans Memorial Park Development Area" is designated for public recreational use. It is the intent of this policy that the public park area be developed so as to maximize public access and provide a variety of recreational opportunities. Development within steep slopes and/or native vegetation shall be limited to passive recreational facilities, such as recreational trails and picnic areas. Within the proposed development areas, grading of steep slope areas with native vegetation shall be limited to the minimum amount necessary to allow such uses.
- f. Segments of the Citywide Trail System viewpoints and other opportunities for public access shall be incorporated into the development areas.
- g. In the riparian area of Macario Canyon Creek, two crossings shall be allowed, as shown in the HMP Hardline exhibit. Crossing #1 shall utilize the existing farm road. Crossing #2 shall utilize a bridge span structure. No riparian impacts shall occur for either crossing.
- h. The design of riparian buffers shall be as shown in the HMP. Buffers shall be landscaped with appropriate native, non-invasive plants to provide a natural transition between recreational areas and riparian habitat, as well as to discourage human intrusion into the riparian area. Appropriate signing and fencing will also be utilized as provided in Section 3-1.12.

#### POLICY 3-8 OTHER PARCELS – SPECIFIC HABITAT PROTECTION STANDARDS

The following standards are intended to be guidelines for development and habitat preservation, based upon best available information at the time these standards were prepared. The standards apply to parcels primarily in Zones 20 and 21 shown on Exhibit A in the HMP Addendum #2 and that are located within the biological core and linkage areas designated in the MHCP, and are in addition to the applicable standards contained in Policy 3-1 and the HMP. The standards are intended to direct development to existing disturbed areas to the maximum extent feasible, limit impacts to native vegetation and establish viable core and linkage areas as delineated in the HMP. In general, each property shall be allowed to develop at least 25% of the site with appropriate mitigation as specified in Policies 3-1.9 through 3-1.12. When individual properties are proposed for rezoning or development, detailed biological information will be required to determine whether the proposal is consistent with Policy 3-1 and the appropriate locations of development and preservation areas.

3-8.1 Assessor's Parcel No. 212-120-33 (Hieatt)

No impact to vernal pools. Minimize impact to vernal pool watersheds.

3-8.2 Assessor's Parcel No. 212-010-3 (Kirgis)

Preserve 75% of property with development clustered immediately adjacent to Kelly Ranch.

3-8.3 Assessor's Parcel No. 215-070-38 (Fernandez)

Cluster development on disturbed areas to the maximum extent feasible. Maximum 10% impact on CSS and SMC for access purposes.

3-8.4 Assessor's Parcel No. 215-040-03 (Muroya)

Cluster development on disturbed areas to the maximum extent feasible. Maximum 10% impact on CSS and SMC for access purposes.

3-8.5 Assessor's Parcel No. 212-040-50 (Emerald Point)

Development limited to disturbed and non-native grassland areas. No impacts to native habitat allowed.

3-8.6 Assessor's Parcel No. 215-020-06 (RWSB)

Development shall be limited to a maximum of 25% of the property, not including Poinsettia Lane construction, and shall be clustered to the maximum extent feasible along disturbed portions of the property adjacent to Cassia Lane and the future Poinsettia Lane extension. Impacts to SMC habitat shall be minimized. A wildlife corridor linkage oriented generally north-south shall be provided on the eastern half of the property and designed to connect to neighboring properties with existing or potential wildlife corridor linkages. Impacts to native habitat shall require onside mitigation through restoration and/or creation of habitat within the designed corridor linkage, in addition to any other required mitigation.

3-8.7 Assessor's Parcel No. 215-020-07 (Maldonado)

Development shall be concentrated along the Poinsettia Lane extension and shall be limited to the western half of the property. No impacts to the coast oak woodland and riparian area except for Poinsettia Lane extension. The eastern half of the property is recommended for offsite mitigation for other properties in Zone 21; however, at minimum a wildlife corridor linkage oriented generally north-south shall be provided on the eastern half of the property and designed to connect to neighboring properties with existing or potential wildlife corridor linkages. The corridor linkage shall include any onsite coast oak woodland area.

3-8.8 Assessor's Parcel No. 215-050-21 (Namikas)

Development shall be limited to a maximum of 25% of the property, not including Poinsettia Lane construction, and shall be clustered on the western portion of the property. No impacts to coast oak woodland, riparian areas or wetlands except for Poinsettia Lane extension. A wildlife corridor linkage oriented generally north-south shall be provided on the eastern portion of the property, include the onsite coast oak woodland area, and be designed to connect to neighboring properties with existing or potential wildlife corridor linkages. Impacts to native habitat shall require onsite mitigation through restoration and/or creation of habitat within the designated corridor linkage, in addition to any other required mitigation.

3-8.9 Assessor's Parcel No. 215-050-22 (Sudduth)

Development shall be limited to a maximum of 25% of the property, not including Poinsettia Lane construction, and shall be clustered on the western portion of the property. No impacts to coast oak woodland, riparian areas or wetlands except for Poinsettia Lane extension. A wildlife corridor linkage oriented generally north-south shall be provided on the eastern portion of the property, include the onsite coast oak woodland area, and be designed to connect to neighboring properties with existing or potential wildlife corridor linkages. Impacts to native habitat shall require onsite mitigation through restoration and/or creation of habitat within the designated corridor linkage, in addition to any other required mitigation.

3-8.10 Assessor's Parcel No. 215-050-44, 45, 46, 47 (Kevane)

Development shall be limited to a maximum of 25% of the property, and shall be clustered on the western portion of the property. No impacts to coast oak woodland, riparian areas or wetlands shall be allowed. A wildlife corridor linkage oriented generally north-south shall be provided on the eastern portion of the property, include the onsite coast oak woodland area, and be designed to connect to neighboring properties with existing or potential wildlife corridor linkages. Impacts to native habitat shall require onsite mitigation through restoration and/or creation of habitat within the designated corridor linkage, in addition to any other required mitigation.

3-8.11 Assessor's Parcel No. 215-050-12 (Reiter)

Development shall be limited to a maximum of 25% of the property, and shall be clustered on the western portion of the property. No impacts to coast oak woodland, riparian areas or wetlands shall be allowed A wildlife corridor linkage oriented generally north-south shall be

provided on the eastern portion of the property, include the onsite coast oak woodland area, and be designed to connect to neighboring properties with existing or potential wildlife corridor linkages. Impacts to native habitat shall require onsite mitigation through restoration and/or creation of habitat within the designated corridor linkage, in addition to any other required mitigation.

#### 3-8.12 Assessor's Parcel No. 215-050-73 (Levatino)

Maximum 25% development clustered on the southern portion of the property. Buffer widths may be reduced and/or additional impacts may be allowed to the extent necessary to obtain site access, and/or to accommodate Circulation Road improvements identified in the certified LCP.

The parcel specific standards listed above are adopted because hardline preserve boundary lines were not established at the time of preparation of the HMP. The purpose of the standards is to ensure that future development is sited to preserve the maximum amount of ESHA within the coastal zone, and to establish a viable habitat corridor and preserve area in Zones 20 and 21. If the City, with the concurrence of the wildlife agencies and the Coastal Commission through an LCP amendment, subsequently approves a hardline preserve boundary for any of the above-described properties as part of the HMP, then the onsite preservation included in the hardline preserve boundary shall apply.

#### 4. GEOLOGIC, FLOODPLAIN, AND SHORELINE HAZARD AREAS

#### POLICY 4-1 COASTAL EROSION

#### I. <u>Development Along Shoreline</u>

For all new development along the shoreline, including additions to existing development, a. a site-specific geologic investigation and analysis similar to that required by the Coastal Commission's Geologic Stability and Blufftop Guidelines shall be required; for permitted development, this report must demonstrate bluff stability for 75 years, or the expected lifetime of the structure, whichever is greater. Additionally, permitted development shall incorporate, where feasible, sub-drainage systems to remove groundwater from the bluffs, and shall use drought-resistant vegetation in landscaping, as well as adhering to the standards for erosion control contained in the City of Carlsbad Drainage Master Plan. A waiver of public liability shall be required for any permitted development for which an assurance of structural stability cannot be provided. All development must include mitigation measures for the control of urban runoff flow rates and velocities, urban pollutants, erosion and sedimentation in accordance with the requirements of the City's Grading Ordinance, Storm Water Ordinances, Standard Urban Storm Water Mitigation Plan (SUSMP), City of Carlsbad Drainage Master Plan, and the following additional requirements. The SUSMP, dated April 2003 and as amended, the City of Carlsbad Drainage Master Plan are hereby incorporated into the LCP by reference. Development must also comply with the requirements of the Jurisdictional Urban Runoff Management Program (JURMP) and the San Diego County Hydrology Manual to the extent that these requirements are not inconsistent with any policies of the LCP.

- b. Prior to making land use decisions, the City shall utilize methods available to estimate increases in pollutant loads and flows resulting from proposed future development. The City shall require developments to incorporate structural and non-structural best management practices (BMPs) to mitigate the projected increases in pollutant loads and minimize any increases in peak runoff rate.
- c. Water pollution prevention methods shall be implemented to the maximum extent practicable, and supplemented by pollutant source controls and treatment. Small collection strategies located at, or as close as possible to, the source (i.e., the point where water initially meets the ground) to minimize the transport of urban runoff and pollutants offsite and into a municipal separate storm sewer system (MS4) shall be utilized.
- d. Post-development runoff from a site shall not contain pollutant loads which cause or contribute to an exceedance of receiving water quality objectives or which have not been reduced to the maximum extent practicable.
- e. Development projects should be designed to comply with the following site design principles:
  - 1. Protect slopes and channels to decrease the potential for slopes and/or channels from eroding and impacting storm water runoff.
  - 2. To the extent practicable, cluster development on the least environmentally sensitive portions of a site while leaving the remaining land in a natural undisturbed condition.
  - 3. Preserve, and where possible, create or restore areas that provide important water quality benefits, such as riparian corridors, wetlands and buffer zones. Land acquisition of such areas shall be encouraged.
  - 4. Provide development-free buffer zones for natural water bodies.
  - 5. Minimize the amount of impervious surfaces and directly connected impervious surfaces in areas of new development and redevelopment.
  - 6. Where feasible implement site design/landscape features to slow runoff and maximize on-site infiltration of runoff.
  - 7. Properly design outdoor material storage areas (including the use of roof or awning covers) to minimize the opportunity for toxic compounds, oil and grease, heavy metals, nutrients, suspended solids and other pollutants from entering the storm water conveyance system.
  - 8. Incorporate roof or awning covers over trash storage areas to prevent off-site transport of trash and other pollutants from entering the storm water conveyance system.
  - 9. Limit disturbances of natural water bodies and natural drainage systems caused by development including roads, highways and bridges.
  - 10. Design streets and circulation systems to reduce pollutants associated with vehicles and traffic resulting from the development.
- f. Priority projects identified in the SUSMP will incorporate structural BMPs and submit a Water Quality Technical Report as specified in the NPDES permit and in the SUSMP.

- g. Structural BMPs used to meet SUSMP requirements for priority projects shall be based on the California Stormwater Quality Association (CASQA) Stormwater Best Management Practice (BMP) Handbook, dated January 2003 or the current version of that publication, and designed to meet, infiltrate, filter or treat the runoff produced from each storm event up to and including the 85th percentile 24-hour storm event.
- h. Priority projects will include projects increasing impervious area by more than 2,500 square feet or by more than 10% of existing impervious area, that are in, adjacent to or drain directly to Environmentally Sensitive Areas (ESA), identified in the City of Carlsbad Standard Urban Storm Water Mitigation Plan (SUSMP) dated April 2003, using the definitions of "adjacent to" and "draining directly to" that are found in the SUSMP.
- i. The City shall include requirements in all coastal development permit approvals to inspect and maintain required BMPs for the life of the project.
- j. The City will encourage and support public outreach and education regarding the potential water quality impacts of development.
- k. Development shall minimize land disturbance activities during construction (e.g., clearing, grading and cut-and-fill), especially in erosive areas (including steep slopes, unstable areas and erosive soils), to minimize impacts on water quality of excessive erosion and sedimentation. Development shall incorporate soil stabilization BMPs on disturbed areas as soon as feasible.
- 1. Projects within 200 feet of the Pacific Ocean shall be dealt with as "Projects Discharging to Receiving Water within Environmentally Sensitive Areas" as defined in Appendix I of the SUSMP, including being treated as a priority project if they create more than 2,500 square feet of impermeable surface or increase the impermeable surface on the property by more than 10%.
- m. Although residential developments of less than 10 units, including single family residences, are generally exempt from the SUSMP priority requirements, they shall meet those requirements, including achievement of the numerical sizing standard, if they are in, within 200 feet of, or discharging directly to an ESA, including the Pacific Ocean; or shall provide a written report signed by a licensed civil engineer showing that as the project is designed they are mitigating polluted runoff, including dry weather nuisance flows, to the maximum extent practicable.
- n. Detached residential homes shall be required to use effective irrigation systems and landscape designs or other methods to minimize or eliminate dry weather flow, if they are within 200 feet of an ESA, coastal bluff or rocky intertidal areas.
- o. The following minor revisions may occur to the Carlsbad SUSMP Storm Water Standards dated April 2003 without an LCP amendment:

- 1. Addition of new Best Management Practices (BMPs) found to be more protective of water quality than current BMPs or removal of BMPs found to be ineffective. (This does not include removal of BMPs or categories of BMPs on the basis that the City finds them to be infeasible or impractical.)
- 2. Addition of new development categories as Priority Projects.
- 3. Addition of new coastal waters to the map of Environmentally Sensitive Areas.
- 4. Reduction in the area of impervious surfaces used to designate a specific category of Priority Project.
- p. Any minor changes made pursuant to the above list shall be accompanied by a finding that the changes will improve and better protect coastal water quality. The City Engineer or Planning Director shall notify the Executive Director in writing of any of the above listed changes. For any changes not included in the above list, the City shall contact the Executive Director to determine whether an LCP amendment is necessary, and if necessary, shall subsequently apply for an LCP amendment for the changes.

#### II. Beach Sand Erosion

Pursue mitigation measures which address the causes of beach sand erosion; sand dredging and use of the Longard Tube to reduce wave energy are two such measures which have been suggested. The City should continue to participate in the Regional Coastal Erosion Committee's studies of the causes and cures for shoreline erosion.

#### III. <u>Shoreline Structures</u>

Revetments, breakwaters, groins, harbor channels, seawalls, cliff retaining walls, and other such construction that alters natural shoreline processes shall be permitted when required to serve coastal-dependent uses or to protect existing structures or public beaches in danger from erosion, and when designed to eliminate or mitigate adverse impacts on local shoreline sand supply. As a condition of coastal development permit approval, permitted shoreline structures may be required to replenish the beach with imported sand. Provisions for the maintenance of any permitted seawalls shall be included as a condition of project approval.

Projects which create dredge spoils shall be required to deposit such spoils on the beaches if the material is suitable for sand replenishment.

#### IV. <u>Undevelopable Shoreline Features</u>

No development shall be permitted on any sand or rock beach or on the face of any ocean bluff, with the exception of accessways to provide public beach access and of limited public recreation facilities.

#### POLICY 4-2 LANDSLIDES AND SLOPE INSTABILITY

The soils investigations now required as part of the land subdivision process are adequate to identify with specificity areas of landslide and instability. However, these investigations will need to be particularly thorough in those areas with La Jolla Group soils which have been identified for potential future development.

Currently, soils investigations are only required for subdivisions. In the future, any development proposed for areas known to be prone to landslide shall include a geologic investigation identifying appropriate mitigation measures, and such geologic report shall be substantially as has been required by the Coastal Commission's Geologic Stability and Blufftop Development Guidelines.

#### POLICY 4-3 ACCELERATED SOIL EROSION

#### Areas West of I-5 and the Existing Paseo del Norte and Along El Camino Real Upstream of Existing Storm Drains

For areas west of the existing Paseo del Norte, west of I-5 and along El Camino Real immediately upstream of the existing storm drains, the following policy shall apply:

- All development must include mitigation measures for the control of urban runoff rates a. and velocities, urban pollutants, erosion and sedimentation in accordance with the requirements of the City's Grading Ordinance, Storm Water Ordinance, Standard Urban Storm Water Mitigation Plan (SUSMP), City of Carlsbad Drainage Master Plan, and the additional requirements contained herein. The SUSMP dated April 2003 and as amended, the City of Carlsbad Drainage Master Plan are hereby incorporated into the LCP by reference. Development must also comply with the requirements of the Jurisdictional Urban Runoff Management Program (JURMP) and the San Diego County Hydrology Manual to the extent that these requirements are not inconsistent with any policies of the LCP. Such mitigation shall become an element of the project, and shall be installed prior to the initial grading. At a minimum, such mitigation shall require construction of all improvements shown in the City of Carlsbad Drainage Master Plan and amendments thereto between the project site and the lagoon (including the debris basin), as well as: revegetation of graded areas immediately after grading; and a mechanism for permanent maintenance if the City declines to accept the responsibility. Construction of drainage improvements may be through formation of an assessment district, or through any similar arrangement that allots costs among the various landowners in an equitable manner.
- b. Prior to making land use decisions, the City shall utilize methods available to estimate increases in pollutant loads and flows resulting from proposed future development. The City shall require developments to incorporate structural and non-structural best management practices (BMPs) to mitigate the projected increases in pollutant loads and minimize any increases in peak runoff rate.
- c. Water pollution prevention methods shall be implemented to the maximum extent practicable, and supplemented by pollutant source controls and treatment. Small collection strategies located at, or as close as possible to, the source (i.e., the point where water initially meets the ground) to minimize the transport of urban runoff and pollutants offsite and into a municipal separate storm sewer system (MS4) shall be utilized.
- d. Post-development runoff from a site shall not contain pollutant loads which cause or contribute to an exceedance of receiving water quality objectives or which have not been reduced to the maximum extent practicable.

- e. Development projects should be designed to comply with the following site design principles:
  - 1. Protect slopes and channels to decrease the potential for slopes and/or channels from eroding and impacting storm water runoff.
  - 2. To the extent practicable, cluster development on the least environmentally sensitive portions of a site while leaving the remaining land in a natural undisturbed condition.
  - 3. Preserve, and where possible, create or restore areas that provide important water quality benefits, such as riparian corridors, wetlands and buffer zones. Land acquisition of such areas shall be encouraged.
  - 4. Provide development-free buffer zones for natural water bodies.
  - 5. Minimize the amount of impervious surfaces and directly connected impervious surfaces in areas of new development and redevelopment.
  - 6. Where feasible implement site design/landscape features to slow runoff and maximize on-site infiltration of runoff.
  - 7. Properly design outdoor material storage areas (including the use of roof or awning covers) to minimize the opportunity for toxic compounds, oil and grease, heavy metals, nutrients, suspended solids and other pollutants from entering the storm water conveyance system.
  - 8. Incorporate roof or awning covers over trash storage areas to prevent offsite transport of trash and other pollutants from entering the storm water conveyance system.
  - 9. Limit disturbances of natural water bodies and natural drainage systems caused by development including roads, highways and bridges.
  - 10. Design streets and circulation systems to reduce pollutants associated with vehicles and traffic resulting from development.
- f. Priority projects identified in the SUSMP will incorporate structural BMPs and submit a Water Quality Technical Report as specified in the NPDES permit and in the SUSMP.
- g. Structural BMPs used to meet SUSMP requirements for priority projects shall be based on the California Stormwater Quality Association (CASQA) Stormwater Best Management Practice (BMP) Handbook, dated January 2003 or the current version of that publication, and designed to meet, infiltrate, filter or treat runoff produced from each storm event up to and including the 85th percentile 24-hour storm event.
- h. Priority projects will include projects increasing impervious area by more than 2,500 square feet or by more than 10% of existing impervious area, that are in, adjacent to or drain directly to Environmentally Sensitive Areas (ESA), identified in the City of Carlsbad Standard Urban Storm Water Mitigation Plan (SUSMP) dated April 2003, using the definitions of "adjacent to" and "draining directly to" that are found in the SUSMP.
- i. The City shall include requirements in all coastal development permit approvals to inspect and maintain required BMPs for the life of the project.

- j. The City will encourage and support public outreach and education regarding the potential water quality impacts of development.
- k. Development shall minimize land disturbance activities during construction (e.g., clearing, grading and cut-and-fill), especially in erosive areas (including steep slopes, unstable areas and erosive soils), to minimize impacts on water quality of excessive erosion and sedimentation. Development shall incorporate soil stabilization BMPs on disturbed areas as soon as feasible.
- 1. Projects within 200 feet of the Pacific Ocean shall be dealt with as "Projects Discharging to Receiving Waters within Environmentally Sensitive Areas" as defined in Appendix I of the SUSMP, including being treated as a priority project if they create more than 2,500 square feet of impermeable surface or increase the impermeable surface on the property by more than 10%.
- m. Although residential developments of less than 10 units, including single family residences, are generally exempt from the SUSMP priority project requirements, they shall meet those requirements, including achievement of the numerical sizing standard, if they are in, within 200 feet of, or discharging directly to an ESA, including the Pacific Ocean; or shall provide a written report signed by a licensed civil engineer showing that as the project is designed they are mitigating polluted runoff, including dry weather nuisance flows, to the maximum extent practicable.
- n. Detached residential homes shall be required to use efficient irrigation systems and landscape designs or other methods to minimize or eliminate dry weather flow, if they are within 200 feet of an ESA, coastal bluffs or rocky intertidal areas.
- o. The following minor revisions may occur to the Carlsbad SUSMP Storm Water Standards dated April 2003 without an LCP amendment:
  - 1. Addition of new Best Management Practices (BMP) found to be more protective of water quality than current BMPs or removal of BMPs found to be ineffective. (This does not include removal of BMPs or categories of BMPs on the basis that the City finds them to be infeasible or impracticable.)
  - 2. Addition of new development categories as Priority Projects.
  - 3. Addition of new coastal waters to the map of Environmentally Sensitive Areas.
  - 4. Reduction in the area of impervious surfaces used to designate a specific category of Priority Project.
- p. Any minor changes made pursuant to the above list shall be accompanied by a finding that the changes will improve and better protect coastal water quality. The City Engineer or Planning Director shall notify the Executive Director in writing of any of the above listed changes. For any changes not included in the above list, the City shall contact the Executive Director to determine whether an LCP amendment is necessary, and if necessary, shall subsequently apply for an LCP amendment for the changes.

#### (b) <u>All Other Areas</u>

This policy applies to all other areas except those subject to Policies 3-5 and 3-7 (a) above.

Any development proposal that affects steep slopes (25% inclination or greater) shall be required to prepare a slope map and analysis for the affected slopes. Steep slopes are identified on the PRC Toup maps. The slope mapping and analysis shall be prepared during the CEQA environmental review on a project-by-project basis and shall be required as a condition of a coastal development permit.

(1) Slopes Possessing Endangered Species and/or Coastal Sage Scrub and Chaparral Plant Communities.

For those slopes mapped as possessing endangered plant/animal species and/or Coastal Sage Scrub and Chaparral plant communities, Policies 3-1 and 3-8 and the following provisions would apply:

- a) Slopes of 25% grade and over shall be preserved in their natural state, unless the application of this policy would preclude any reasonable use of the property, in which case an encroachment not to exceed 10% of the steep slope area over 25% grade may be permitted. For existing legal parcels, with all or nearly all of their area in slope area over 25% grade, encroachment may be permitted; however, any such encroachment shall be limited so that at no time is more than 20% of the entire parcel (including areas under 25% slope) permitted to be disturbed from its natural state. This policy shall not apply to the construction of roads on the City's Circulation Element or the development of utility systems. Uses of slopes over 25% may be made in order to provide access to flatter areas if there is no less environmentally damaging alternative available.
- b) No further subdivisions of land or utilization of Planned Unit Developments shall occur on lots that have their total area in excess of 25% slope unless a Planned Unit Development is proposed which limits grading and development to not more than 10% of the total site area.
- c) Slopes and areas remaining undisturbed as a result of the hillside review process, shall be placed in a permanent open space easement as a condition of development approval. The purpose of the open space easement shall be to reduce the potential for localized erosion and slide hazards, to prohibit the removal of native vegetation except for permitted firebreaks and/or planting other fire retardant native vegetation and to protect visual resources of importance to the entire community.
- d) The percentage of steep slope encroachment listed in (a) and (b) above may be modified only for development consistent with the approved HMP and the resource habitat protection policies including Policy 3 above, and approved as part of the City's Incidental Take Permit pursuant to the adopted HMP.
- (2) All Other Steep Slope Areas:

For all other steep slope areas, the City Council may allow exceptions to the above grading provisions provided the following mandatory findings to allow exceptions are made:

- a) A soils investigation conducted by a licensed soils engineer has determined the subject slope area to be stable and grading and development impacts mitigatable for at least 75 years, or life of structure.
- b) Grading of the slope is essential to the development intent and design.
- c) Slope disturbance will not result in substantial damage or alteration to major wildlife habitat or native vegetation areas and is consistent with the habitat protection policies contained in Policies 3-1 and 3-8.
- d) If the area proposed to be disturbed is predominated by steep slopes and is in excess of 10 acres, no more than one third of the total steep slope area shall be subject to major grade changes.
- e) If the area proposed to be disturbed is predominated by steep slopes and is less than 10 acres, complete grading may be allowed only if no interruption of significant wildlife corridors occurs.
- f) Because north-facing slopes are generally more prone to stability problems and in many cases contain more extensive natural vegetation, no grading or removal of vegetation from these areas will be permitted unless all <u>environmental impacts</u> have been mitigated. Overriding circumstances are not considered adequate mitigation.
- (3) Drainage and Erosion Control
  - a. All development must include mitigation measures for the control of urban runoff flow rates and velocities, urban pollutants, erosion and sedimentation in accordance with the requirements of the City's Grading Ordinance, Storm Water Ordinance, Standard Urban Storm Water Mitigation Plan (SUSMP), City of Carlsbad Drainage Master Plan, and the additional requirements contained herein. The SUSMP, dated April 2003 and as amended, and the City of Carlsbad Drainage Master Plan are hereby incorporated into the LCP by reference. Development must also comply with the requirements of the Jurisdictional Urban Runoff Management Program (JURMP) and the San Diego County Hydrology Manual to the extent that these requirements are not inconsistent with any policies of the LCP.
  - b. Prior to making land use decisions, the City shall utilize methods available to estimate increases in pollutant loads and flows resulting from proposed future development. The City shall require developments to incorporate structural and non-structural best management practices (BMPs) to mitigate the projected increases in pollutant loads and minimize any increases in peak runoff rate.
  - c. Water pollution prevention methods shall be implemented to the maximum extent practicable, and supplemented by pollutant source controls and treatment. Small collection strategies located at, or as close as possible to, the source (i.e., the point where water initially meets the ground) to minimize the transport of urban runoff and pollutants offsite and into a municipal separate storm sewer system (MS4) shall be utilized.
  - d. Post-development runoff from a site shall not contain pollutant loads which cause or contribute to an exceedance of receiving water quality objectives or which have not been reduced to the maximum extent practicable.

- e. Development projects should be designed to comply with the following site design principles:
  - 1. Protect slopes and channels to decrease the potential for slopes and/or channels from eroding and impacting storm water runoff.
  - 2. To the extent practicable, cluster development on the least environmentally sensitive portions of a site while leaving the remaining land in a natural undisturbed condition.
  - 3. Preserve, and where possible, create or restore areas that provide important water quality benefits, such as riparian corridors, wetlands and buffer zones. Land acquisition of such areas shall be encouraged.
  - 4. Provide development-free buffer zones for natural water bodies.
  - 5. Minimize the amount of impervious surfaces and directly connected impervious surfaces in areas of new development and redevelopment.
  - 6. Where feasible implement site design/landscape features to slow runoff and maximize on-site infiltration of runoff.
  - 7. Properly design outdoor material storage areas (including the use of roof or awning covers) to minimize the opportunity for toxic compounds, oil and grease, heavy metals, nutrients, suspended solids and other pollutants from entering the storm water conveyance system.
  - 8. Incorporate roof or awning covers over trash storage areas to prevent offsite transport of trash and other pollutants from entering the storm water conveyance system.
  - 9. Limit disturbances of natural water bodies and natural drainage systems caused by development including roads, highways and bridges.
  - 10. Design streets and circulation systems to reduce pollutants associated with vehicles and traffic resulting from development.
- f. Priority projects identified in the SUSMP will incorporate structural BMPs and submit a Water Quality Technical Report as specified in the NPDES permit and in the SUSMP.
- g. Structural BMPs used to meet SUSMP requirements for priority projects shall be based on the California Stormwater Quality Association (CASQA), Stormwater Best Management Practice (BMPs) Handbook, dated January 2003 or the current version of that publication, and designed to meet, infiltrate, filter or treat the runoff produced from each storm event up to and including the 85th percentile 24-hour storm event.
- h. Priority projects will include projects increasing impervious area by more than 2,500 square feet or by more than 10% of existing impervious area, that are in, adjacent to or drain directly to Environmentally Sensitive Areas (ESA), identified in the City of Carlsbad Standard Urban Storm Water Mitigation Plan (SUSMP) dated April 2003, using the definitions of "adjacent to" and "draining directly to" that are found in the SUSMP.
- i. The City shall include requirements in all coastal development permit approvals to inspect and maintain required BMPs for the life of the project.

- j. The City will encourage and support public outreach and education regarding the potential water quality impacts of development.
- k. Development shall minimize land disturbance activities during construction (e.g., clearing, grading and cut-and-fill), especially in erosive areas (including steep slopes, unstable areas and erosive soils), to minimize impacts on water quality of excessive erosion and sedimentation. Development shall incorporate soil stabilization BMPs on disturbed areas as soon as feasible.
- 1. Projects within 200 feet of the Pacific Ocean shall be dealt with as "Projects Discharging to Receiving Waters within Environmentally Sensitive Areas" as defined in Appendix I of the SUSMP, including being treated as a priority project if they create more than 2,500 square feet of impermeable surface or increase the impermeable surface on the property by more than 10%.
- m. Although, residential developments of less than 10 units, including single family residences, are generally exempt from the SUSMP priority project requirements, they shall meet those requirements, including achievement of the numerical sizing standard, if they are in, within 200 feet of, or discharging directly to an ESA, including the Pacific Ocean; or shall provide a written report signed by a licensed civil engineer showing that as the project is designed they are mitigating polluted runoff, including dry weather nuisance flows, to the maximum extent practicable.
- n. Detached residential homes shall be required to use efficient irrigation systems and landscape designs or other methods to minimize or eliminate dry weather flow, if they are within 200 feet of an ESA, coastal bluff or rocky intertidal areas.
- o. The following minor revisions may occur to the Carlsbad SUSMP Storm Water Standards dated April 2003 without an LCP amendment:
  - 1. Addition of new Best Management Practices (BMPs) found to be more protective of water quality than current BMPs or removal of BMPs found to be ineffective. (This does not include removal of BMPs or categories of BMPs on the basis that the City finds them to be infeasible or impracticable.)
  - 2. Addition of new development categories as Priority Projects.
  - 3. Addition of new coastal waters to the map of Environmentally Sensitive Areas.
  - 4. Reductions in the area of impervious surfaces used to designate a specific category of Priority Project.
- p. Any minor changes made pursuant to the above list shall be accompanied by a finding that the changes will improve and better protect coastal water quality. The City Engineer or Planning Director shall notify the Executive Director in writing of any of the above listed changes. For any changes not included in the above list, the City shall contact the Executive Director to determine whether an LCP amendment is necessary, and if necessary, shall subsequently apply for an LCP amendment for the changes.

(4) Required Drainage or Erosion Control Facility Maintenance Arrangements:

Development approvals shall include detailed maintenance arrangements for providing the ongoing repair and maintenance for all approved drainage or erosion-control facilities.

(5) Installation & Timing of Permanent Runoff and Erosion Control Devices:

All permanent runoff-control and erosion-control devices shall be developed and installed prior to or concurrent with any onsite grading activities.

(6) Required Open Space Easements on Undeveloped Slopes:

All undevelopable slopes shall be placed in open space easements as a condition of development approval.

#### POLICY 4-4 REMOVAL OF NATURAL VEGETATION

When earth changes are required and natural vegetation is removed, the area and duration of exposure shall be kept at a minimum.

#### POLICY 4-5 SOIL EROSION CONTROL PRACTICES

- a. Soil erosion control practices shall be used against "onsite" soil erosion. These include keeping soil covered with temporary or permanent vegetation or with mulch materials, special grading procedures, diversion structures to divert surface runoff from exposed soils, and grade stabilization structures to control surface water. All development must include mitigation measures for the control of urban runoff flow rates and velocities, urban pollutants, erosion and sedimentation in accordance with the requirements of the City's Grading Ordinance, Storm Water Ordinance, Standard Urban Storm Water Mitigation Plan (SUSMP), City of Carlsbad Drainage Master Plan, and the additional requirements contained herein. The SUSMP, dated April 2003 and as amended, and the City of Carlsbad Drainage Master Plan are hereby incorporated into the LCP by reference. Development must also comply with the requirements of the Jurisdictional Urban Runoff Management Program (JURMP) and the San Diego County Hydrology Manual to the extent that these requirements are not inconsistent with any policies of the LCP.
- b. Prior to making land use decisions, the City shall utilize methods available to estimate increases in pollutant loads and flows resulting from proposed future development. The City shall require developments to incorporate structural and non-structural best management practices (BMPs) to mitigate the projected increases in pollutant loads and minimize any increases in peak runoff rate.
- c. Water pollution prevention methods shall be implemented to the maximum extent practicable, and supplemented by pollutant source controls and treatment. Small collection strategies located at, or as close as possible to, the source (i.e., the point where water initially meets the ground) to minimize the transport of urban runoff and pollutants offsite and into a municipal separate storm sewer system (MS4) shall be utilized.

- d. Post-development runoff from a site shall not contain pollutant loads which cause or contribute to an exceedance of receiving water quality objectives or which have not been reduced to the maximum extent practicable.
- e. Development projects should be designed to comply with the following site design principles:
  - 1. Protect slopes and channels to decrease the potential for slopes and/or channels from eroding and impacting storm water runoff.
  - 2. To the extent practicable, cluster development on the least environmentally sensitive portions of a site while leaving the remaining land in a natural undisturbed condition.
  - 3. Preserve, and where possible, create or restore areas that provide important water quality benefits, such as riparian corridors, wetlands and buffer zones. Land acquisition of such areas shall be encouraged.
  - 4. Provide development-free buffer zones for natural water bodies.
  - 5. Minimize the amount of impervious surfaces and directly connected impervious surfaces in areas of new development and redevelopment.
  - 6. Where feasible implement site design/landscape features to slow runoff and maximize on-site infiltration of runoff.
  - 7. Properly design outdoor material storage areas (including the use of roof or awning covers) to minimize the opportunity for toxic compounds, oil and grease, heavy metals, nutrients, suspended solids and other pollutants from entering the storm water conveyance system.
  - 8. Incorporate roof or awning covers over trash storage areas to prevent offsite transport of trash and other pollutants from entering the storm water conveyance system.
  - 9. Limit disturbances of natural water bodies and natural drainage systems caused by development including roads, highways and bridges.
  - 10. Design streets and circulation systems to reduce pollutants associated with vehicles and traffic resulting from development.
- f. Priority projects identified in the SUSMP will incorporate structural BMPs and submit a Water Quality Technical Report as specified in the NPDES permit and in the SUSMP.
- g. Structural BMPs used to meet SUSMP requirements for priority projects shall be based on the California Stormwater Quality Association (CASQA), Stormwater Best Management Practice (BMPs) Handbook, dated January 2003 or the current version of that publication, and designed to meet, infiltrate, filter or treat the runoff produced from each storm event up to and including the 85th percentile 24-hour storm event.
- h. Priority projects will include projects increasing impervious area by more than 2,500 square feet or by more than 10% of existing impervious area, that are in, adjacent to or drain directly to Environmentally Sensitive Areas (ESA), identified in the City of Carlsbad Standard Urban Storm Water Mitigation Plan (SUSMP) dated April 2003, using the definitions of "adjacent to" and "draining directly to" that are found in the SUSMP.
- i. The City shall include requirements in all coastal development permit approvals to inspect and maintain required BMPs for the life of the project.
- j. The City will encourage and support public outreach and education regarding the potential water quality impacts of development.

- k. Development shall minimize land disturbance activities during construction (e.g., clearing, grading and cut-and-fill), especially in erosive areas (including steep slopes, unstable areas and erosive soils), to minimize impacts on water quality of excessive erosion and sedimentation. Development shall incorporate soil stabilization BMPs on disturbed areas as soon as feasible.
- 1. Projects within 200 feet of the Pacific Ocean shall be dealt with as "Projects Discharging to Receiving Waters within Environmentally Sensitive Areas" as defined in Appendix I of the SUSMP, including being treated as a priority project if they create more than 2,500 square feet of impermeable surface or increase the impermeable surface on the property by more than 10%.
- m. Although, residential developments of less than 10 units, including single family residences, are generally exempt from the SUSMP priority project requirements, they shall meet those requirements, including achievement of the numerical sizing standard, if they are in, within 200 feet of, or discharging directly to an ESA, including the Pacific Ocean; or shall provide a written report signed by a licensed civil engineer showing that as the project is designed they are mitigating polluted runoff, including dry weather nuisance flows, to the maximum extent practicable.
- n. Detached residential homes shall be required to use efficient irrigation systems and landscape designs or other methods to minimize or eliminate dry weather flow, if they are within 200 feet of an ESA, coastal bluff or rocky intertidal areas.
- o. The following minor revisions may occur to the Carlsbad SUSMP Storm Water Standards dated April 2003 without an LCP amendment:
  - 1. Addition of new Best Management Practices (BMPs) found to be more protective of water quality than current BMPs or removal of BMPs found to be ineffective. (This does not include removal of BMPs or categories of BMPs on the basis that the City finds them to be infeasible or impracticable.)
  - 2. Addition of new development categories as Priority Projects.
  - 3. Addition of new coastal waters to the map of Environmentally Sensitive Areas.
  - 4. Reductions in the area of impervious surfaces used to designate a specific category of Priority Project.
- p. Any minor changes made pursuant to the above list shall be accompanied by a finding that the changes will improve and better protect coastal water quality. The City Engineer or Planning Director shall notify the Executive Director in writing of any of the above listed changes. For any changes not included in the above list, the City shall contact the Executive Director to determine whether an LCP amendment is necessary, and if necessary, shall subsequently apply for an LCP amendment for the changes.

## POLICY 4-6 <u>"SEDIMENT CONTROL" PRACTICES</u>

a. Apply "sediment control" practices as a perimeter protection to prevent offsite drainage. Preventing sediment from leaving the site should be accomplished by such methods as diversion ditches, sediment traps, vegetative filters, and sediment basins. Preventing erosion is of course the most efficient way to control sediment runoff. All development must include mitigation measures for the control of urban runoff flow rates and velocities, urban pollutants, erosion and sedimentation in accordance with the requirements of the City's Grading Ordinance, Storm Water Ordinance, Standard Urban Storm Water Mitigation Plan (SUSMP), City of Carlsbad Drainage Master Plan, and the following additional requirements. The SUSMP, dated April 2003 and as amended, and the City of Carlsbad Drainage Master Plan are hereby incorporated into the LCP by reference. Development must also comply with the requirements of the Jurisdictional Urban Runoff Management Program (JURMP) and the San Diego County Hydrology Manual to the extent that these requirements are not inconsistent with any policies of the LCP.

- b. Prior to making land use decisions, the City shall utilize methods available to estimate increases in pollutant loads and flows resulting from proposed future development. The City shall require developments to incorporate structural and non-structural best management practices (BMPs) to mitigate the projected increases in pollutant loads and minimize any increases in peak runoff rate.
- c. Water pollution prevention methods shall be implemented to the maximum extent practicable, and supplemented by pollutant source controls and treatment. Small collection strategies located at, or as close as possible to, the source (i.e., the point where water initially meets the ground) to minimize the transport of urban runoff and pollutants offsite and into a municipal separate storm sewer system (MS4) shall be utilized.
- d. Post-development runoff from a site shall not contain pollutant loads which cause or contribute to an exceedance of receiving water quality objectives or which have not been reduced to the maximum extent practicable.
- e. Development projects should be designed to comply with the following site design principles:
  - 1. Protect slopes and channels to decrease the potential for slopes and/or channels from eroding and impacting storm water runoff.
  - 2. To the extent practicable, cluster development on the least environmentally sensitive portions of a site while leaving the remaining land in a natural undisturbed condition.
  - 3. Preserve, and where possible, create or restore areas that provide important water quality benefits, such as riparian corridors, wetlands and buffer zones. Land acquisition of such areas shall be encouraged.
  - 4. Provide development-free buffer zones for natural water bodies.
  - 5. Minimize the amount of impervious surfaces and directly connected impervious surfaces in areas of new development and redevelopment.
  - 6. Where feasible implement site design/landscape features to slow runoff and maximize onsite infiltration of runoff.
  - 7. Properly design outdoor material storage areas (including the use of roof or awning covers) to minimize the opportunity for toxic compounds, oil and grease, heavy metals, nutrients, suspended solids and other pollutants from entering the storm water conveyance system.
  - 8. Incorporate roof or awning covers over trash storage areas to prevent off-site transport of trash and other pollutants from entering the storm water conveyance system.
  - 9. Limit disturbances of natural water bodies and natural drainage systems caused by development including roads, highways and bridges.
  - 10. Design streets and circulation systems to reduce pollutants associated with vehicles and traffic resulting from development.

- f. Priority projects identified in the SUSMP will incorporate structural BMPs and submit a Water Quality Technical Report as specified in the NPDES permit and in the SUSMP.
- g. Structural BMPs used to meet SUSMP requirements for priority projects shall be based on the California Stormwater Quality Association (CASQA) Stormwater Best Management Practice (BMP) Handbook, dated January 2003 or the current version of that publication, and designed to meet, infiltrate, filter or treat the runoff produced from each storm event up to and including the 85th percentile 24-hour storm event.
- h. Priority projects will include projects increasing impervious area by more than 2,500 square feet or by more than 10% of existing impervious area, that are in, adjacent to or drain directly to Environmentally Sensitive Areas (ESA), identified in the City of Carlsbad Standard Urban Storm Water Mitigation Plan (SUSMP) dated April 2003, using the definitions of "adjacent to" and "draining directly to" that are found in the SUSMP.
- i. The City shall include requirements in all coastal development permit approvals to inspect and maintain required BMPs for the life of the project.
- j. The City will encourage and support public outreach and education regarding the potential water quality impacts of development.
- k. Development shall minimize land disturbance activities during construction (e.g., clearing, grading and cut-and-fill), especially in erosive areas (including steep slopes, unstable areas and erosive soils), to minimize impacts on water quality of excessive erosion and sedimentation. Development shall incorporate soil stabilization BMPs on disturbed areas as soon as feasible.
- 1. Projects within 200 feet of the Pacific Ocean shall be dealt with as "Projects Discharging Receiving Waters within Environmentally Sensitive Areas" as defined in Appendix I of the SUSMP, including being treated as a priority project if they create more than 2,500 square feet of impermeable surface or increase the impermeable surface on the property by more than 10%.
- m. Although residential developments of less than 10 units, including single family residences, are generally exempt from the SUSMP priority project requirements, they shall meet those requirements, including achievement of the numerical sizing standard, if they are in, within 200 feet of, or discharging directly to an ESA, including the Pacific Ocean; or shall provide a written report signed by a licensed civil engineer showing that as the project is designed they are mitigating polluted runoff, including dry weather nuisance flows, to the maximum extent practicable.
- n. Detached residential homes shall be required to use efficient irrigation systems and landscape designs or other methods to minimize or eliminate dry weather flow, if they are within 200 feet of an ESA, coastal bluff or rocky intertidal areas.
- o. The following minor revisions may occur to the Carlsbad SUSMP Storm Water Standards dated April 2003 within an LCP amendment:
  - 1. Addition of new Best Management Practices (BMPs) found to be more protective of water quality than current BMPs or removal of BMPs found to be ineffective. (This does not include removal of BMPs or categories of BMPs on the basis that the City finds them to be infeasible or impracticable.)

- 2. Addition of new development categories as Priority Projects.
- 3. Addition of new coastal waters to the map of Environmentally Sensitive Areas.
- 4. Reduction in the area of impervious surfaces used to designate a specific category of Priority Projects.
- q. Any minor changes made pursuant to the above list shall be accompanied by a finding that the changes will improve and better protect coastal water quality. The City Engineer or Planning Director shall notify the Executive Director in writing of any of the above listed changes. For any changes not included in the above list, the City shall contact the Executive Director to determine whether an LCP amendment is necessary, and if necessary, shall subsequently apply for an LCP amendment for the changes.

#### POLICY 4-7 FLOOD HAZARDS

(a) <u>Storm Drainage Facilities in Developed Areas</u>

Storm drainage facilities in developed areas should be improved and enlarged according to the City of Carlsbad Drainage Master Plan, incorporating the changes recommended in the LCP.

(b) <u>City's Grading Ordinance</u>

The City's grading ordinance should be amended to greatly reduce the extent of onsite and offsite erosion due to construction activities. (See policies under Soil Erosion.) Although these are primarily erosion control measures, they will help to prevent sedimentation in downstream drainage facilities.

#### (c) <u>Storm Drainage Facilities in Undeveloped Areas</u>

Drainage improvement districts shall be formed for presently undeveloped areas which are expected to urbanize in the future. The improvement districts would serve to implement the City of Carlsbad Drainage Master Plan. Upstream areas in the coastal zone shall not be permitted to develop prior to installation of the storm drain facilities downstream, in order to assure protection of coastal resources.

#### (d) <u>Financing New Drainage Facilities</u>

New drainage facilities, required within the improvement districts, should be financed either by some form of bond or from fees collected from developers on a cost-per-acre basis.

(e) <u>100-Year Floodplain</u>

Development shall continue to be restricted in 100-year floodplain areas. Continuing the policy of zoning 100-year floodplains as open space will permit natural drainage to occur without the need for flood control channels. No permanent structures or filling shall be permitted in the floodplain and only uses compatible with periodic flooding shall be allowed.

#### (f) Drainage Master Plan

Adopt the provisions of the City of Carlsbad Drainage Master Plan to ameliorate flood and drainage hazards within the planning area.

#### POLICY 4-8 SEISMIC HAZARDS

The provisions of the State Uniform Building Code are not entirely adequate for earthquake protection. The City should continue to monitor the UBCs earthquake provisions and make recommendations for improvement.

Most development in liquefaction-prone areas should have site-specific investigations done addressing the liquefaction problem and suggesting mitigation measures. New residential development in excess of four units, commercial, industrial, and public facilities shall have site-specific geologic investigations completed in known potential liquefaction areas.

#### 5. PUBLIC WORKS AND PUBLIC SERVICES CAPACITIES

#### POLICY 5-1 REGIONAL SEWAGE TRANSPORTATION SYSTEM

The planned improvements to the regional sewage transportation system should be undertaken and completed. These improvements are necessitated by development beyond the coastal zone.

#### POLICY 5-2 FUTURE SEWAGE TREATMENT

Future treatment demands can be met by the combined effects of enlarging the Encina Water Pollution Control Facility and implementing the City of Carlsbad Wastewater Reclamation Master Plan. The City must participate in meeting growth demands beyond the coastal zone.

#### POLICY 5-3 UNTREATED RECLAIMED WATER

Since current Regional Water Quality Control Board requirements may not permit untreated reclaimed water for certain purposes, Carlsbad should participate in the Phase IV expansion of Encina to assure capacity to meet demand both in and out of the coastal zone.

#### POLICY 5-4 TEN PERCENT RESERVE SEWAGE CAPACITY FOR COASTAL DEPENDENT RECREATION AND VISITOR-SERVING USES

The City of Carlsbad <u>Sewer Allocation Plan</u> which allocates limited capacity from Encina should provide a 10% reserve capacity for coastal-dependent uses that emphasize public and commercial recreation and visitor-serving facilities.

#### POLICY 5-5 POINSETTIA LANE

Poinsettia Lane should be completed as a major arterial as indicated on the Local Coastal Program map by 1995. It should also provide direct coastal access to Carlsbad Boulevard. No assessment of agricultural lands shall be made to support this road extension.

#### 6. RECREATION AND VISITOR-SERVING USES

#### POLICY 6-1 ADDITIONAL CITY PARKS

Additional City parks will be required in conjunction with new development. These parks should be a minimum of five acres in order to accommodate a wide variety of both active and passive uses. Locations of additional City parks are Altimira Park (12 acres) and North La Costa Park (five acres); both are listed as proposed parks in the Parks and Recreation Element of Carlsbad's General Plan.

#### POLICY 6-2 <u>REGIONAL PARK</u>

If the population of Carlsbad increases in accordance with SANDAG's projected Series V Population Forecasts, it is estimated that Carlsbad will need to develop a new regional park containing 200 to 300 acres in order to adequately serve the public. A location for a new regional park must, therefore, be established. Consideration should be given to a facility within the Aqua Hedionda Specific Plan Area, or adjacent lands. The Batiquitos Lagoon area should also be considered.

#### POLICY 6-3 ENCINA FISHING AREA

The water related Encina fishing area located adjacent to the San Diego Gas and Electric Company's power plant should be maintained for public use with no fees (See Exhibit 4.9) (See Policy 7-7)

#### POLICY 6-4 NEED FOR ADDITIONAL OVERNIGHT CAMPING

Additional overnight camping facilities, the main source of lower cost visitor and recreational facilities, are needed throughout the San Diego coastal region. Additional facilities of this kind should be provided in a regional park within the Carlsbad area. This can be accomplished in conjunction with an eventual Batiquitos Park, within the Aqua Hedionda Specific Plan Area, and/or along with the development of private recreational facilities.

#### POLICY 6-5 <u>NEED FOR 200 ADDITIONAL HOTEL-MOTEL ROOMS, AND VISITOR-</u> <u>SERVING USES</u>

Approximately 40 acres of additional visitor-serving (hotel-motel and restaurant) uses should be established. Assuming a density of approximately ten hotel-motel rooms per acre, the estimated need of 200 additional rooms can be achieved. Restaurants and other visitor-serving facilities also need to be provided. Suggested locations are the intersections of I-5 with Palomar Airport Road and/or Poinsettia Lane. Not all of this demand needs to be met with land immediately within the coastal zone.

#### POLICY 6-6 ADDITIONAL VISITOR-SERVING FACILITIES AT ELM AVENUE AND CARLSBAD BOULEVARD

Provision should be made for additional visitor-serving facilities, as well as retaining existing visitor uses, at the western terminus of the Elm Avenue corridor in the coastal zone. (See Exhibit 4.10).

#### POLICY 6-7 <u>SMALL BOAT LAUNCHING FACILITY AT SOUTH CARLSBAD STATE</u> <u>BEACH</u>

The possibility of developing the southern portion of Carlsbad State Beach as a small boat launching facility should be pursued to meet this water-related need.

#### POLICY 6-8 DEFINITION OF VISITOR-SERVING COMMERCIAL USES, AND EAST END OF BUENA VISTA LAGOON

"Visitor-serving commercial uses" shall be defined to include hotels and motels, recreational facilities, restaurants and bars, amusement parks, public parks, horticultural gardens, farmers' markets, retail uses accessory to another use which is the primary use of the site, and other accessory uses customarily catering to hotel and motel guests. The May Co. properties located at the east end of Buena Vista Lagoon (See Exhibit 4.5) will be designated for commercial, not visitor-serving commercial uses.

# POLICY 6-9 PROPERTIES FRONTING CARLSBAD BOULEVARD ADJACENT TO AND INCLUDING SOUTH CARLSBAD STATE BEACH

The South Carlsbad State Beach campground should be considered for conversion to a day use beach and upland park if other adequate campground facilities can be developed nearby.

Mixed use development (i.e., residential and recreational-commercial) shall be permitted by right on properties fronting Carlsbad Boulevard across from South Carlsbad State Beach (See Exhibit 4.9). This policy applies only where not in conflict with the agricultural policies of the LCP.

#### POLICY 6-10 LOWER COST VISITOR-SERVING RECREATIONAL USES

Lower cost visitor and recreational facilities shall be protected, encouraged, and, where feasible, provided.

Encourage a range of affordability for overnight visitor accommodations. Evaluate the affordability of any new or redeveloped overnight visitor accommodations, including amenities that reduce the cost of stay. Mitigation may be applied to protect and encourage affordable overnight accommodations.

#### 7. SHORELINE ACCESS

#### POLICY 7-1 CYPRESS AVENUE AND OCEAN STREET AREA

Since there is a lack of adequate access in the northern portions of the planning area, an additional access point shall be provided, of at least 10 feet in width. The site of this accessway should be the vacant parcel located adjacent to the Army/Navy Academy at Cypress Avenue (Del Mar Street), and dedication of an accessway shall be required as a condition of development approval for this site. Such dedication shall be in the form of an offer to the City of Carlsbad, State Coastal Conservancy or other appropriate public agencies, irrevocable for a term of 21 years.

**<u>NOTE:</u>** This site is now developed. As a part of (CCC) development approval, coastal access is open from \_\_\_\_\_ to \_\_\_\_.

#### POLICY 7-2 SHORELINE ACCESS SIGNAGE

The Coastal Conservancy and California State Department of Transportation (CALTRANS) have undertaken a comprehensive program designed to provide appropriate signs designating the shore access points. It is recommended that they identify the existing access points in the Carlsbad coastal zone, and upon approval of the future sites of access it is recommended that these also be identified with signs.

#### POLICY 7-3 ACCESS ALONG SHORELINE

The City will cooperate with the State to ensure that lateral beach access is protected and enhanced to the maximum degree feasible, and will continue to formalize shoreline prescriptive rights. Irrevocable offers of dedication for lateral accessways between the mean high tide line and the base of the coastal bluffs, and vertical accessways where applicable, shall be required in new development consistent with Section 30212 of the California Coastal Act of 1976. There is evidence of historic public use adjacent to Buena Vista Lagoon. Paths crisscross the area near the railroad tracks to the ocean shoreline. Development shall provide access and protect such existing access consistent with the needs to protect the habitat.

**NOTE:** See Exhibit 4.10.

#### POLICY 7-4 CARLSBAD BOULEVARD AND PALOMAR AIRPORT ROAD AREA

An additional access point on the South Carlsbad State Beach shall be provided at about the intersection of Carlsbad Boulevard and Palomar Airport Road.

NOTE: See Exhibit 4.10.

#### POLICY 7-5 ACCESS ON SOUTH CARLSBAD STATE BEACH

There is evidence of poorly-maintained and ill-defined walkways along much of the day use portion of South Carlsbad State Beach. These existing access points shall be improved as part of a State Parks and Recreation Master Plan for the Carlsbad State Beaches.

NOTE: See Exhibit 4.10

#### POLICY 7-6 BUENA VISTA LAGOON

An access trail shall be provided along the southern shoreline of Buena Vista Lagoon (See Exhibit 4.10), to facilitate public awareness of the natural habitat resources of the lagoon. To protect the sensitive resources of this area, access development shall be limited and designed in consultation with the State Department of Fish and Game. In permitted development of properties adjacent to the lagoon (See Exhibit 4.5), offers of dedication of lateral accessways, irrevocable for a term of 21 years, shall be required to be provided to the City of Carlsbad, State Coastal Conservancy, or other appropriate public agencies. Such access dedications shall be of at least 25 feet in width upland from environmentally sensitive areas and any required buffers thereto. In addition, the City of Carlsbad, State Coastal Conservancy, and Wildlife Conservation Board shall seek to obtain lateral accessways across developed lands.

#### POLICY 7-7 ENCINA POWER PLANT SHORE AREA

It is recommended that the shore area owned by the San Diego Gas and Electric Company (area near the Encina Power Plant) be dedicated to the State of California. This area is already heavily used by beach goers and should be maintained by the State for properly continued use.

#### **<u>NOTE:</u>** See Exhibit 4.9 and Policy 6-3.

#### POLICY 7-8 – NORTH END OF OCEAN STREET

On the vacant parcel at the extreme north end of Ocean Street, when development is proposed an irrevocable offer to dedicate the beach and lowland areas shall be required pursuant to Section 30211 of the Coastal Act. Residential development shall be clustered on the highland area and the bluff face shall not be altered. There shall be appropriate blufftop setback based on geologic report taking into account the prominent location, shoreline instability and significant habitat adjacent to the lagoon.

**<u>NOTE:</u>** This parcel is now developed.

#### POLICY 7-9 SOUTH CARLSBAD STATE BEACH – PARKING

Parking facilities are entirely inadequate in the vicinity of the South Carlsbad State Beach. To remedy this problem, the 20-acre site (APN 210-09-7) located between Carlsbad Boulevard and the railroad at the junction of Palomar Airport Road shall be developed for parking facilities of approximately 1,500 spaces. When this facility becomes heavily utilized, jitney service should be initiated between the parking area and designated points along Carlsbad Boulevard.

#### POLICY 7-10 PARKING

Parking standards set forth within the City of Carlsbad Zoning Ordinance are appropriate for the future development of various land uses.

#### POLICY 7-11 STATE BEACH LANDS

Certain portions of underutilized state beach lands will provide a resource to develop future recreational facilities and beach access points. These shall be developed as part of an overall master plan for the Carlsbad beaches to be accomplished by the State of California Parks and Recreation Department.

#### POLICY 7-12 SEAWARD OF OCEAN STREET

New development on the seaward side of Ocean Street shall observe, at a minimum, an ocean setback based on a "stringline" method of measurement. No enclosed portions of a structure shall be permitted further seaward than the adjacent structure to the north and south; no decks or other appurtenances shall be permitted further seaward than those on the adjacent structures to the north and south. This policy shall be used on single-family, "infill" parcels, and a greater ocean setback may be required for geologic reasons.

#### POLICY 7-13 VISUAL ACCESS

Visual access over more than 80% of the Carlsbad coastline is unobstructed because of public ownership. No future public improvements which would obstruct this visual access shall be permitted.

#### POLICY 7-14 VERTICAL SHORELINE ACCESSWAY WIDTH

It is recommended that vertical accessways to the beach generally be at least ten feet in width.

#### POLICY 7-15 <u>SOUTH CARLSBAD STATE BEACH: CONVERSION TO A DAY USE</u> <u>BEACH, AND VERTICAL ACCESS ON MACMAHON PROPERTY</u>

As the demand for day beach use increases and as additional campground facilities are provided within the Carlsbad area, the existing South Carlsbad State Beach campground should be converted to a day use beach. The upland area would serve as an ideal parking and picnicking area with stairway access to the beach below. This designation shall be incorporated within future master planning efforts by the State of California.

The California Commission-required offer of dedication for vertical access on the MacMahon property, located approximately 700 feet north of Cedar Street, shall be enforced as part of Coastal Development Permit F2875, unless the Attorney General's Office resolves the matter through an alternative acceptable to the State Coastal Commission.

#### 8. SCENIC AND VISUAL RESOURCES, HISTORIC RESOURCES

#### POLICY 8-1 SITE DEVELOPMENT REVIEW

The Scenic Preservation Overlay Zone should be applied where necessary throughout the Carlsbad coastal zone to assure the maintenance of existing views and panoramas. Sites considered for development should undergo individual review to determine if the proposed development will obstruct views or otherwise damage the visual beauty of the area. The Planning Commission should enforce appropriate height limitations and see-through construction, as well as minimize any alterations to topography.

#### POLICY 8-2 POTENTIALLY HISTORIC STRUCTURES

The City's historic structures which have the potential to meet criteria for inclusion in the National Register of Historic Places appear to be economically well-used at present. The sites with historic significance of "local importance" also appear to be in active use. However, maintenance, repair and use of these properties may require special attention. The building code flexibility and tax benefits which may be available to such properties need further study. The City of Carlsbad in conjunction with individual property owners of historically significant structures should determine which local and federal programs are applicable and take advantage of them as appropriate.

#### POLICY 8-3 INFILL DEVELOPMENT DESIGN REVIEW

While the Scenic Preservation Overlay Zone can be used to enhance the character of new development, the City of Carlsbad should adopt a policy whereby the unique characteristics of older communities (especially the Elm Street corridor) can be protected through their redevelopment scheme. This policy should reflect design standards which are in accordance with the flavor of the existing neighborhood.

#### POLICY 8-4 ARCHAEOLOGICAL AND PALEONTOLOGICAL RESOURCES

The environmental impact review process will determine where development will adversely affect archaeological and paleontological resources. A site-specific review should also determine the most appropriate methods for mitigating these effects. Most importantly, the City of Carlsbad should require the implementation of these measures.

#### POLICY 8-5 SIGNAGE


On-premise signs should be designed as an integral part of new development. In addition:

- (A) Each business shall be entitled to one facade sign.
- (B) Each shopping complex shall have only one directory sign not to exceed 15 feet in height, including mounding.
- (C) Monument sign` height including mounding shall not exceed 8 feet and shall apply where three (3) or fewer commercial establishments exist on a parcel.
- (D) Tall freestanding and roof signs shall not be allowed.
- (E) Off-premise signs and billboards shall not be allowed.
- (F) Current City regulations shall govern the number of square feet in each permitted sign.

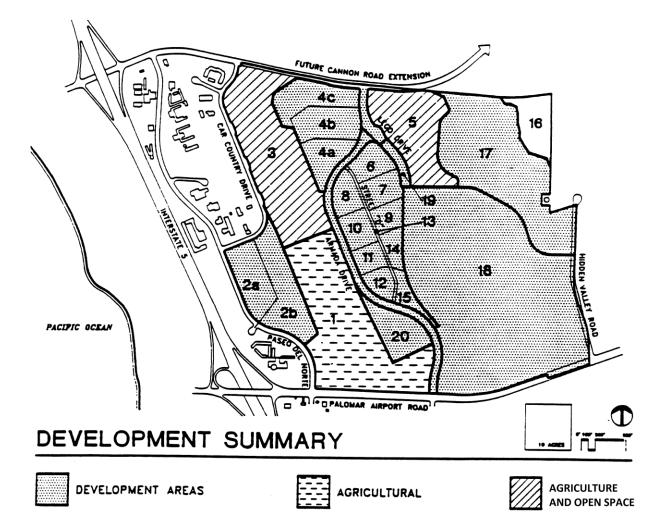
Exhibit 3.3 – Updated Land Use Map X, 1996

## THIS MAP IS NOT IN USE

Map Y - Urban Land Uses

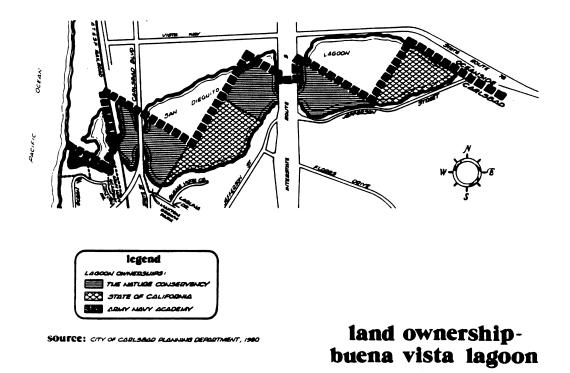


#### Exhibit 4.3 Agricultural Lands



NUMBER	LAND USE	ACRES (NET)	DEVELOPMENT PROGRAM
1	AGRICULTURE	53.42	EXISTING FLOWER FIELDS
2а,ь	SPECIALTY RETAIL	26.65	300.000 SF
3	AGRICULTURE AND OPEN SPACE	45.61	AGRICULTURE AND OPEN SPACE
4a,b,c	G.I.A. VOCATIONAL SCHOOL	28.93	550.000 SF
5	AGRICULTURE AND OPEN SPACE	26.46	AGRICULTURE AND OPEN SPACE
6-12,14-15	RESEARCH & DEV'T	40.01	800.000 SF
13	STREET "D" (PRIVATE)	1.97	
16	OPEN SPACE	10.00	PRESERVE IN NATURAL STATE
17	RESORT	52.80	700 SUITES; 647,000 SF
18	LEGO FAMILY PARK	128.32	425,750 S.F.
19	LEGO DRIVE (PRIVATE)	0.94	
20	COMMUNITY HOTEL & RETAIL	10.48	212,080 SF; 280 ROOMS
	PUBLIC ROADS	21.81	

#### Exhibit 4.5 Lots Bordering Buena Vista Lagoon



#### Exhibit 4.9 Encina Fishing Area

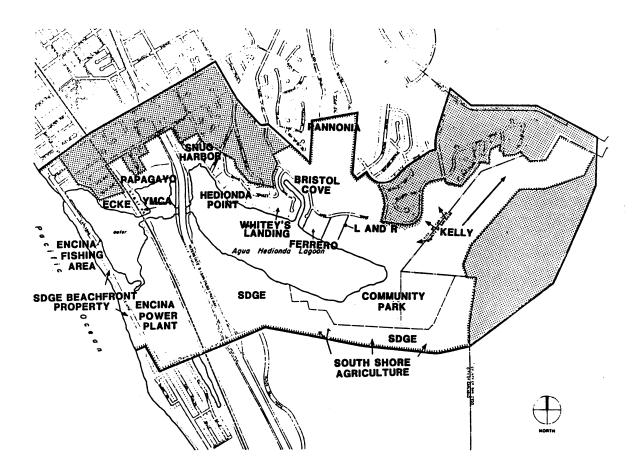
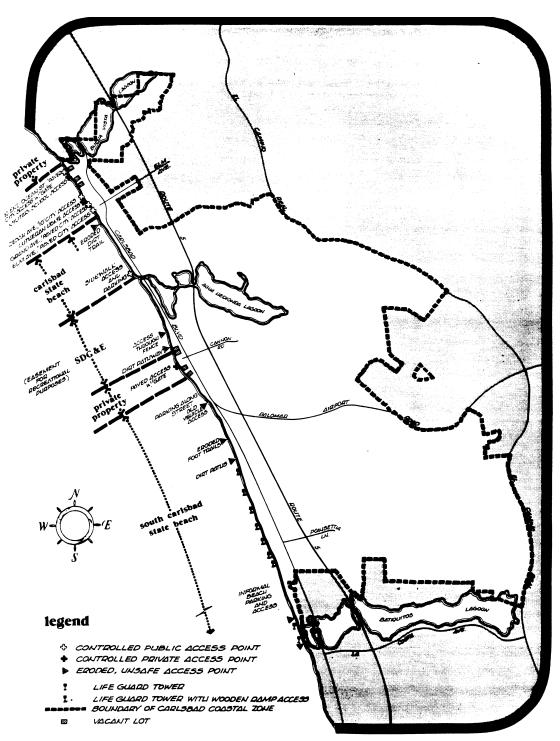


Exhibit 4.10 Access Points



# II-3. West Batiquitos Lagoon/ Sammis Properties Land Use Segment

# Background

#### LOCAL COASTAL PROGRAM AMENDMENT WEST BATIQUITOS LAGOON SEGMENT

This is an amendment to the West Batiquitos Lagoon Local Coastal Program within the City of Carlsbad's Coastal Zone.

The amendment is required due to the change in land use as proposed by the Poinsettia Shores Master Plan which is located within the West Batiquitos Lagoon LCP area. The proposed Poinsettia Shores Master Plan was previously known as the Batiquitos Lagoon Educational Park (BLEP) Master Plan. The BLEP Master Plan was originally approved by the City Council in October of 1985. The BLEP Master Plan was prepared to facilitate the development of a private university with associated research and development facilities. The Master Plan also included a variety of housing types as well as recreational commercial, neighborhood commercial, travel service commercial, time-share units and a hotel with conference facilities.

Since the approval of the BLEP Master Plan, the only development that has occurred is in Planning Area J. There are currently 70 single family homes built within Planning Area J and an additional 5 custom home sites remaining vacant, also in Planning Area J. The remainder of the Master Plan area is currently undeveloped.

The Poinsettia Shores Master Plan proposes to eliminate the university and research and development uses on the east side of the AT&SF railroad right-of-way and develop this area with a variety of residential products in a gated community, except the Planning Areas A-3, A-4 and J shall remain open and ungated. Land uses west of the railroad right-of-way will remain substantially as previously approved.

# A. Land Use Categories

The following are the proposed land use "Planning Areas," each providing a brief description. The "Planning Areas" correspond directly with the planning areas approved with the Poinsettia Shores Master Plan. All development in these planning areas are subject to the provisions of the Poinsettia Shores Master Plan as adopted by the Carlsbad City Council and certified by the California Coastal Commission. No development inconsistent with the Master Plan shall be permitted. The Planning Areas identified below will replace the former planning areas established by the BLEP Master Plan. See the attached map for the location of the Planning Areas described below.

#### 1. PLANNING AREA A-1

Planning Area A-1 is located north of Avenida Encinas near the intersection of Avenida Encinas and Windrose Circle. It has a gross area of 9.8 acres and a net developable area of 8.4 acres. Planning Area A-1 has a land use designation of RM and allows for the development of 41 single family detached residences (plus any density bonus units as provided in the Poinsettia Shores Master Plan).

#### 2. PLANNING AREA A-2

Planning Area A-2 is located south of Avenida Encinas within the interior of the circle formed by Windrose Circle. It has a gross area of 1.5 acres and a net developable area of 11.0 acres. Planning Area A-2 has a land use designation of RM and allows for the development of 50 single-family detached residences (plus any density bonus units as provided in the Poinsettia Shores Master Plan).

#### 3. PLANNING AREA A-3

Planning Area A-3 is located west of Planning Area A-2, east of the railroad right-of-way and adjacent to Avenida Encinas. It has a gross planning area of 10.2 acres and a net developable area of 8.6 acres. Planning Area A-3 has a land use designation of RM and allows for the development of 51 single-family detached residences (plus any density bonus units as provided in the Poinsettia Shores Master Plan).

#### 4. PLANNING AREA A-4

Planning Area A-4 is located south of Planning Area A-3, east of the railroad right-of-way and adjacent to Batiquitos Lagoon. It has a gross planning area of 14.7 acres and a net developable area of 14.7 acres. Planning Area A-4 has a land use designation of RM and allows for the development of 62 single-family detached residences (plus any density bonus units as provided in the Poinsettia Shores Master Plan). Planning Area A-4 is a lagoon blufftop area which is subject to special development standards to address visual impacts to the lagoon.

#### 5. PLANNING AREA B-1

Planning Area B-1 is located north of Avenida Encinas and south of Lakeshore Gardens Mobile Home Park. It has a gross planning area of 20.9 acres and a net developable area of 20.2 acres. Planning Area B-1 has a land use designation of RM and allows for the development of 161 clustered single family detached residences (plus any density bonus units as provided in the Poinsettia Shores Master Plan).

The cluster single-family units are organized in groups of four air space ownership units located on common property owned by the homeowners association. These units will share in common a courtyard and private driveway leading to the individual unit garage, front yard area and the area fronting the adjacent street(s). Outdoor private use areas will also be provided for each home, within the common property.

This product type provides many of the amenities found in standard single-family residential design including: no common walls between units, private rear yards, garages, and increased privacy. The shared common property and shared driveway allow for clustered placement of the units around a central driveway/courtyard. This effectively reduces the number of units requiring direct street frontage and provides additional spacing between units across the drive. This results in a street scene which exhibits only two units in a row spaced ten feet apart in contrast to standard design practice under the Planned Development Ordinance which allows an unlimited number of units spaced ten feet apart with certain design criteria for single story elements.

#### 6. PLANNING AREA B-2

Planning Area B-2 is located south of and adjacent to Windrose Circle in the interior of Navigator Circle. Planning Area B-2 has a gross area of 2.9 acres with a net developable area of 2.6 acres. This Planning Area has a land use designation of RM and allows for the development of 16 clustered single-family detached homes on common lots (plus any density bonus units as provided in the Poinsettia Shores Master Plan). The cluster single-family product is discussed above under Planning Area B-1.

#### 7. PLANNING AREA C

Planning Area C is located immediately east of Navigator Circle, to the northeast of the previously developed single-family homes of Planning Area J and immediately west of I-5. Planning Area C has a gross area of 11.2 acres and a net developable area of 9.6 acres. Planning Area C has a land use designation of RM and allows for the development of 70 multi-family dwelling units (plus any density bonus units as provided in the Poinsettia Shores Master Plan). These may include carriage-type units with garage space below portions of the living area in each unit, located on property owned in common.

#### 8. PLANNING AREA D

Planning Area D is located immediately east of the AT&SF Railway right-of-way to the south of Lakeshore Gardens Mobile Home Park. Planning Area D has a gross area of 4.4 acres and a net developable area of 4.0 acres. Planning Area D is designated as the Master Plan's affordable housing site, unless an offsite location is designated through an Affordable Housing Agreement between the property owner and the City per the provisions of Chapter VII of this Master Plan.

The Poinsettia Shores Master Plan requires that 90 affordable housing units be provided either on-site within Village D or offsite as indicated in Chapter VII of the Master Plan.

#### 9. PLANNING AREA E

Planning Area E is located east of and adjacent to the AT&SF Railway right-of-way and north of and adjacent to Avenida Encinas. Planning Area E has a gross area of 0.9 acres and a net developable area of 0.5 acres; it has a land use designation of RM. This Planning Area is intended to provide recreational vehicle storage for the Poinsettia Shores Master Plan residents.

Per the requirements of the Planned Development Ordinance, 20 square feet per unit of recreational vehicle storage space shall be provided for all units. The Poinsettia Shores Master Plan allows for 451 market rate dwelling units, plus an additional 2 market rate units with the proposed density bonus for a total of 474 market rate units. The 90 affordable housing units are not included in this total since the residents of these units would be less likely to own luxury recreation vehicles. Therefore, the total requirement for the Master Plan is 9,840 square feet of recreational vehicle parking ( $20 \times 474 = 9,480$ ). The proposed RV site is .5 net developable acres or 21,780 square feet in size. This will more than satisfy the required minimum.

This RV storage area shall be operated and maintained by the Poinsettia Shores Master Homeowners' Association. Recreational vehicle storage shall be available by use of a paved access road prior to issuance of the first Certificate of Occupancy for any residential unit in the Master Plan. If there is space available within the RV storage area, nonresidents of the Master Plan may be allowed to store their

recreational vehicles in this area. The fees charged to these nonresidents shall be used to pay for the maintenance of the RV storage area. As the Poinsettia Shores Master Plan is developed, residents of the Master Plan area shall have priority over nonresidents for storage space within the Recreational Vehicle storage area.

#### 10. PLANNING AREA F

Planning Area F is located at the far northwest corner of the Master Plan area west of the AT&SF Railway right-of-way. This Planning Area has a gross area of 11 acres and a net developable area of 10.7 acres.

Planning Area F carries a Non-Residential Reserve (NRR) General Plan designation. Planning Area F is an "unplanned" area, for which land uses will be determined at a later date when more specific planning is carried out for areas west of the railroad right-of-way. A future Major Master Plan Amendment will be required prior to further development approvals for Planning Area F, and shall include an LCP Amendment with associated environmental review, if determined necessary.

The intent of the NRR designation is not to limit the range of potential future uses entirely to nonresidential, however, since the City's current general plan does not contain an "unplanned" designation, NRR was determined to be appropriate at this time. In the future, if the Local Coastal Program Amendment has not been processed, and the City develops an "unplanned" General Plan designation, then this site would likely be redesignated as "unplanned." Future uses could include, but are not limited to: commercial, residential, office, and other uses, subject to future review and approval.

As part of any future planning effort, the City and Developer must consider and document the need for the provision of lower cost visitor accommodations or recreational facilities (i.e. public park) on the west side of the railroad.

#### 11. PLANNING AREA G

Planning Area G is located west of the AT&SF Railway right-of-way, east of Carlsbad Boulevard, north of Planning Area H and south of the Avenida Encinas extension. Planning Area G has a gross area of 8.4 acres and net developable area of 7.8 acres.

Planning Area G has a land use designation of TS/C. All development in Planning Area G shall conform to the standards of the C-T zone of the Carlsbad Municipal Code, Chapter 21.29.

Hotel units will be managed and maintained by a hotel management group. This area also allows for hotel units which are also permitted to be designed as vacation time share units provided that a subdivision map is recorded and the time share is processed under Section 21.42.010 of the Carlsbad Municipal Code. Up to 220 hotel or vacation time share units shall be allowable within this Planning Area. Each unit shall have the option to be designed with full kitchen facilities. These units may be sold or leased on a daily or weekly basis. In this event the facilities shall be maintained and managed by an independent management entity which may or may not be affiliated with the hotel management group.

This Planning Area provides tourist-commercial services and, in particular, the hotel and conference center. Uses within this area shall be primarily directed toward the needs of tourists visiting the hotel, conference center and local scenic and recreation areas.

In addition to the hotel/time share units described above, this Planning Area permits, but is not limited to the following uses: restaurants, bakeries, convenience retail, barber and beauty shops, book and stationery stores, dry cleaning, laundry service for hotel, florist shops, small specialty grocery stores, novelty and/or souvenir stores, travel agencies, confectionery stores and jewelry stores. Other similar uses are also allowed upon approval of the Director of Planning.

A maximum of 220 hotel and/or time share units, private recreation facilities in conjunction with the hotel and/or time share related uses as well as 58,600 square feet of commercial area.

A maximum of 58,600 square feet of tourist commercial floor area is permitted.

# 12. PLANNING AREA H

Planning Area H is located immediately east of Carlsbad Boulevard between the hotel to the north and an open space area to the south. This Planning Area has a gross area of 3.7 acres and a net developable area of 3.7 acres. Planning Area H is a lagoon blufftop area with a land use designation of TS/C. This Planning Area is subject to special development standards which address visual impacts to the lagoon.

Planning Area H will include a hotel and conference center with recreational facilities, administrative offices, banquet facilities and accessory retail uses as approved by the Planning Director. All development in Planning Area H shall conform to the standards of the C-T zone of the Carlsbad Municipal Code, Chapter 21.29.

Permitted uses within Planning Area H are those commonly found with full service hotel facilities to include, but not limited to, a conference center, swimming pool, tennis courts, health club, dining facilities, and accessory retail uses provided for the convenience of hotel guests when located within the hotel structure(s).

A maximum of a 150 executive suite hotel, a maximum of five tennis courts and a maximum of 120,000 square feet of commercial area which includes a 25,000 conference center is allowed within this Planning Area.

# 13. PLANNING AREA I

Open Space Area I is located north of Batiquitos Lagoon, west of the AT&SF Railway right-of-way and east of Carlsbad Boulevard at the southwest corner of the Master Plan area. Planning Area I has a gross area of 11.9 acres. Planning Area I has a land use designation of OS.

Land within this planning area has been conveyed to the State Lands Commission as a requirement of the BLEP Master Plan and approved Coastal Development Permit. The area is subject to the Batiquitos Lagoon Enhancement Plan and any activities in this area shall be consistent with the approved enhancement plan. No activities contrary to that plan shall be allowed. A desilting basin may be constructed in the northwest portion of Open Space Area I. The proposed desiltation basin site is outside the Batiquitos Lagoon Enhancement Plan's implementation area. The City has reviewed a feasible design for the basin and storm drain in the review of the former Batiquitos Lagoon Educational Park (BLEP) project. In addition, the specific implementation design of the Enhancement Plan has accounted for the location of this desiltation basin.

## 14. PLANNING AREA J

Planning Area J is located north of Batiquitos Lagoon in the eastern portion of the Poinsettia Shores Master Plan area. Planning Area J is the only portion of the Master Plan area that has been developed. There are currently 70 homes built with five lots remaining to be developed. Planning Area J has a gross area of 1.8 acres.

This planning area has a land use designation of RM and allows for the development of 75 single-family detached units of which 70 units have already been built.

#### 15. PLANNING AREA K

Planning Area K is located north of Batiquitos Lagoon, east of the AT&SF Railway right-of-way and West of I-5. Planning Area K has a gross area of 18. acres. This planning area has a land use designation of OS.

Land within this planning area has been conveyed to the State Lands Commission as a requirement of the BLEP Master Plan and approved Coastal Development Permit. The area is subject to the Batiquitos Lagoon Enhancement Plan and any activities in this area shall be consistent with the approved enhancement plan. No activities contrary to that plan shall be allowed.

#### 16. PLANNING AREA L

Planning Area L is located north of Batiquitos Lagoon and Planning Area K and separating Planning Areas A-4 from Planning Area J. Planning Area L has a gross area of 4.6 acres. This planning area has a land use designation of O-S.

Land within this planning area has been conveyed to the State Lands Commission as a requirement of the BLEP Master Plan and approved Coastal Development Permit. The area is subject to the Batiquitos Lagoon Enhancement Plan and any activities in this area shall be consistent with the approved enhancement plan. No activities contrary to that plan shall be allowed.

#### 17. PLANNING AREA M

Planning Area M has a land use designation of O-S. This area shall be developed as a private Community Recreation Center and will be located adjacent to Avenida Encinas between Planning Areas A-1 and B-1. The Recreational Facility Center has a gross acreage of 2 acres and a net acreage of 2 acres.

This facility will be available to all homeowners within the Poinsettia Shores Master Plan area, except as outlined in the Poinsettia Shores Master Plan within the development standards of Planning Area M.

THE ABOVE LAND USE CATEGORIES REFLECT THE PLANNING AREAS WITHIN THE POINSETTIA SHORES MASTER PLAN -- THIS LCP AMENDMENT INCLUDES ADDITIONAL AREA TO THAT OF THE POINSETTIA SHORES MASTER PLAN. THE FOLLOWING LAND USE CATEGORY COVERS THOSE AREAS OUTSIDE THE POINSETTIA SHORES MASTER PLAN, BUT WITHIN THIS AMENDMENT.

### 18. WEST BATIQUITOS LAGOON

Public Resources Code Section 30233(c) identifies Batiquitos Lagoon as one of 19 priority wetlands and limits the types of uses and activity that may occur there. This area is Open Space (O-S) in order to preserve the function of the lagoon and the immediately adjacent uplands as a viable wetland ecosystem and habitat for resident and migratory wildlife. Uses shall be limited to activities related to habitat enhancement, educational and scientific nature study, passive recreation which will have no significant adverse impacts on habitat values, and aquaculture having no significant adverse effect on natural processes or scenic quality.

# B. Agricultural Lands

(approximately 100 acres originally identified as non-prime, of which 60 remain)

Non-prime agricultural lands identified during the review of the Batiquitos Lagoon Educational Park Plan are shown on Map C. Of the original 100 acres, 60 acres remain undeveloped. Forty acres have been converted to urban uses in accordance with the provisions of the West Batiquitos Lagoon/Sammis Properties Local Coastal Program and the Batiquitos Lagoon Educational Park Master Plan. An agricultural conversion mitigation fee of \$5,000/acre was set by the California Coastal Commission with approval of the project. At the same time, the State Coastal Commission agreed to accept a bond and recorded deed restriction securing the balance of payment due for conversion of the remaining 60 acres of agricultural land. In September of 1986, \$200,000 was paid by the property owner to the State Coastal Conservancy for conversion of 40 acres to urban uses in accordance with the project conditions.

The remaining 60 acres of land may be converted to urban uses as specified in this plan and the Poinsettia Shores Master Plan, upon the payment of an agricultural conversion mitigation fee. This fee implements Public Resources Code Section 30171.5. Unconverted agricultural land may be used for purposes specified in the Carlsbad E-A zone, Carlsbad Municipal Code, 21.07, or the Coastal Agricultural zone if adopted pursuant to the "Mello II" segment of the Carlsbad LCP as amended.

#### Agricultural Conversion Mitigation Fee:

Conversion of non-prime agricultural lands shall be permitted upon payment of an agricultural conversion fee which shall mitigate the loss of agricultural resources by preserving or enhancing other important coastal resources. The amount of the fee shall be determined by the City Council at the time it considers the proposal for development and shall reflect the per acre cost of preserving prime agricultural land pursuant to Option 1 of the "Mello II" portion of the Carlsbad LCP, as amended, but shall not be less than \$5,000 nor more than \$10,000 per acre. All mitigation fees collected under this section shall be deposited in the State Coastal Conservancy Fund and shall be expended by the State Coastal Conservancy in the following order of priority:

- 1. Restoration of natural resources and wildlife habitat in Batiquitos Lagoon;
- 2. Development of an interpretive center at Buena Vista Lagoon;
- 3. Restoration of beaches managed for public use in the coastal zone in the City of Carlsbad;

- 4. Purchase of agricultural lands for continued agricultural production within the Carlsbad Coastal Zone as determined by the Carlsbad City Council;
- 5. Agricultural improvements which will aid in continuation of agricultural production within the Carlsbad Coastal Zone, as determined by the Carlsbad City Council.
- **<u>NOTE:</u>** The fee for the remaining 60 acres of non-prime agricultural land within the Poinsettia Shores Master Plan was set with the approval of the Batiquitos Lagoon Educational Park Master Plan at \$5,000 per acre.

# C. Grading and Erosion Control

- a. Because the area is located close to environmentally sensitive habitats, all development must include mitigation measures for the control of urban runoff flow rates and velocities, urban pollutants, erosion and sedimentation in accordance with the requirements of the City's Grading Ordinance, Storm Water Ordinance, Standard Urban Storm Water Mitigation Plan (SUSMP), City of Carlsbad Drainage Master Plan, and the following additional requirements. The SUSMP, dated April 2003 and as amended, and the City of Carlsbad Drainage Master Plan are hereby incorporated in the LCP by reference. Development must comply with the requirements of the Jurisdictional Urban Runoff Management Program (JURMP) and the San Diego County Hydrology Manual to the extent that these requirements are not inconsistent with any policies of the LCP.
- b. Drainage and runoff shall be controlled so as not to exceed the capacity of the downstream drainage facilities or to produce erosive velocities and appropriate measures shall be taken on and/or off the site to prevent the siltation of the Batiquitos Lagoon and other environmentally sensitive areas.
- c. All graded areas shall be hydroseeded prior to October 1st with either temporary or permanent materials. Landscaping shall be maintained and replanted if not established by December 1st.
- d. Grading plans shall indicate staking or fencing of open space areas during construction and shall specifically prohibit running or parking earth-moving equipment, stockpiling or earthwork material, or other disturbances within the open space areas.
- e. Any necessary temporary or permanent erosion control devices required for the development of a specific planning area, such as desilting basins, shall be developed and installed prior to any on, or off, site grading activities within the specific planning area requiring the mitigation, or, concurrent with the grading, provided all devices required for that planning area are installed and operating prior to October 1st, and installation is assured through bonding or other acceptable means.
- f. The developer must provide for the long-term maintenance of drainage improvements and erosion control devices.
- g. Prior to making land use decisions, the City shall utilize methods available to estimate increases in pollutant loads and flows resulting from proposed future development. The City shall require developments to incorporate structural and non-structural best management practices (BMPs) to mitigate the projected increases in pollutant loads and minimize any increases in peak runoff rate.

- h. Water pollution prevention methods shall be implemented to the maximum extent practicable, and supplemented by pollutant source controls and treatment. Small collection strategies located at, or as close as possible to, the source (i.e., the point where water initially meets the ground) to minimize the transport of urban runoff and pollutants offsite and into a municipal separate storm sewer system (MS4) shall be utilized.
- i. Post-development runoff from a site shall not contain pollutant loads which cause or contribute to an exceedance of receiving water quality objectives or which have not been reduced to the maximum extent practicable.
- j. Development projects should be designed to comply with the following site design principles:
  - 1. Protect slopes and channels to decrease the potential for slopes and/or channels from eroding and impacting storm water runoff.
  - 2. To the extent practicable, cluster development on the least environmentally sensitive portions of a site while leaving the remaining land in a natural undisturbed condition.
  - 3. Preserve, and where possible, create or restore areas that provide important water quality benefits, such as riparian corridors, wetlands and buffer zones. Land acquisition of such areas shall be encouraged.
  - 4. Provide development-free buffer zones for natural water bodies.
  - 5. Minimize the amount of impervious surfaces and directly connected impervious surfaces in areas of new development and redevelopment.
  - 6. Where feasible implement site design/landscape features to slow runoff and maximize on-site infiltration of runoff.
  - 7. Properly design outdoor material storage areas (including the use of roof or awning covers) to minimize the opportunity for toxic compounds, oil and grease, heavy metals, nutrients, suspended solids and other pollutants from entering the storm water conveyance system.
  - 8. Incorporate roof or awning covers over trash storage areas to prevent off-site transport of trash and other pollutants from entering the storm water conveyance system.
  - 9. Limit disturbances of natural water bodies and natural drainage systems caused by development including roads, highways and bridges.
  - 10. Design streets and circulation systems to reduce pollutants associated with vehicles and traffic resulting from development.
- k. Priority projects identified in the SUSMP will incorporate structural BMPs and submit a Water Quality Technical Report as specified in the NPDES permit and in the SUSMP.

- 1. Structural BMPs used to meet SUSMP requirements for priority projects shall be based on the California Stormwater Quality Association (CASQA) Stormwater Best Management Practice (BMP) Handbook, dated January 2003 or the current version of that publication, and designed to meet, infiltrate, filter or treat the runoff produced from each storm event up to and including the 85th percentile 24-hour storm event.
- Priority projects will include projects increasing impervious area by more than 2,500 square feet or by more than 10% of existing impervious area, that are in, adjacent to or drain directly to Environmentally Sensitive Areas (ESA), identified in the City of Carlsbad Standard Urban Storm Water Mitigation Plan (SUSMP) dated April 2003, using the definitions of "adjacent to" and draining directly to" that are found in the SUSMP.
- n. The City shall include requirements in all coastal development permit approvals to inspect and maintain required BMPs for the life of the project.
- o. The City will encourage and support public outreach and education regarding the potential water quality impacts of development.
- p. Development shall minimize land disturbance activities during construction (e.g., clearing, grading and cut-and-fill), especially in erosive areas (including steep slopes, unstable areas and erosive soils), to minimize impacts on water quality of excessive erosion and sedimentation. Development shall incorporate soil stabilization BMPs on disturbed areas as soon as feasible.
- q. Projects within 200 feet of the Pacific Ocean shall be dealt with as "Projects Discharging to Receiving Waters within Environmentally Sensitive Areas" as defined in Appendix I of the SUSMP, including being treated as a priority project if they create more than 2,500 square feet of impermeable surface or increase the impermeable surface on the property by more than 10%.
- r. Although residential developments of less than 10 units, including single family residences, are generally exempt from the SUSMP priority project requirements, they shall meet those requirements, including achievement of the numerical sizing standard, if they are in, within 200 feet of, or discharging directly to an ESA, including the Pacific Ocean; or shall provide a written report signed by a licensed civil engineer showing that as the project is designed they are mitigating polluted runoff, including dry weather nuisance flows, to the maximum extent practicable.
- s. Detached residential homes shall be required to use efficient irrigation systems and landscape designs or other methods to minimize or eliminate dry weather flow, if they are within 200 feet of an ESA, coastal bluffs or rocky intertidal areas.
- t. The following minor revisions may occur to the Carlsbad SUSMP Storm Water Standards dated April 2003 without an LCP amendment:
  - a. Addition of new Best Management Practices (BMPs) found to be more protective of water quality than current BMPs or removal of BMPs found to be ineffective. (This does not include removal of BMPs or categories of BMPs on the basis that the City finds them to be infeasible or impractical.)
  - b. Addition of new development categories as Priority Projects.

- c. Addition of new coastal waters to the map of Environmentally Sensitive Areas.
- d. Reductions in the area of impervious surfaces used to designate a specific category of Priority Projects.
- u. Any minor changes made pursuant to the above list shall be accompanied by a finding that the changes will improve and better protect coastal water quality. The City Engineer or Planning Director shall notify the Executive Director in writing of any of the above listed changes. For any changes not included in the above list, the City shall contact the Executive Director to determine whether an LCP amendment is necessary, and if necessary, shall subsequently apply for an LPC amendment for the changes.
  - **NOTE:** The Poinsettia Shores Master Plan provides additional specific standards which relate to grading see standards for individual planning areas and the Master Plan Grading and Earthwork Chapter.

# D. Landscaping

In order to guard against introduction of any species which are inherently noxious to, or incompatible with, the adjacent lagoon habitat, drought tolerant plants and native vegetation shall be used to the maximum extent feasible.

Landscaping adjacent to structures should provide an effective screen of urban development.

**NOTE:** The Poinsettia Shores Master Plan provides additional specific standards which relate to landscaping - see standards for individual planning areas and the Master Plan Theme Elements Chapter.

# E. Environmentally Sensitive Habitats

The environmentally sensitive habitats located on the affected area (i.e., wetlands and bluff slopes) shall be preserved as open space.

These sensitive areas are protected from any significant disruption through fee dedication of wetland areas and recordation of open space easements. The dedication of the designated wetland areas has been completed and accepted by the California Coastal Conservancy. Recordation of several open space easements has occurred with the existing development along the blufftop in the area identified as Planning Area J. Recordation of additional open space easements along the bluff and railroad right-of-way shall occur upon recordation of the final maps for Planning Areas A-3 and A-4, G and H. Furthermore, development on the blufftops shall maintain setbacks as identified in the Poinsettia Shore Master Plan from the bluff edges to prevent possible impacts on adjacent environmentally sensitive habitats. No grading or manufactured slopes associated with the adjacent private residential developments shall occur within the public open space and setback areas.

Any future restoration, enhancement and preservation of Batiquitos Lagoon shall be consistent with a Batiquitos Lagoon Enhancement Plan. The Batiquitos Lagoon Enhancement Plan has been adopted by the City of Carlsbad and certified by the California Coastal Commission. This plan is currently included as an attachment to the Carlsbad Local Coastal Program. Any other lagoon enhancement plans must also be approved by the City of Carlsbad and certified by the Carlsbad And certified by the California Coastal Commission in conformance with the California Coastal Act.

# F. **Public Access**

A pedestrian walkway shall be provided along the western portion of areas G and H from approximately Avenida Encinas on the north to the San Marcos Creek Bridge on the south. The walkway shall be permanently open to use by the public.

Lagoon accessways, blufftop accessways or equivalent overlook areas, and a bike path/pedestrian walkway, shall be provided if agricultural land on the north shore of Batiquitos Lagoon is developed. Each planning area containing a segment of the trail shall be conditioned to require construction and maintenance of that portion of the trail within the planning area, unless otherwise specified in the Batiquitos Lagoon Enhancement Plan. Each planning area containing a segment of the trail shall be conditioned to construct its trail segment prior to issuance of any building permits for that planning area. Such accessways shall be preserved for public use by requiring irrevocable offers of dedication of those areas as a condition of development and, prior to the issuance of any building permits for those planning areas, the trail dedications shall be accepted by the City of Carlsbad if the City agrees and it adopts a Citywide Trails Program that includes provisions for maintenance and liability. Otherwise, prior to the issuance of any building permits, the obligation for acceptance, construction, maintenance, and liability shall be the responsibility of another agency designated by the City or the responsibility of the Homeowners Association. Upon acceptance of the dedication, including maintenance and liability responsibilities, and completion of the trail improvements, the trail shall be open for public use. The accessways shall not adversely impact environmentally sensitive habitats.

A Trail Construction Plan shall be provided for all planning areas containing public trails. The public trails alignment shall be as shown on the attached exhibit. The plan shall indicate that all trail alignments will be atop of the lagoon or railroad slopes and shall be constructed in the least environmentally-damaging manner. The public trail shall be a minimum width of ten feet measured inland from the top of the bluff edge or railroad embankment. The trail improvements shall include a minimum 5 foot wide improved accessway, fencing, trash receptacles and interpretive signage. In addition to the existing trailhead at Windrose Circle, two additional trailheads shall be provided: one at the southwest corner of Planning Area A-4 adjacent to the railroad right-of-way and one at the northwest corner of Planning Area A-3, adjacent to Avenida Encinas. These trailheads shall include appropriate directional signage and identification. The plan shall also include construction specifications, maintenance standards, and specify what party(ies) shall assume maintenance and liability responsibilities.

The public facilities and improvements specified by the Poinsettia Shores Master Plan shall be provided by the developer - see the Public Facilities and Open Space Chapters of the Master Plan.

# G. Archaeology

A program of preservation and/or impact mitigation regarding archaeological sites located on the affected area shall be completed prior to any development.

# H. State Lands Commission Review

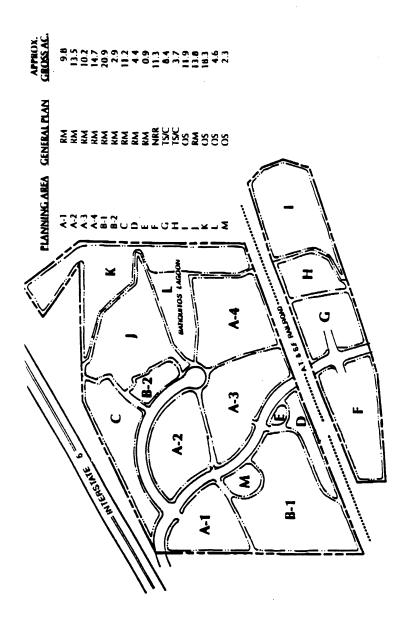
Prior to issuance of a coastal development permit, the permittee shall obtain a written determination from the State Lands Commission that:

- 1. No State Lands are involved in the development, or
- 2. State Lands are involved in the development and all permits required by the State Lands Commission have been obtained, or
- 3. State Lands may be involved in the development, but pending a final determination an agreement has been made with the State Lands Commission for the project to proceed without prejudice to that determination.

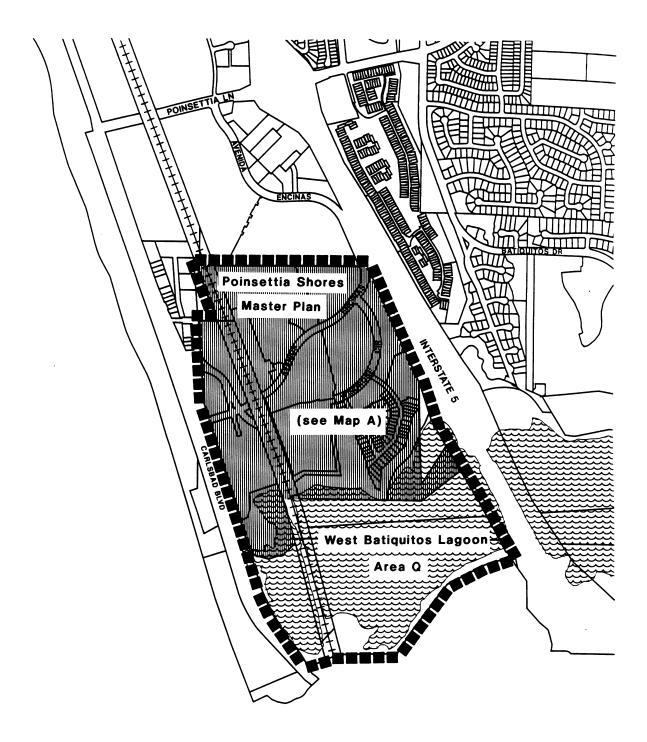
# I. Master Plan Approval

The Poinsettia Shores Master Plan as adopted by the Carlsbad City Council Ordinance No. NS-266 and certified by the California Coastal Commission is approved as the Implementing Ordinance for this Local Coastal Land Use Plan. Upon final certification by the California Coastal Commission, this portion of the Carlsbad Local Coastal Program shall be deemed certified.

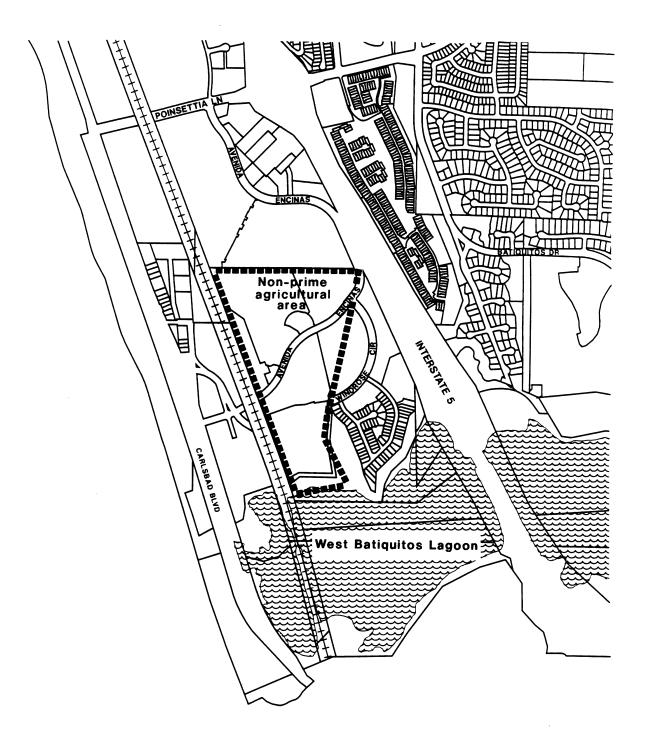
Map A: Poinsettia Shores Master Plan



# Map B: LCP Amendment Boundary



Map C:



# II-4. East Batiquitos Lagoon/ Hunt Properties Segment

# A. Background

This Local Coastal Program creates a new segment of the Carlsbad Local Coastal Program by addressing the properties within the City of Carlsbad's coastal zone - outside the Mello I and Mello II areas. The subject geographical area is east of I-5 and generally includes the north shore of the Batiquitos Lagoon, Batiquitos Lagoon, and Green Valley. The area was, prior to annexation into the City of Carlsbad in 1984, part of the San Dieguito LCP. This segment was certified in 1985.

# B. Land Use Policies

# 1. LAND USE CATEGORIES

Sub-areas (see map in back of document)

(1) North Shore Batiquitos Lagoon (outside the wetland boundary).

All non-agricultural land use and development is subject to the provisions of the Pacific Rim Master Plan as adopted by Carlsbad City Council and as approved or modified by the California Coastal Commission. No development inconsistent with the Master Plan shall be permitted. To the extent that there are inconsistencies between the Master Plan and this LCP the most restrictive requirements shall prevail.

It is understood that Sub-Area No. 1 is part of a larger holding on the north shore owned by Hunt Properties or its successors in interest. These other contiguous properties are included in the Mello I and Mello II segments of the Carlsbad LCP. All contiguous north shore properties including the lagoon which are owned by Hunt Properties or its successors shall be the subject of a single master plan.

(a) Land Uses Permitted Pursuant to a Master Plan

Unless otherwise noted herein, uses permitted by the Master Plan shall be consistent with those allowed by the Carlsbad General Plan as adopted as of March 1, 1988. In general, the Master Plan and Carlsbad General Plan allow for a combination of residential, commercial, and open space uses. Specifically, the uses shall be as follows:

- 1) Residential the Mesa (Planning Area 30) shall be designated Residential Medium Density (RM 4-8 du/ac) but constraints to development permit a maximum of 135 du. All other residential areas subject to this LCP segment are designated Residential Low-Medium density (RLM 0-4 du/ac).
- 2) Commercial Portions of Planning Areas 10 and 11 that are subject to this plan are designated Recreation Commercial (RC). In addition to the uses permitted under this designation, other uses may include restaurants.

3) Open Space - Portions of Planning Area 1, 1A, and 1B are designated Open Space (OS). In addition to uses permitted under this designation, other uses may include public and/or private golf course plus accessory uses such as clubhouse facilities. Uses in this open space area shall be designated so that there will be no significant adverse impacts on environmentally sensitive habitats. Also designated for open space is the lagoon wetland and a buffer (transition habitat Planning Areas 31A and 31B). The only uses allowed within the wetland shall be consistent with Section 30233 (Public Resources Code - See discussion in Policy C-1 below). The only uses allowed within the wetland buffer is lateral public access trail system, including signing and fencing as required consistent with the Batiquitos Lagoon Enhancement Plan prepared by the California Coastal Conservancy and/or as approved by the Coastal Commission in Coastal Development Permit No. 6-87-680. The trail shall be designed so as to, maintain and preserve sensitive wetland areas from disturbance, encroachment, human or domestic pet interference.

# (2) Batiquitos Lagoon

The lagoon wetland area as determined by California Department of Fish and Game (CDFG) and the U.S. Fish and Wildlife Service (FWS) is designated Open Space (OS) with a Special Treatment Area Overlay. The general boundaries are shown on Exhibit \_\_\_\_\_. The precise wetland boundaries as determined by the above agencies are depicted on a map on file in the Carlsbad Planning Department.

(3) Green Valley (approximately 280 acres)

The area south of La Costa Avenue and west of El Camino Real is designated for a combination of uses as follows:

- (a) Riparian corridor of Encinitas Creek (approximately 40 acres) designated Open Space (OS) with a Special Treatment Overlay.
  - 1) Steep Slopes Slopes 40% or greater are designated Open Space (OS) and constrained from development. Slopes 25% to 40% may also be constrained from development. (See Grading Section.)
- (b) Upland (approximately 240 acres) is designated for a combination of Residential (Medium High Density RMH 9-15 du/ac), Commercial (C), and Office (O) uses. The maximum height of new development shall be limited to 35 feet consistent with the Carlsbad Municipal Code. Additionally, the intensity of development shall be compatible with the currently planned road capacities of La Costa Avenue and El Camino Real. Approval of these land uses shall not be considered precedent for increasing the road capacity of these two corridors. Development of the entire 280 acres of Green Valley shall be pursuant to a Master Plan which is consistent with the uses allowed by the Carlsbad General Plan adopted as of March 1, 1988.

# 2. AGRICULTURE/PLANNED DEVELOPMENT

Prior to the approval (by Carlsbad and the Coastal Commission or its successor) of a master plan for either Sub-area No. 1 (Northshore) or Sub-area No. 3 (Green Valley) the uses permitted on either Sub-area shall be consistent with those allowed by the Mello II LCP Segment Policy 2-1C (Permitted Uses on Agricultural Lands). Conversion of these non-prime agricultural lands to urban uses pursuant to the approved master plan(s) shall be consistent with the Coastal Act Section 30171.5 (Public Resources Code) which requires a mitigation fee.

Development pursuant to the approved master plan(s) shall be consistent with the provisions of the Carlsbad Planned Community Zone with the additional requirement that all development as defined by the Coastal Act shall require approval of a Coastal Development Permit.

# 3. ENVIRONMENTALLY SENSITIVE HABITATS

The environmentally sensitive habitats (wetlands, riparian areas, and areas greater than 25% slope) shall be preserved as open space with the following additional requirements:

- (1) Batiquitos Lagoon Special Treatment Overlay The wetlands as defined and determined by CDFG and FWS shall be constrained from development. Pursuant to Section 30233(C) (Public Resources Code) any alteration of the wetlands shall be limited to minor incidental public facilities, restorative measures, and nature studies. Furthermore, any alteration of the wetlands must be approved by the City of Carlsbad and the Coastal Commission. The latter because it will retain Coastal Development Permit jurisdiction. In addition, any wetland alteration will require federal approval through an Army Corps of Engineers (COE) permit.
- (2) Wetlands Buffer The lagoon Special Treatment Overlay shall include a buffer area outside the wetlands boundary as mapped by CDFG and FWS. The buffer shall be of sufficient width (minimum 100 feet unless approved by the Coastal Commission or its successor as part of a Coastal Development Permit) so as to provide a transition habitat as well as provide a protective area to reduce possible disruptive impacts to the lagoon's wildlife and habitats. No development shall occur within the wetlands buffer except for the lateral public access trail described in Policy A1C above.
- (3) Green Valley Riparian Corridor The riparian corridor (approximately 40 acres) shall be constrained from all development. In addition, a 50 foot wide buffer area shall be preserved in open space upland of the boundaries of the riparian corridor. Unless otherwise specified herein, development within the buffer area shall be limited to the construction of a pedestrian path with fencing and other improvements deemed necessary to protect the riparian habitat in the upper (upland) half of the buffer area. Any alteration of the riparian corridor shall be limited to the following and shall require Carlsbad approval, a Coastal Development Permit, Stream Alteration Agreement, and COEP permit:
  - (a) Access A maximum of two (2) crossings shall be permitted to provide access to the developable portions of Green Valley. The access crossings shall be designed to minimize adverse impacts to the habitat value of the riparian corridor and shall be mitigated by the creation of and maintenance of new riparian habitat at a ratio of 3 square

feet of new riparian area for each 1 square foot of disturbance associated with construction of the accessways. All mitigation required shall be located onsite and contiguous with the existing riparian corridor.

- (b) Flood and sediment control projects shall be allowed adjacent to the riparian corridor provided such projects do not involve any removal of riparian habitat or diversion of non-flood water flows upon which the habitat is dependent provided there are no less environmentally damaging feasible alternatives and/or public health, safety, and welfare or protection of the lagoon is found to be a mutually exclusive higher priority.
- (4) Steep Slopes Slopes 40% or greater shall be constrained from development. Slopes 25% to 40% may be constrained from development. (See Grading and Erosion Control below.)

The above environmentally sensitive areas shall be protected from any significant disruptive impacts through fee dedication of the wetlands and recordation of open space easements over the lagoon buffer and riparian corridor and recordation of open space deed restrictions over the riparian corridor buffer and constrained steep slopes. For the wetlands of Batiquitos Lagoon and the upland 100 foot wide buffer area and designated steep slope areas constrained from development north of the lagoon, recordation of such open space easements and recordation of open space deed restrictions shall be required as conditions of approval of the Pacific Rim Master Plan. For the environmentally sensitive areas of Green Valley, recordation of an open space easement over the riparian corridor and recordations of open space deed restrictions of approval of the riparian buffer area and steep slope areas constrained from development shall be required as conditions of development at the time of review of the required Master Plan for the area under the coastal development permit process.

# 4. GRADING, DRAINAGE AND EROSION CONTROL

- (1) Batiquitos Lagoon is the primary coastal resource within the subject area and warrants stringent controls on upstream development activities. Downstream impacts of possible erosion and sedimentation due to development must be limited to insignificant levels. Many slope areas on the property contain sensitive vegetation and support a variety of wildlife species. Slope areas also pose possible geologic hazards and require close development review.
- (2) Any development proposal that affects slopes 25% inclination or greater, shall be required to prepare a slope map and analysis for the affected slopes. The slope mapping and analysis shall be prepared during the CEQA environmental review on a project-by-project as is and shall be required as a condition of a coastal development permit.
- (3) Under the Master Plan requirements, any development shall conform to the following additional standards:
  - (a) For those slopes mapped as possessing endangered plant/animal species and/or Coastal Sage Scrub and Chaparral plant communities, the following shall apply:
    - 1) Slopes of 25% grade and over shall be preserved in their natural state, unless the application of this policy would preclude any reasonable use of the property in which case an encroachment not to exceed 10% of the steep slope area over 25% grade may be permitted. For existing legal parcels, with 25% grade, any such

encroachment shall be limited so that at no time is more than 20% of the entire parcel (including areas under 25% slope) permitted to be disturbed from its natural state. This policy shall not apply to the construction of roads of the City's Circulation Element or the development of utility systems. Uses of slopes over 25% may be made in order to provide access to flatter areas if there is no less environmentally damaging alternative available.

- 2) No further subdivisions of land or utilization of Planned Unit Developments shall occur on lots that have their total area in excess of 25% slope unless a Planned Unit Development is proposed which limits grading and development to not more than 20% of the total site area.
- 3) Slopes and areas remaining undisturbed as a result of the hillside review process, shall be placed in a permanent open space easement as a condition of development approval. The purpose of the open space easement shall be to reduce the potential for localized erosion and slide hazards, to prohibit the removal of native vegetation except for creating firebreaks and/or planting fire retardant vegetation and to protect visual resources of importance to the entire community.
- (b) For all other 25% and over slope areas, the City Council may allow exceptions to the above grading provisions provided the following mandatory findings to allow exceptions are made:
  - 1) A soils investigation conducted by a licensed soils engineer has determined the subject slope area to be stable and grading and development impacts mitigable for at least 75 years, or life of structure.
  - 2) Grading of the slope is essential to the development intent and design.
  - 3) Slope disturbance will not result in substantial damage or alteration to major wildlife habitat or native vegetation areas.
  - 4) If the area proposed to be disturbed is predominated by steep slopes and is in excess of 10 acres, no more than one third of the total steep slope area shall be subject to major grade changes.
  - 5) If the area proposed to be disturbed is predominated by steep slopes and is less than 10 acres, complete grading may be allowed only if no interruption of significant wildlife corridors occurs.
  - 6) Because north-facing slopes are generally more prone to stability problems and in many cases contain more extensive natural vegetation, no grading or removal of vegetation from these areas will be permitted unless all environmental impacts have been mitigated. Overriding circumstances are not considered adequate mitigation.
- (c) Drainage and runoff shall be controlled so as not to exceed at any time the rate associated with property in its present state, and appropriate measures shall be taken on and/or offsite to prevent siltation of lagoons and other environmentally sensitive areas.

- (d) The appropriate erosion control measures shall be installed prior to onsite grading.
- (e) All undeveloped slopes shall be placed in open space easements as a condition of development.
- (f) Mitigation measures tailored to project impacts and consistent with the control of cumulative development shall be implemented prior to development in accordance with the following additional criteria:
  - 1) Submittal of a runoff control plan designated by a licensed engineer qualified in hydrology and hydraulics, which would assure no increase in peak runoff rate from the developed site over the greatest discharge expected from the existing undeveloped site as a result of a 10-year frequency storm. Runoff control shall be accomplished by a variety of measures, including, but not limited to, onsite catchment basins, detention basins, siltation traps, and energy dissipators and shall not be concentrated in one area or a few locations.
  - 2) Detailed maintenance arrangements and various alternatives for providing the ongoing repair and maintenance of any approved drainage and erosion control facilities.
  - 3) All permanent runoff and erosion control devices shall be developed and installed prior to or concurrent with any onsite grading activities.
  - 4) All areas disturbed by grading, but not completed during the construction period, including graded pads, shall be planted and stabilized prior to October 1st with temporary or permanent (in the case of finished slopes) erosion control measures and native vegetation. The use of temporary erosion control measures, such as berms, interceptor ditches, sandbagging, filtered inlets, debris basins, and silt traps shall be utilized in conjunction with plantings to minimize soil loss from the construction site. Said plantings shall be accomplished under the supervision of a licensed landscape architect and shall consist of seeding, mulching, fertilization, and irrigation adequate to provide 90% coverage within 90 days. Planting shall be repeated, if the required level of coverage is not established. This requirement shall apply to all disturbed soils, including stockpiles.
  - 5) All development must include mitigation measures for the control of urban runoff flow rates and velocities, urban pollutants, erosion and sedimentation in accordance with the requirements of the City's Grading Ordinance, Storm Water Ordinance, Standard Urban Storm Water Mitigation Plan (SUSMP), City of Carlsbad Drainage Master Plan, and the following additional requirements. The SUSMP, dated April 2003 and as amended, and the City of Carlsbad Drainage Master Plan are hereby incorporated into the LCP by reference. Development must also comply with the requirements of the Jurisdictional Urban Runoff Management Program (JURMP) and the San Diego County Hydrology Manual to the extent that these requirements are not inconsistent with any policies of the LCP.

- 6) Prior to making land use decisions, the City shall utilize methods available to estimate increases in pollutant loads and flows resulting from proposed future development. The City shall require developments to incorporate structural and non-structural best management practices (BMPs) to mitigate the projected increases in pollutant loads and minimize any increase in peak runoff rate.
- 7) Water pollution prevention methods shall be implemented to the maximum extent practicable, and supplemented by pollutant source controls and treatment. Small collection strategies located at, or as close as possible to, the source (i.e., the point where water initially meets the ground) to minimize the transport of urban runoff and pollutants offsite and into a municipal separate storm sewer system (MS4) shall be utilized.
- 8) Post-development runoff from a site shall not contain pollutant loads which cause or contribute to an exceedance of receiving water quality objectives or which have not been reduced to the maximum extent practicable.
- 9) Development projects should be designed to comply with the following site design principles:
  - a. Protect slopes and channels to decrease the potential for slopes and/or channels from eroding and impacting storm water runoff.
  - b. To the extent practicable, cluster development on the least environmentally sensitive portions of a site while leaving the remaining land in a natural undisturbed condition.
  - c. Preserve, and where possible, create or restore areas that provide important water quality benefits, such as riparian corridors, wetlands and buffer zones. Land acquisition of such areas shall be encouraged.
  - d. Provide development-free buffer zones for natural water bodies.
  - e. Minimize the amount of impervious surfaces and directly connected impervious surfaces in areas of new development and redevelopment.
  - f. Where feasible implement site design/landscape features to slow runoff and maximize on-site infiltration of runoff.
  - g. Properly design outdoor material storage areas (including the use of roof or awning covers) to minimize the opportunity for toxic compounds, oil and grease, heavy metals, nutrients, suspended solids and other pollutants from entering the storm water conveyance system.
  - h. Incorporate roof or awning covers over trash storage areas to prevent offsite transport of trash and other pollutants from entering the storm water conveyance system.
  - i. Limit disturbances of natural water bodies and natural drainage systems caused by development including roads, highways and bridges.
  - j. Design streets and circulation systems to reduce pollutants associated with vehicles and traffic resulting from development.

- 10) Priority projects identified in the SUSMP will incorporate structural BMPs and submit a Water Quality Technical Report as specified in the NPDES permit and SUSMP.
- 11) Structural BMPs used to meet SUSMP requirements for priority projects shall be based on the California Stormwater Quality Association (CASQA) Stormwater Best Management Practice (BMP) Handbook, dated January 2003 or the current version of that publication, and designed to meet, infiltrate, filter or treat the runoff produced from each storm event up to and including the 85<sup>th</sup> percentile 24-hour storm event.
- 12) Priority projects will include projects increasing impervious area by more than 2,500 square feet or by more than 10% of existing impervious area, that are in, adjacent to or drain directly to Environmentally Sensitive Areas (ESA), identified in the City of Carlsbad Standard Urban Storm Water Mitigation Plan (SUSMP) dated April 2003, using the definitions of "adjacent to" and "draining directly to" that are found in the SUSMP.
- 13) The City shall include requirements in all coastal development permit approvals to inspect and maintain required BMPs for the life of the project.
- 14) The City will encourage and support public outreach and education regarding the potential water quality impacts of development.
- 15) Development shall minimize land disturbance activities during construction (e.g., clearing, grading and cut-and-fill), especially in erosive areas (including steep slopes, unstable areas and erosive soils), to minimize impacts on water quality of excessive erosion and sedimentation. Development shall incorporate soil stabilization BMPs on disturbed areas as soon as feasible.
- 16) Projects within 200 feet of the Pacific Ocean shall be dealt with as "Projects Discharging to Receiving Waters within Environmentally Sensitive Areas" as defined in Appendix I of the SUSMP, including being treated as a priority project if they create more than 2,500 square feet of impermeable surface or increase the impermeable surface on the property by more than 10%.
- 17) Although residential developments of less than 10 units, including single family residences, are generally exempt from the SUSMP priority project requirements, they shall meet those requirements, including achievement of the numerical sizing standard, if they are in, within 200 feet of, or discharging directly to an ESA, including the Pacific Ocean; or shall provide a written report signed by a licensed civil engineer showing that as the project is designed they are mitigating polluted runoff, including dry weather nuisance flows, to the maximum extent practicable.
- 18) Detached residential homes shall be required to use efficient irrigation systems and landscape designs or other methods to minimize or eliminate dry weather flow, if they are within 200 feet of an ESA, coastal bluffs or rocky intertidal areas.

- 19) The following minor revisions may occur to the Carlsbad SUSMP Storm Water Standards dated April 2003 without an LCP amendment:
  - a. Addition of new Best Management Practices (BMPs) found to be more protective of water quality than current BMPs or removal of BMPs found to be ineffective. (This does not include removal of BMPs or categories of BMPs on the basis that the City finds them to be feasible or impractical.)
  - b. Addition of new development categories as Priority Projects.
  - c. Addition of new coastal waters to the map of Environmentally Sensitive Areas.
  - d. Reduction in the area of impervious surfaces used to designate a specific category of Priority Projects.
- 20) Any minor changes made pursuant to the above list shall be accompanied by a finding that the changes will improve and better protect coastal water quality. The City Engineer or Planning Director shall notify the Executive Director in writing of any of the above listed changes. For any changes not included in the above list, the City shall contact the Executive Director to determine whether an LCP amendment is necessary, and if necessary, shall subsequently apply for an LCP amendment for the changes.

#### 5. LANDSCAPING

In order to guard against introduction of any species which are inherently noxious to or incompatible with adjacent lagoon habitat, drought tolerant plants and native vegetation shall be used in areas of proximity to the wetland, to the maximum extent feasible.

Landscaping adjacent to structures should provide an effective screen of urban development.

#### 6. SCENIC AND VISUAL QUALITIES

The scenic and visual qualities of the area are of great value to the region. Again, the focal point for these qualities is Batiquitos Lagoon. The viewshed to the lagoon and from the lagoon shoreline are important resources. Many of the requirements previously established by this document address visual quality components, such as:

- setbacks;
- preservation of slope areas;
- preservation of lagoon and riparian habitats;
- enhancement of the lagoon environments; and
- controlled grading.

- (1) In addition to these provisions, the following shall be provided to further address the important scenic and visual character of the area:
  - (a) La Costa Avenue should be established as scenic corridor pursuant to the City of Carlsbad General Plan Scenic Highway Element.
  - (b) Scenic corridor status shall be pursued for any public roadway to be established along a part or the entire lagoon north shore.
  - (c) Existing, mature, healthy vegetation such as eucalyptus stands, shall be preserved where possible.
  - (d) Offsite signing along public roadways shall be prohibited.
  - (e) If a Master Plan is pursued for the property, the provisions of the City of Carlsbad Scenic Preservation Overlay Zone should be utilized where appropriate.
  - (f) View points shall be established along the north and south shore areas (if and where environmentally sound and physically possible) to provide varied visual access to the lagoon.
  - (g) View points should offer a mix of accessibility for pedestrian, bicycle, and motor vehicles.

# 7. PUBLIC ACCESS

La Costa Avenue is designated a major arterial providing coastal access from inland areas to the east. Construction of La Costa Avenue to major arterial standards shall be designed so as to limit environmental impacts including a limit of maximum of four traffic lanes, with a median, and pedestrian walkways/sidewalks on only the south side of the roadway. Any road construction that involves wetlands impacts shall require a coastal development permit issued by the Coastal Commission. Wetlands impact mitigation shall be a condition of the permit.

A public access trail system along the north shore of Batiquitos Lagoon with adequate trailhead public parking areas shall be required as a condition of approval for any development along the north shore pursuant to the Pacific Rim Master Plan. The trail shall be conveyed to an appropriate agency or non-profit organization (subject to Carlsbad approval) through a recorded public access easement.

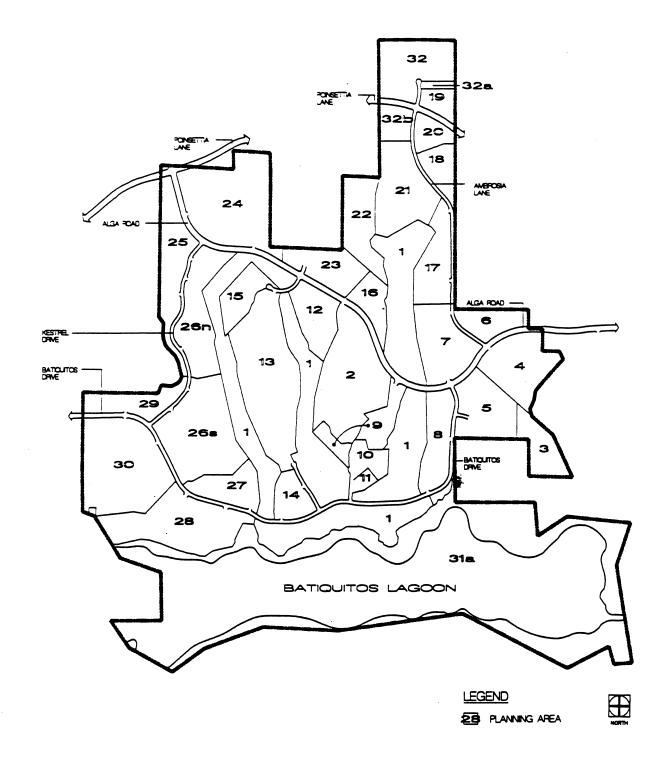
Public access along the south shore shall be provided as part of La Costa Avenue improvements. Access shall include but not be limited to a pedestrian walkway and bicycle lane along the entire south shore length covered by this LCP segment.

Lagoon accessways and overlook areas along the north shore shall be provided. The responsibility for construction and maintenance of such facilities shall be with the developer as a condition of any permit approval unless otherwise specified in the Batiquitos Lagoon Enhancement Plan (on file with the City of Carlsbad) and/or as approved by the Coastal Commission in Coastal Development Permit No. 6-87-680. Such accessways shall be preserved for public use by requiring appropriate offers of entitlement of those areas as a condition of the implementation of the Batiquitos Lagoon Enhancement Plan. The accessways shall not adversely impact environmentally sensitive habitats.

#### 8. STATE LANDS COMMISSION REVIEW

- (1) Prior to issuance of a coastal development permit, permittee shall obtain a written determination from the State Lands Commission that:
  - (a) No State lands are involved in the development, or
  - (b) State lands are involved in the development and all permits required by the State Lands Commission have been obtained, or
  - (c) State land may be involved in the development, but pending a final determination an agreement has been made with the State Lands Commission for the project to proceed without prejudice to that determination.

# Exhibit – Planning Sub-Area Map



# III. IMPLEMENTATION

# The Policy/Implementation Connection

The Local Coastal Program Land Use Element is the long range guide for the City, its citizens and property owners, and other regulatory agencies relative to conservation, management, and development within the Carlsbad Coastal Zone. The City assumes primary responsibility for implementing the plan as it affects private land use. The LCP will be used as the standard for evaluating and making decisions on land use proposals in the Coastal Zone. The policies of the Land Use Element are implemented by the City's codes, policies and procedures.

# IV. APPENDIX A:

# NORTH COAST CORRIDOR PWP OVERLAY Local Coastal Program Land Use Plan Amendment August 2014

### CITY OF CARLSBAD LOCAL COASTAL PROGRAM AMENDMENT- LAND USE PLAN

#### 1. Land Use Maps

Amend the City of Carlsbad Local Coastal Program – Coastal Land Use Maps to include the North Coast Corridor Public Works Plan/Transportation and Resource Enhancement Program (NCC PWP/TREP) Project Overlay Map and Project Overlay Improvements Map.

Amend the City of Carlsbad Habitat Management Plan (HMP) Map/s to include the North Coast Corridor Public Works Plan/Transportation and Resource Enhancement Program (NCC PWP/TREP) HMP Map Changes.

# 1.1 North Coast Corridor PWP/TREP Overlay Land Use Plan Map

The City of Carlsbad Local Coastal Program Land Use Maps and Circulation Element illustrate the Local Coastal Program land use designation for each property. The land use designation denotes the type, density and intensity of development and uses that may be permitted for each property, consistent with applicable Local Coastal Program policies. In addition to the land use designations included in the certified Land Use Maps, an overlay is applied to those land areas within the City of Carlsbad as identified on the NCC PWP/TREP Project Overlay Map (Map 1). The NCC PWP/TREP Project Overlay provides the applicable standard of review for the NCC PWP/TREP, which, if approved, will authorize the development, operation, and maintenance of specific rail, highway, transit, bicycle, pedestrian, community and resource enhancement projects defined therein. The goals of the NCC PWP/TREP are to improve and maintain regional mobility and access to coastal resources in the North Coast Corridor, to implement a program to protect, restore, and enhance sensitive coastal resources along the North Coast Corridor and to mitigate potential resource impacts caused by implementation of the transportation and community enhancement projects. The City of Carlsbad Local Coastal Program NCC Project Overlay Improvements Map (Map 2) identifies those specific rail, highway, transit, bicycle, pedestrian, community and resource enhancement projects envisioned to occur within the jurisdictional boundaries of the City of Carlsbad pursuant to the NCC PWP/TREP. The City of Carlsbad Habitat Management Plan (HMP) Map Changes (Map 3) identify project impacts and the addition of new HMP Hardline Preserve area to offset those impacts, as well as technical map corrections required to remove HMP Hardline Preserve currently located within Caltrans/LOSSAN right of ways that are not subject to the HMP. In areas within the NCC Project Overlay Map where the Local Coastal Program land use designation currently does not allow for transportation and restoration related uses, these uses would now be identified as an allowable use, with the portions of the NCC PWP/TREP that are incorporated into the overlay serving as the standard of review for all proposed development that is outside of the Coastal Commission's retained jurisdiction and not handled solely through federal consistency review. If the NCC PWP/TREP is approved, subsequent regulatory reviews shall be processed under the framework and guidance provided within the NCC PWP/TREP.

#### 2. North Coast Corridor PWP/TREP Overlay Project Components and Land Use Plan Policies

2.1 Pursuant to Senate Bill (SB) 468, the NCC Project is defined as a 27-mile long series of projects within the coastal zone that includes improvements to a segment of I-5 and the Los Angeles-San Diego-San Luis Obispo (LOSSAN) rail corridor. The NCC PWP/TREP includes 27-miles of regional mobility, community and resource enhancement projects planned in Northern San Diego County, a portion of which are located within, or partially within, the City of Carlsbad ("City") coastal zone.

The NCC Public Works Plan ("PWP") is integrated, within a single document, with the NCC Transportation and Resource Enhancement Program ("TREP"), which collectively provide the coastal policy framework under which the City, Coastal Commission, and other affected agencies and interested parties can evaluate overall NCC PWP/TREP benefits and potential impacts to coastal zone resources, phased implementation, mitigation measures, and feasible alternatives in the context of the City's local coastal program, the California Coastal Act, regional mobility plans and coastal resource enhancement goals.

The TREP provides the basis for Coastal Commission federal consistency review and informs conflict resolution to ensure the overall NCC PWP/TREP is consistent with applicable California Coastal Management Program/Coastal Act policies. Chapter 3 policies of the Coastal Act provide the standard of review for the federal consistency review and, pursuant to the TREP, rail projects, will be evaluated on a case-by-case basis to determine whether the Coastal Commission's review of those projects will be limited to the federal consistency review process only.

In addition to providing an overall summary of the NCC projects for purposes of Coastal Act review, the PWP also provides authorization for future development and guidance for future coastal development permitting of other development within the NCC Project Overlay area and informs how the Coastal Commission may resolve any conflicts between Coastal Act policies. The PWP incorporates projects (including highway projects, rail projects other than those subject to the federal consistency review process only, and community and resource enhancement projects) that are both subject to coastal development permit and/or local coastal program requirements and that are located outside the areas of the Commission's retained jurisdiction. Following Coastal Commission approval of the PWP, project-specific Notice of Impending Developments (NOIDs) provide the mechanism by which the project proponent will bring forward specific projects for Coastal Commission's original jurisdiction and rail projects subject to the federal consistency review process only). The approved PWP provides the standard of review for those specific NCC Project NOIDs, as applicable.

2.2 The NCC PWP/TREP includes public works projects that: 1) will meet the public needs of an area greater than that included in the City's certified local coastal program area, and 2) which were not anticipated when the local coastal program was certified by the California Coastal Commission. The policies, development/design strategies and implementation measures of the NCC PWP/TREP are intended to efficiently plan and implement the corridor projects located in the City of Carlsbad coastal zone as integral elements of the NCC Project, all of which are necessary to implement a balanced, integrated approach to maintain and improve regional mobility as well as enhancement

and continued use and enjoyment of coastal resources, while addressing potential unavoidable and minimized project impacts and/or conflicts with the coastal resources planning and management policies of the City's local coastal program and California Coastal Act.

The policies and implementation measures of the NCC PWP/TREP provide the applicable standard of review for implementation of projects to be reviewed and approved pursuant to the PWP. The policies and design/development strategies of the NCC PWP/TREP will serve as guidance for Coastal Commission review of rail projects, evaluated on a case-by-case basis to determine whether the Coastal Commission's review of those projects will be limited to the federal consistency review process only, and provides guidance for obtaining federal consistency for those identified rail projects, as applicable. The NCC PWP/TREP will also serve as guidance for Coastal Commission review of projects located within the Coastal Commission's retained jurisdiction pursuant to § 30519, which will be subject to separate coastal development permits reviewed by the Coastal Commission.

- 2.3 The NCC PWP/TREP is comprised of various elements including transportation infrastructure improvements as well as community and resource enhancement projects that in their totality would result in significant benefits to the Coastal Zone. The PWP/TREP provides the mechanism to ensure that the various specific project types included within the NCC Project Overlay are implemented in such a manner that maximum benefits to sensitive resources are achieved while impacts are avoided and/or minimized to the greatest extent feasible. The following components are included within the NCC Project Overlay.
- 2.3.1 **Highway Improvements:** The NCC PWP/TREP includes Interstate Highway 5 improvements that consist of an 8+4 highway design that provides eight general purpose lanes and four managed lanes along with other associated highway improvements, including but not limited to, interchanges, direct access ramps, auxiliary lanes, signage, and other safety and maintenance elements. These improvements would improve public access through the NCC PWP/TREP area while also enhancing carpool and public transit usage, and result in decreased vehicle hours traveled and energy consumption.
- 2.3.2 **Mass Transit Improvements:** The NCC PWP/TREP includes carefully phased improvements to the LOSSAN rail corridor that would result in the double-tracking of the rail corridor, as well as other operational and station improvements. The NCC Project also includes road and intersection improvements that would facilitate the introduction of enhanced bus service along the Coast Highway. These improvements would result in enhanced mass transit opportunities through the corridor and result in improved public access while minimizing energy consumption.
- 2.3.3 **Non-motorized Transportation and Community Enhancements:** The NCC PWP/TREP establishes a 27 mile-long North Coast Corridor bikeway, and includes concurrent construction of primary segments of the bikeway within the I-5 right-of-way, that would provide a new connected north-south accessway for bicyclists and pedestrians through the corridor. The NCC PWP/TREP also includes other path and trail linkages and community enhancements designed to provide enhanced connectivity between all travel modes within the NCC PWP/TREP area, including

segments of the Coastal Rail Trail located within the LOSSAN right-of-way. These improvements would result in enhanced public access opportunities while at the same time reducing energy consumption and vehicle miles traveled.

- 2.3.4 **Restoration Enhancements:** The NCC PWP/TREP includes significant restoration enhancement with specific projects located within coastal lagoon systems throughout the NCC Coastal Zone. Specific projects include:
  - A. Habitat establishment, restoration, enhancement and preservation for upland ESHA and wetland resource impacts
  - B. Optimized bridge projects (lagoon bridge lengthening along the I-5 and LOSSAN rail corridors) designed to improve lagoon system function and values and facilitate large-scale lagoon restoration
  - C. Endowment that is intended to increase the capacity for long-term management of the Los Peñasquitos and Batiquitos Lagoons inlet maintenance projects and/or other significant resources in the corridor, and support stewardship of these resources in perpetuity
  - D. Funding for large-scale lagoon restoration programs for San Elijo Lagoon and/or Buena Vista Lagoon

This suite of restoration enhancements would result in important biological and hydrological improvements to sensitive coastal resources.

- 2.4 The NCC PWP/TREP includes detailed procedural and implementation requirements related to the phasing of specific project construction. These linkages within the PWP/TREP are intended to ensure that the infrastructure components do not outpace the necessary resource and community enhancement components of the NCC PWP/TREP. The PWP/TREP includes project phasing that links the various specific project types encapsulated within the NCC Project in such a manner to provide maximum benefits for the coastal resources within the NCC PWP/TREP area while at the same time achieving the transportation goals for the NCC corridor. These phasing requirements relate both to the successful completion of resource enhancement projects as well as demonstrated interconnectivity between transportation systems. The PWP/TREP Phasing Plan and Implementation Framework is divided into short, mid, and long term project phases; and, in order for a specific project to be initiated, all of the components of the prior phase must be completed, as defined in the PWP/TREP, before the subject project can be initiated. Project shifts between phases may be allowed if they would not result in impacts to coastal resources that were not accounted for in this LCP and NCC PWP/TREP and would result in equivalent or greater multi-modal and coastal access improvements as compared to the PWP/TREP Phasing Plan and Implementation Framework approved by the Coastal Commission. Amendments to the NCC PWP to authorize such project shifts are therefore permitted if they are in conformance with Section 2.5 of the NCC Overlay.
- **2.5** The NCC PWP project scope and resource protection policies, design/development strategies, and implementation measures may require amendment by Caltrans, SANDAG and the Coastal Commission to address modified project designs, changes in available project funding and/or

phasing needs, to incorporate new, high priority resource enhancement opportunities, and/or to address changed site conditions and resource protection requirements within the NCC Project Overlay area. The NCC PWP, as may be amended from time-to-time, shall continue to provide the standard of review for implementation of projects reviewed and approved pursuant to the PWP/TREP. Amendment of the NCC PWP that would not result in conflicts with the policies contained within the NCC Project Overlay would not require future amendment to the City's Local Coastal Program.

Although the following list is not exhaustive, these changes to the NCC PWP would trigger the need for an amendment to the City's Local Coastal Program:

- A. The addition of new projects not consistent with NCC Project Overlay Policy 2.3, or that involve significant impacts to coastal resources not considered in the original PWP or not addressed by PWP policies, development/design strategies and implementation measures.
- B. Alteration of resource protection policies or mitigation ratio standards within the NCC PWP inconsistent with the policies contained within the NCC Project Overlay
- C. Project shifts between phases that would result in reduced multi-modal performance and coastal access, or without necessary mitigation or coordination between other transportation modes as compared to the PWP/TREP Phasing Plan and Implementation Framework approved by the Coastal Commission, or project shifts that would result in significant unmitigated impacts to coastal resources not considered in the original PWP or not addressed by PWP policies, development/design strategies and implementation measures.
- **2.6** Rail, highway, bicycle, pedestrian, community and resource enhancement projects, as defined within and permitted by the NCC PWP are permitted uses on lands subject to the NCC Project Overlay, and shall be permitted to be constructed, opened, operated and maintained for intended public use or benefit pursuant to the PWP and NOID, as provided in Sections 30605 and 30606 of the Coastal Act. All projects specifically defined within and permitted by the NCC PWP, upon approval by the Coastal Commission are herein incorporated by reference.
- 2.7 Specific rail projects not handled solely through federal consistency review and conceptual highway, bike and pedestrian enhancement components of the PWP may be altered through future PWP amendments and then ultimately authorized by subsequent NOIDs, or SANDAG/Caltrans may, in consultation with the City and Coastal Commission, choose to submit a coastal development permit application to the City for these projects, in which case the standard of review will be the City's certified Local Coastal Program.

# 3. North Coast Corridor PWP/TREP Coastal Resource Protection Policies

If the Commission approves the NCC PWP all projects and programs as defined within and undertaken pursuant to that document within the City of Carlsbad shall conform to the following resource protection policies:

### 3.1 Coastal Access and Recreation

3.1.1 Maximum public access to coastal and inland recreational resources in the North Coast Corridor shall be protected, and where feasible, enhanced, consistent with public safety needs and sensitive coastal resource protection policies of the NCC PWP/TREP (prepared by Caltrans/SANDAG and dated August 13, 2014). Any future amendment of the original PWP shall not decrease the level of public access improvements guaranteed by the policies in the NCC PWP/TREP such that the project as a whole would no longer be, on balance, most protective of significant coastal resources.

#### 3.2 Energy Conservation and Emissions Reduction

3.2.1 New transportation and associated community and resource enhancement projects in the North Coast Corridor shall seek to minimize increases in energy consumption, vehicle hours traveled and person hours of travel, and be consistent with San Diego County Air Pollution Control District and California Air Resources Board requirements. Where North Coast Corridor development may potentially increase energy consumption or be inconsistent with air pollution requirements, feasible mitigation measures shall be required and implemented consistent with the policies of the NCC PWP/TREP (prepared by Caltrans/SANDAG and dated August 13, 2014). Any future amendment of the original PWP shall not decrease the energy conservation and emissions reduction improvements guaranteed by the policies in the NCC Corridor PWP/TREP such that the project as a whole would no longer be, on balance, most protective of significant coastal resources.

#### **3.3** Transit and Smart Growth

- 3.3.1 Measures to improve public access to beaches and recreation areas through the use of transit and alternative means of transportation in the North Coast Corridor shall be developed in coordination with the Coastal Commission, City, Caltrans, SANDAG and any other appropriate transit providers, and may include, where determined feasible and consistent with the policies of the NCC PWP/TREP (prepared by Caltrans/SANDAG dated August 13, 2014):
  - A. Provision of parking facilities for bicycles, motorcycles and transit vehicles at recreation areas and transit stations;
  - B. Development of park-and-ride or other staging facilities at points along Interstate Highway Route 5;
  - C. Construction of road and intersection improvements to Interstate Highway Route 5 and arterial streets to facilitate bus travel;
  - D. Installing or improving bicycle and pedestrian overpasses and/or undercrossings along State Highway Route 5 and the LOSSAN rail corridor where determined feasible; and,
  - E. Providing bicycle and pedestrian facilities and routes that connect with public transit centers, thereby promoting access to and use of carpooling and other public transit opportunities.

Any future amendment of the original PWP shall not decrease improvements that support and facilitate mass transit, other alternative means of transportation and smart growth guaranteed by the policies in the NCC PWP/TREP such that the project as a whole would no longer be, on balance, most protective of significant coastal resources.

# 3.4 Marine Resources: Water Quality and Wetlands

North Coast Corridor transportation and community enhancement projects shall be sited and 3.4.1 designed such that marine resources are maintained, enhanced, and, where feasible, restored. North Coast Corridor water quality shall be restored by minimizing wastewater discharges, controlling runoff, preventing depletion of groundwater supplies and substantial interference with surface water flow, encouraging wastewater reclamation, maintaining natural vegetation buffer areas, and minimizing alteration of natural watercourses, where feasible. North Coast Corridor transportation and community enhancement projects shall be planned and designed to protect and, where feasible, enhance water quality of the North Coast Corridor's lagoons, streams, and smaller watershed drainages which support open water, wetland, and riparian habitats, consistent with the policies of the NCC PWP/TREP (prepared by Caltrans/SANDAG dated August 13, 2014). Where otherwise approvable new development may potentially result in negative impacts to open coastal waters, wetlands, and estuaries, appropriate mitigation measures shall be required and implemented. North Coast Corridor project development in and adjacent to open water, wetland and riparian habitats shall be limited to the uses specified in Sections 30233 and 30236 of the Coastal Act, as applicable, and/or uses specifically defined within and permitted by the NCC Project Overlay. Any future amendment of the original PWP shall not decrease the level of water quality improvements or protection of wetlands guaranteed by the policies in the NCC PWP/TREP such that the project as a whole would no longer be, on balance, most protective of significant coastal resources.

# 3.5 Environmentally Sensitive Habitat Areas (ESHA)

3.5.1 North Coast Corridor transportation and community enhancement projects shall be sited and designed to ensure that ESHAs are protected against any significant disruption of habitat values, and development in areas adjacent to ESHAs shall be sited and designed to prevent impacts that would significantly degrade those areas, and be compatible with the continuance of those habitat and recreation areas, consistent with the policies of the NCC PWP/TREP (prepared by Caltrans/SANDAG dated August 13, 2014). Where otherwise approvable new development may potentially result in negative impacts to ESHAs and other sensitive coastal habitats, appropriate mitigation measures shall be required and implemented. North Coast Corridor project development in and adjacent to ESHAs shall be limited to the uses specified in Section 30240 of the Coastal Act and/or uses specifically defined within and permitted by the NCC Project Overlay. Any future amendment of the original PWP shall not decrease the level of protection of ESHA guaranteed by the policies in the NCC PWP/TREP such that the project as a whole would no longer be, on balance, most protective of significant coastal resources.

# **3.6 Agricultural Resources**

3.6.1 North Coast Corridor transportation, community and resource enhancement projects shall minimize impacts to agricultural resources consistent with the policies of the NCC PWP/TREP (as prepared by Caltrans/SANDAG dated August 13, 2014). Where otherwise approvable new development may potentially convert agricultural uses to non-agricultural uses, appropriate mitigation measures shall be required and implemented. North Coast Corridor project development in areas containing significant agricultural resources shall be limited to the uses and circumstances specified in Sections 30241, 30241.5 and 30242 of the Coastal Act and/or uses specifically defined within and permitted by the NCC Project Overlay. Any future amendment of the original PWP shall not decrease the level of protection of agricultural resources guaranteed by the policies in the NCC PWP/TREP that the project as a whole would no longer be, on balance, most protective of significant coastal resources.

# 3.7 Archaeological and Paleontological Resources

3.7.1 Transportation, community and resource enhancement projects in the North Coast Corridor shall strive to protect and minimize impacts to archaeological and paleontological resources. Where North Coast Corridor projects may potentially adversely impact archaeological or paleontological resources, appropriate mitigation measures shall be required and implemented consistent with the policies of the NCC PWP/TREP (as prepared by Caltrans/SANDAG and dated). Any future amendment of the original PWP shall not decrease the level of protection of archaeological and paleontological resources guaranteed by the policies in the NCC PWP/TREP such that the project as a whole would no longer be, on balance, most protective of significant coastal resources.

#### **3.8** Coastal Visual Resources

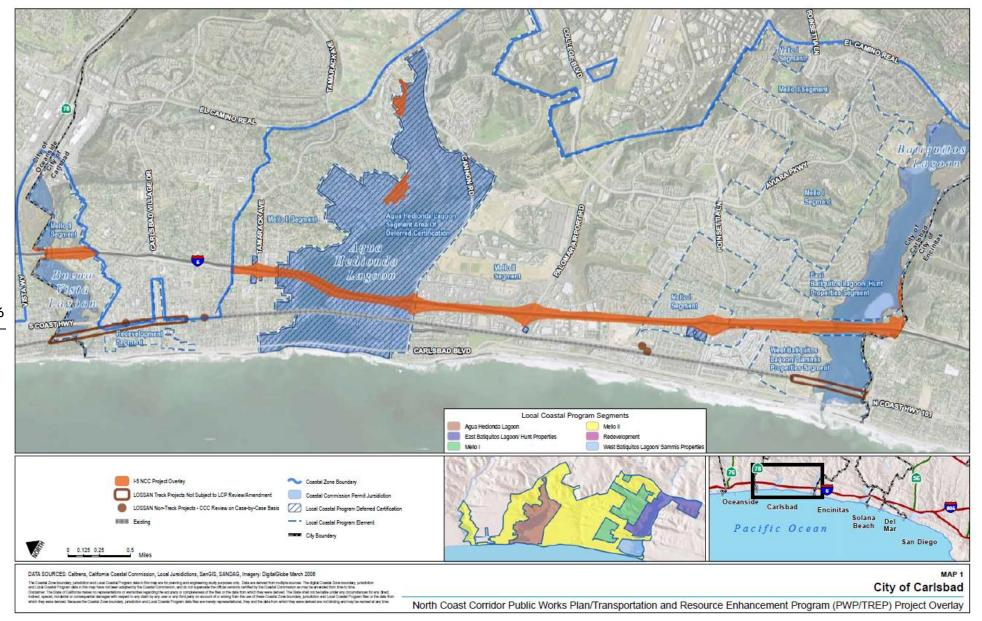
- 3.8.1 North Coast Corridor project development shall be sited and designed in a manner that avoids and minimizes negative impacts to visual resources and protects, to the extent feasible, scenic public views to significant coastal resources, including views of the ocean and coastline, coastal lagoons and river valleys, and significant open space areas. North Coast Corridor project development shall be sited and designed to be compatible with existing development and surrounding areas such that potential impacts of grading, operational activities, community enhancement improvements and direct lighting on public views outside of the transportation facilities are limited to the greatest extent feasible. North Coast Corridor project development shall be planned to be consistent with the visual resource protection policies of the NCC PWP/TREP (as prepared by Caltrans/SANDAG and dated August 13, 2014). Any future amendment of the original PWP shall not decrease the level of protection of coastal visual resources guaranteed by the policies in the NCC PWP/TREP such that the project as a whole would no longer be, on balance, most protective of significant coastal resources.
- 3.8.2 In scenic public view areas in the North Coast Corridor, roadway improvements, including culverts, retaining walls, bridges or overpasses shall be designed and constructed to protect public views and avoid or minimize visual impacts and to blend in with the natural setting as viewed from adjoining public view points, to the extent feasible.

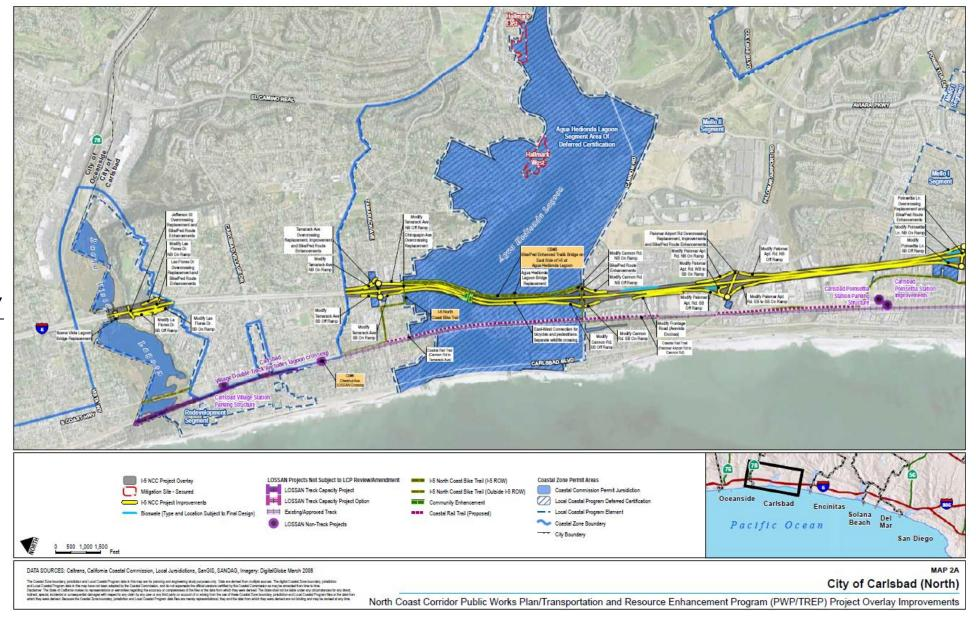
# **3.9** Conflict Resolution

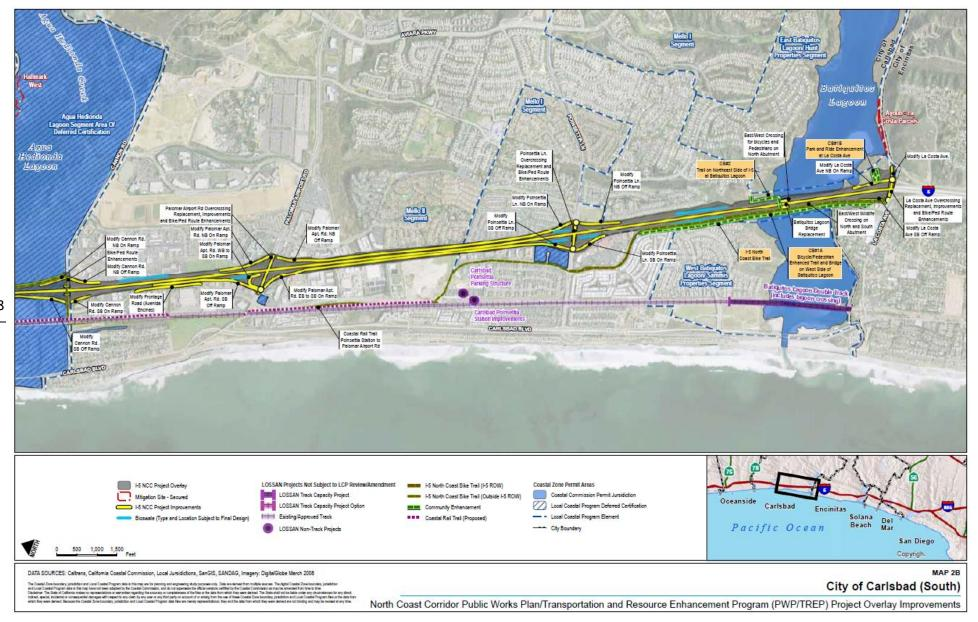
3.9.1 The NCC Project Overlay authorizes development that, in isolation, is recognized to be inconsistent with the Chapter 3 policies of the Coastal Act. However, denial of the project would result in Coastal Zone effects that are inconsistent with other Chapter 3 policies. The project as a whole resolves these conflicts in a manner that is most protective of significant coastal resources. Due to the fact that the NCC PWP/TREP raises conflicts between Coastal Act policies, and the recognition of the Coastal Act's conflict resolution process as it pertains to this project in Streets and Highways Code section 103(f)(2), conflict resolution, including under Coastal Act section 30007.5, may be used to resolve conflicts between coastal resources protection policies with respect to the PWP/TREP. The conflict resolution provisions relied upon by the Coastal Commission in reviewing the NCC PWP/TREP provide support and rationale as to why the coastal resource protection policies of the NCC PWP/TREP provide support and rationale as to why the Coastal Act, on balance, despite inconsistencies with individual Chapter 3 policies.

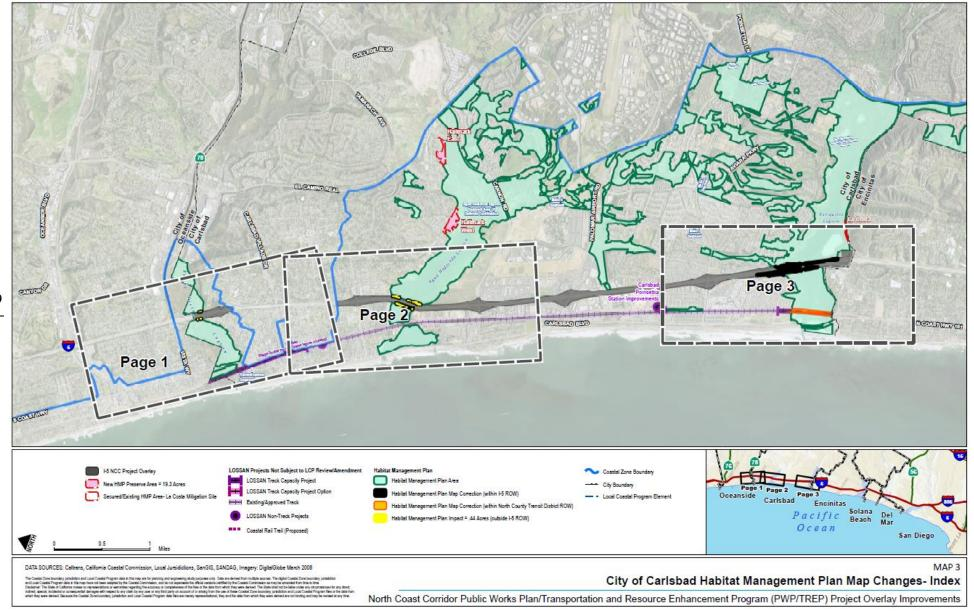
# 3.10 Precedential Effect of Overlay

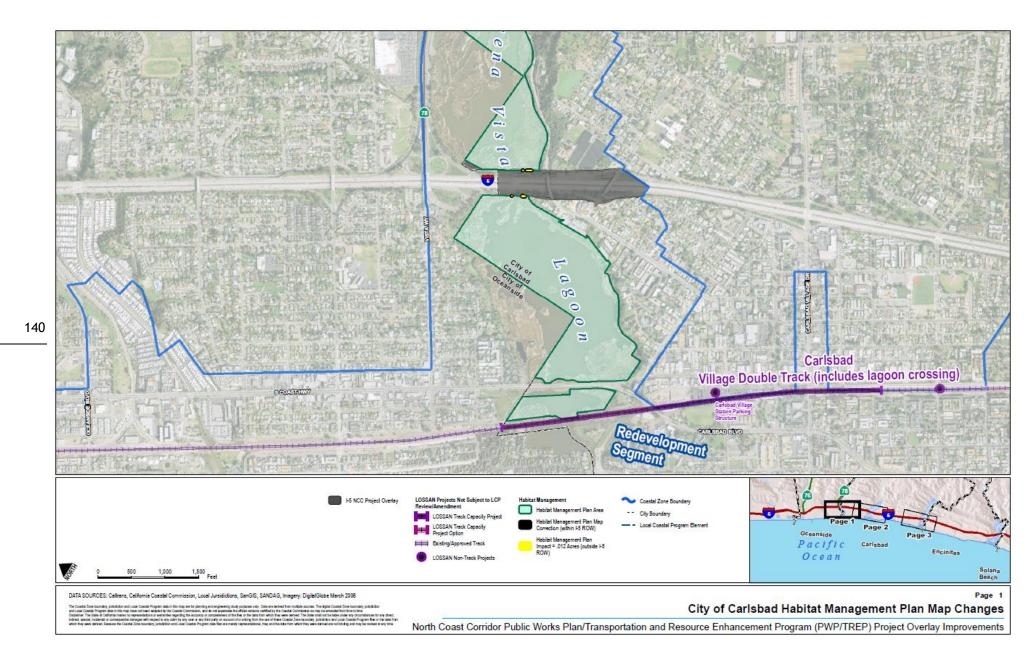
Where there are conflicts between the policies set forth in the NCC PWP/TREP, as may be amended by Caltrans, SANDAG and the Coastal Commission from time-to-time, and those set forth in any other element of the City's certified Local Coastal Program, General Plan, zoning or any other ordinance, the policies of the NCC Project Overlay and the policies, design/development strategies, and implementation measures of the NCC PWP/TREP shall take precedence for any project and/or use included in the NCC PWP/TREP as approved by the Coastal Commission for the North Coast Corridor except in cases where an amendment to the NCC Project Overlay would be required as previously described above in NCC Overlay Policy 2.5.

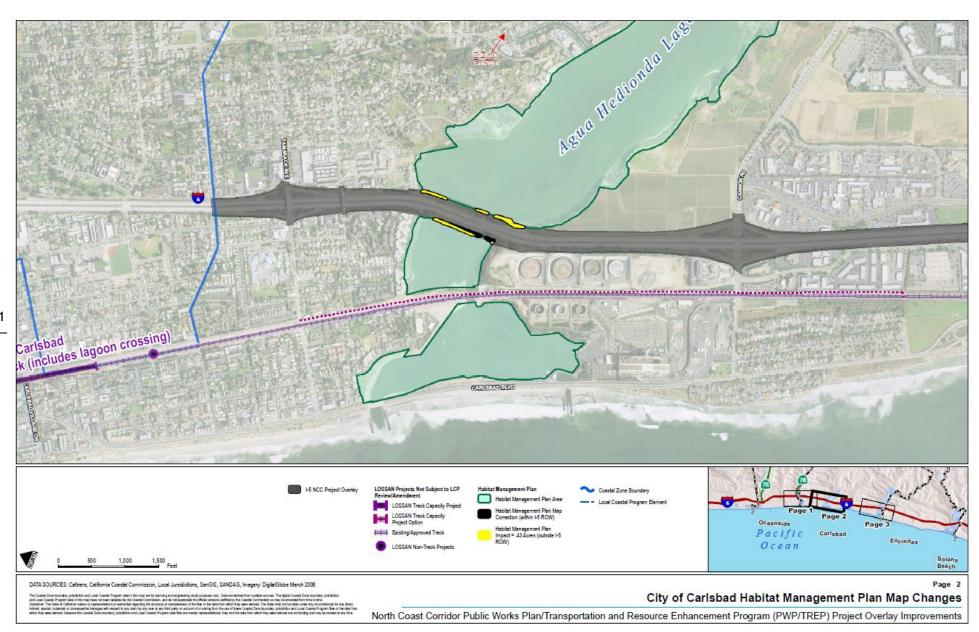


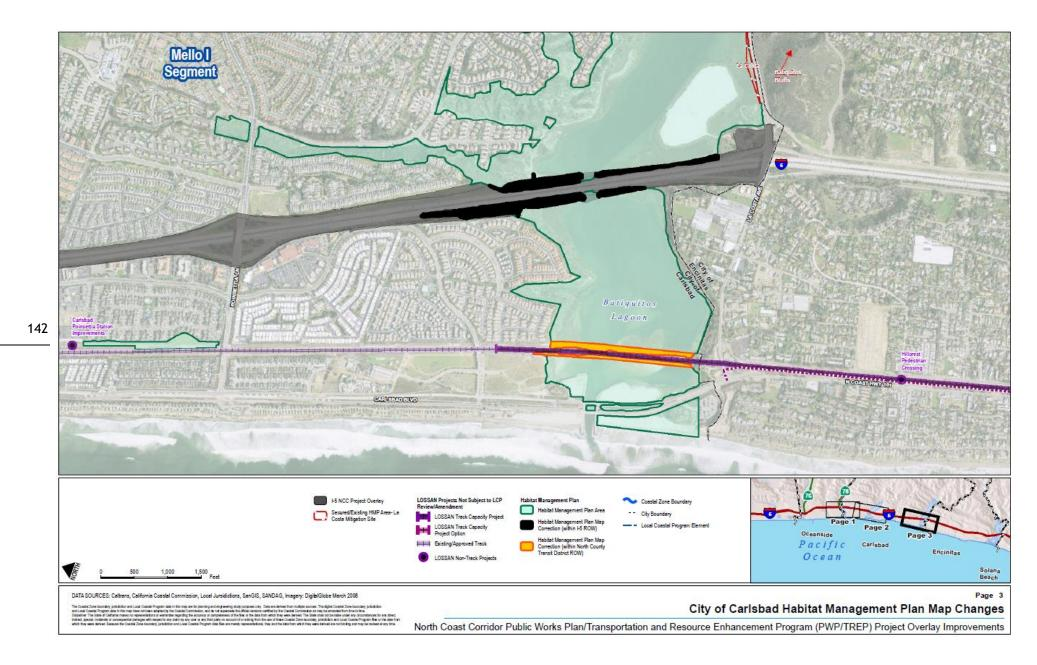












# AGUA HEDIONDA LAND USE PLAN

# ADOPTED MAY, 1982

Kelly Ranch LCP Amendment July 11, 2000

Habitat Management Plan LCP Amendment August 8, 2003

NPDES Update August 14, 2006

Drainage Master Plan Update March 10, 2010

# **CONTENTS**

I.	INTROD	DUCTION	Page 1
II.	BACKG	Page 3	
III.	LAND USE PLAN		Page 10
	1.	Land Use	Page 12
	2.	Agriculture	Page 18
	3.	Environmental	Page 22
	4.	Geologic Hazards	Page 30
	5.	Public Works	Page 35
	6.	Recreation/Visitor Facilities	Page 46
	7.	Shoreline Access	Page 48
	8.	Visual Resources	Page 54
IV.	ATTACHMENTS		Page 58
	1.	Chronology	Page 58
	2.	Archaeology	Page 61
	3.	Letter from Coastal Commission to State Department of Fish and Game	
		regarding Cannon Road (date: 2/17/82)	Page 65
	4.	Common Birds of the Lagoon	Page 67
	5.	Common Plants of the Lagoon	Page 69
V.	. BIBLIOGRAPHY		Page 71

# **EXHIBITS**

A.	LCP PLANNING AREAS	Page 4
B.	LAND USE PLAN AREA	Page 11
C.	LAND USE	Page 14
D.	RESOURCE MANAGEMENT/WETLANDS	Page 21
E.	PUBLIC WORKS AVAILABILITY	Page36
F.	CANNON ROAD ALIGNMENTS	Page 38
G.	CIRCULATION	Page 40
H.	URBAN DEVELOPMENT	Page 45
I.	BICYCLE FACILITIES	Page 50
J.	PEDESTRIAN ACCESS	Page 51
K.	VIEWPOINTS	Page 56
L.	WETLANDS MAP	On file in the Planning Department
M.	CANNON ROAD ALIGNMENT	Foldout Exhibit back of document

# I. <u>INTRODUCTION</u>

This document represents a revised version of the Agua Hedionda Specific Plan, originally submitted to the California Coastal Commission in October, 1977. This plan proposes land uses and environmental control measures for an 1,100 acre segment of the Carlsbad Coastal Zone, including the 230 acre Agua Hedionda Lagoon and adjacent marsh, upland habitats and wetland areas.

### 1. Plan History

The Agua Hedionda Land Use Plan was originally developed as a pilot local coastal plan under a \$16,000 grant from the California State Coastal Commission. The Plan was formulated as a joint effort between property owners, the City of Carlsbad and the Coastal Commission. Following numerous public hearings and workshops, the plan was submitted by the City to the Coastal Commission in October, 1977. Several public hearings regarding the Plan were conducted by the Regional and State Coastal Commissions, and the Plan was returned to the City with 32 conditions of approval (32 issue areas requiring modification to meet the requirements of the Coastal Act).

In response to the State Coastal Commission's actions regarding the Plan, the Carlsbad City Council suggested setting up a Negotiating Committee to resolve unsettled issues. The Negotiating Committee, including City and Coastal Commission staff members and elected representatives, began meeting on July 6, 1979. The final meeting of the Negotiating Committee occurred in November, 1980, and resulted in a revised version of 24 conditions of approval resolving the majority of unsettled issues.

This Plan represents a synthesis of the original Plan, incorporating the negotiated conditions of approval, and utilizing the format of the City - modified Carlsbad Local Coastal Plan, prepared by the firm of PRC Toups. Attachment 1 provides a complete chronology of the development and past procedural aspects of the Plan.

### 2. <u>Scope</u>

Each of the 15 counties and 53 municipal jurisdictions along the California coast are required to prepare a Local Coastal Program (LCP). The LCP consists of a local government's Land Use Plans, Zoning Ordinance and Zoning which meet the requirements, and implement the provisions and policies of the California Coastal Act. The LCP consists of two principal components: (1) the Land Use Plan and (2) Implementing Ordinances. This portion of the Agua Hedionda LCP is meant to fulfill the requirements for a Land Use Plan. Implementation will be considered at a later date, subsequent to City and Coastal Commission review and approval of the Land Use Plan.

The Carlsbad Coastal Zone, as a result of legislative action, has been segmented into four distinct planning areas (see Exhibit "A"). These are as follows:

- Agua Hedionda LCP Segment
- Mello Bill Local Coastal Plan Area
- San Dieguito LCP (County of San Diego)
- City of Carlsbad Local Coastal Plan
- 1,100 acres; 1,000 acres; 1,191 acres; and 5,387 acres.

This plan addresses only those issues pertaining to the 1,100 acre Agua Hedionda Local Coastal Plan area.

## II. BACKGROUND

This section of the plan addresses the major components and documents upon which development of the plan is based. The Plan represents a synthesis of the requirements of the California Coastal Act, relevant policies of the Carlsbad General Plan and the environmental concerns and mitigation measures contained in the Agua Hedionda Environmental Impact Report.

### 1. <u>Environmental Setting</u>

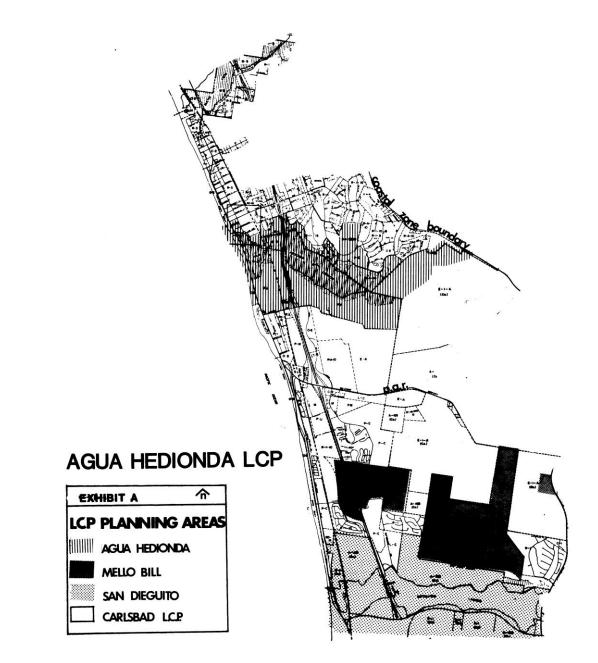
Agua Hedionda Lagoon is one of three coastal lagoons within the Carlsbad General Plan Area. The lagoon is centrally located in the Carlsbad Coastal Zone, and comprises approximately 230 acres of water surface, and additional upland marsh and wetland areas. The lagoon extends 1.7 miles inland from the coast, and is approximately .5 miles across, at its widest point. The lagoon consists of three distinct areas, as follows:

- (1) <u>Outer Lagoon</u>, comprising 66 acres of water, used as a cooling water source for the San Diego Gas & Electric Co. (SDG&E) power plant facility;
- (2) <u>Middle Lagoon</u>, containing 27 acres of water surface, used principally for passive recreation uses; and
- (3) <u>Inner Lagoon</u>, totals approximately 140 acres of water surface, used for active recreation activities. Additional wetland areas, containing environmentally sensitive habitats, are located at the extreme eastern end of the lagoon.

The separation of the lagoon into three areas is the result of the development of transportation corridors crossing the lagoon body. These include the construction of the railroad in the late 1800's, the bridging of the lagoon mouth by Pacific Coast Highway in 1910, and the construction of the I-5 freeway corridor in 1967.

Originally, the lagoon was an increasingly restricted salt water marsh, the result of accumulated sedimentation, and the absence of tidal flushing. Between 1952 and 1954, the San Diego Gas & Electric Company (SDG&E) removed approximately 310,000 cubic yards of sediment from the lagoon, restoring the lagoon to an average 10 foot depth, and opening the lagoon mouth to permanent tidal flushing. As noted in a report by the State Department of Fish and Game, the resultant deepening and tidal flushing created a new deep-water environment, supporting a wide variety of marine and terrestrial environments. The report goes on to state, "This environment, or ecosystem, contains a highly diverse flora and fauna that, in addition to making a more interesting and attractive lagoon and wetland, provides a wider range of recreational and educational use."<sup>1</sup>

<sup>&</sup>lt;sup>1</sup>Jack Bradshaw, <u>The Natural Resources of Agua Hedionda Lagoon</u>, (San Diego, California: U.S. Fish and Wildlife Service, June, 1976), p. 1.



### 2. <u>The California Coastal Act</u>

The California Coastal Act, originally passed as the <u>California Coastal Zone and</u> <u>Conservation Act</u> on November 7, 1972, and subsequently renewed as the <u>California</u> <u>Coastal Act of 1976</u> provides the basic policy framework upon which the Agua Hedionda Plan is based. The Coastal Act requires coastal counties and municipal jurisdictions to prepare Land Use and implementation programs for all lands within the California Coastal Zone.

The major policies, goals and priorities articulated in the <u>Coastal Act of 1976</u> are as follows:

**Basic Policies**:

- That the California Coastal Zone is a distinct and valuable resource of vital and enduring interest to all the people and exists as a delicately balanced ecosystem;
- That the permanent protection of the State's natural and scenic resources is a paramount concern to present and future residents of the State and nation;
- That to promote the public safety, health, and welfare and to protect public and private property, wildlife, marine fisheries, other ocean resources and the natural environment, it is necessary to protect the ecological balance of the coastal zone and prevent its deterioration and destruction; and
- That existing developed uses, and future developments that are carefully planned and, developed consistent with the policies of this division, are essential to the economic and social well-being of the people of this state and especially to working persons employed within the coastal zone.

### Basic Goals:

- Protect, maintain, and where feasible, enhance and restore the overall quality of the coastal zone environment and its natural and man-made resources.
- Assure orderly, balanced utilization and conservation of coastal zone resources taking into account the social and economic needs of the people of the State.
- Maximize public access to and along the coast and public recreational opportunities in the coastal zone consistent with sound resource conservation principles, a constitutionally protected right of private property owners.
- Assure priority for coastal-dependent and coastal-related development over other development on the coast.
- Encourage State and local initiatives and cooperation in preparing procedures to implement coordinated planning and development of mutually beneficial uses, including educational uses, in the coastal zone.

### Priorities:

The Coastal Act articulates land use priorities for the coastal zone. Highest priority is placed on the preservation and protection of natural resources, including environmentally sensitive habitat areas, wetlands and agricultural lands. The following lists Land Use/Development priorities defined by the Coastal Act:

- Preservation of natural resources and environmentally sensitive areas;
- Coastal dependent development (i.e., development requiring a site adjacent to the ocean to function);
- Public recreational uses;
- Visitor-serving commercial recreation; and
- Private residential, industrial and commercial development.
- 3. Carlsbad General Plan: Goals and Policies

The Carlsbad General Plan provides the broad guidelines and goals which shape and direct the future growth of the City.

The General Plan recognizes the unique environmental status of the lagoon and its environs, designating the entire shoreline, and a majority of the flood-plain area and the south shore properties as "open space." The General Plan further requires the development of a specific plan for the lagoon area, and designates the entire Agua Hedionda Plan area as a "special treatment area."

In order to provide consistency with other areas of the City, and to allow for the eventual integration of the contents of this Plan with the overall General Plan, the specific plan must address relevant aspects of the General Plan.

Major goals and policy groups of the Carlsbad General Plan relevant to the formulation of this Plan are summarized as follows:

### Land Use

- Preserve and enhance the environment, character and image of the City as a desirable residential, beach and open space-oriented community;
- Promote the economic viability of the agricultural and horticultural industries;
- Generate the development of commercial enterprises that support local industries, population and tourist trade;
- Encourage development only in those areas which can best support a change in land use without adverse impact;
- Protect and conserve natural resources, fragile ecological areas, unique natural assets and historically significant features of the community; and

Provide for an orderly balance of both public and private land uses within convenient and compatible locations throughout the City and ensure that all such uses - (type, amount, design and arrangement) - serve to protect and enhance the environment, character and image of the City.

### Open Space/Conservation

- Landforms. To protect the unique variety of landforms distinctive of the City's topography and to ensure that the development process considers and strives to preserve these landforms rather than to create an unnatural, uniform landscape.
- Outdoor Recreation. To conserve, develop, and utilize areas particularly suited for outdoor recreation by preserving areas of unique scenic, historical and cultural value and developing areas especially suited for active park and recreational purposes.
- Preservation of Natural Resources. To preserve natural resources by: protecting fish, wildlife and vegetation habitats; retaining the natural character of waterways, shoreline features, hillsides and scenic areas; safeguarding areas for scientific and educational research; respecting the limitations of our air and water resources to absorb pollution; and encouraging legislation that will assist in preserving these resources.
- Agricultural Lands. To regard agricultural land and prime soil as a natural resource and as a significant contrasting land use to the urbanized environment of the City.

### Geologic Hazards

The Geologic and Seismic Safety Element goal is to minimize the loss of life, injury to health and destruction of property in the City of Carlsbad by implementing necessary planning and development policy recommendations that give consideration to potential geologic and seismic occurrences and their long-range impact on the community.

### **Circulation**

- Coordinate the circulation plan with the development of the scenic route program (covered exclusively in the Scenic Highway Element) for the preservation and enhancement of the scenic qualities of selected corridors.
- Improve operational efficiencies of streets by using modern design standards and the latest available technology. Include provisions for emergency and public service vehicles.
- Construct each addition to the circulation system so that it will provide a usable link in the total system.

- Provide bikeways for school routes, commuter routes and recreational uses. Also, make provisions for bikeways in virtually all new major secondary and scenic roadways. Coordinate implementation of bikeways with Parks and Recreation Element.
- Encourage and assist in the planning and development of a regional mass transit system with other appropriate agencies.

### <u>Housing</u>

- Preservation. Preserve the neighborhood atmosphere, retain the identity of existing neighborhoods, maximize open space and ensure slope preservation.
- Choice. Ensure a variety of housing types, a choice of all economic ranges, wide range of housing types, apartments, townhouses, etc., different styles and price levels in a variety of locations.
- Housing Needs. Utilize programs to revitalize deteriorating areas or those with high potential for deterioration; and seek to provide low and moderate income housing.

### 4. <u>Environmental Impact Report</u>

The Environmental Impact Report (EIR) on the Agua Hedionda Local Coastal Plan was certified by the Carlsbad City Council on December 21, 1976. All mitigation measures recommended in the EIR were accepted by the Carlsbad City Council, and have been incorporated into this Plan. The Agua Hedionda EIR thoroughly documented and identified potential environmental impacts, and recommended an excellent mitigation program aimed at minimizing all potential adverse impacts. In the process of review, the EIR was well received and considered to be a thorough analysis of the proposed Plan. In an academic critique of the Plan, funded by the State Coastal Commission, an analysis of the EIR states, "The EIR adequately, if not excellently, assesses the natural resource values... and presents a reasonable analysis of impacts and mitigation measures."<sup>2</sup> A report on Agua Hedionda Lagoon by the State Department of Fish and Game concludes, "The EIR reflects the City of Carlsbad Planning Department's awareness and concern for the area's natural resources," and further states that, "The Specific Plan also enumerates thoroughly environmental impacts that cannot be avoided if the project is implemented, and many sound mitigation measures for those impacts identified."<sup>3</sup>

<sup>&</sup>lt;sup>2</sup> Christopher Onuf, <u>Guidelines for the Protection of the Natural Resources of California's Wetlands</u>, (University of California, Santa Barbara, May, 1979), P. 1-12.

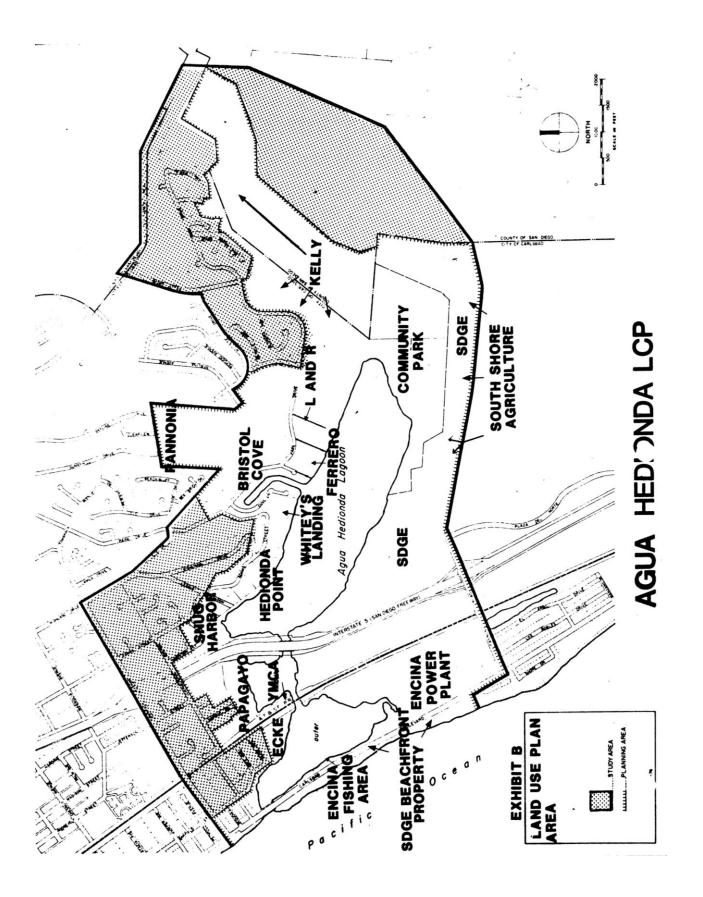
<sup>&</sup>lt;sup>3</sup>Jack Bradshaw, <u>The Natural Resources of Agua Hedionda Lagoon</u>, (San Diego, California: U.S. Fish and Wildlife Service, June, 1976), p. 8.

# III. LAND USE PLAN

This report comprises the Land Use Plan portion of the Agua Hedionda Local Coastal Plan. The Land Use Plan is made up of two primary components, (1) the Land Use Map and (2) the Land Use Text. The Map graphically depicts allowable land use activities, while the Text provides a written discussion of the Land Use Plan and contains policy statements. Subsequent to City and Coastal Commission review and approval of the Land Use Plan, the implementation(zoning/action programs) portion of the Agua Hedionda Plan will be developed. The Land Use Plan, together with the Implementation Program, will comprise a complete Local Coastal Program.

In developing the original Agua Hedionda Land Use Plan, an area larger than the Local Coastal Plan area was included in the study. This larger area ("study area") was included to take a more comprehensive look at potential environmental impacts and planning issues. Policy issues and Land Use discussion contained in this document pertain only to the Agua Hedionda Plan area (referred to as "planning area"). The remaining "study area" properties are under the jurisdiction of the Carlsbad Local Coastal Program, approved by the State Coastal Commission in June 1981. Exhibit "B" illustrates these areas, and designates parcels specifically addressed in the Plan.

Following certification of this plan by the City and Coastal Commission, periodic review will occur. The Coastal Act requires an evaluation of the Plan for effectiveness and the impact of changing conditions, at least every five years. Amendments to the certified plan may be processed similar to general plan amendments subject to the approval of the State Coastal Commission.



- 1. Land Use
- <u>Coastal Act Policies</u>

<u>30001</u>. That the California Coastal Zone is a distinct and valuable resource of vital and enduring interest to all the people and exists as a delicately balanced ecosystem.

That the permanent protection of the State's natural and scenic resources is a paramount concern to present and future residences of the State and nation.

That to promote the public safety, health, and welfare and to protect public and private property, wildlife, marine fisheries, and other ocean resources, and the natural environment, it is necessary to protect the ecological balance of the coastal zone and prevent its deterioration and destruction.

That existing developed uses, and future developments that are carefully planned and developed consistent with the policies of this division, are essential to the economic and social well-being of the people of this State and especially to working persons employed within the coastal zone. (Amended by Cal. Stats. 1979, Ch. 1090.)

Discussion

The Agua Hedionda Lagoon is somewhat unique in its status as a multiple-use wetland area. The lagoon provides an extensive range of water-related passive and active recreational uses, as well as providing habitat for a wide variety of marine and terrestrial life forms. It is this diversity of activities upon which fundamental land use policies are based. The land use plan recognizes that a balance must be maintained which provides for continuance and expansion of recreational opportunities, while protecting the integrity of environmentally sensitive habitat areas.

Existing land uses within the plan area include a variety of residential, commercial and recreational uses. The north shore includes a range of residential densities, commercial and semi- public recreation uses, and large areas of undeveloped property. The south shore blufftop area, east of the I-5 freeway, is primarily in agricultural production. The SDG&E power facility occupies the entire south shore west of the freeway, and the eastern end of the lagoon contains extensive wetland and floodplain areas.

The lagoon provides for a wide range of water related uses, including aquaculture, boating, water skiing, fishing and wildlife habitat. The outer lagoon is used primarily for fishing, and provides cooling water for the SDG&E power facility. The middle lagoon is used for sailing and swimming. The western half of the inner lagoon is used for power boating and water skiing, while the eastern end of the lagoon contains environmentally sensitive wetland and habitat areas.

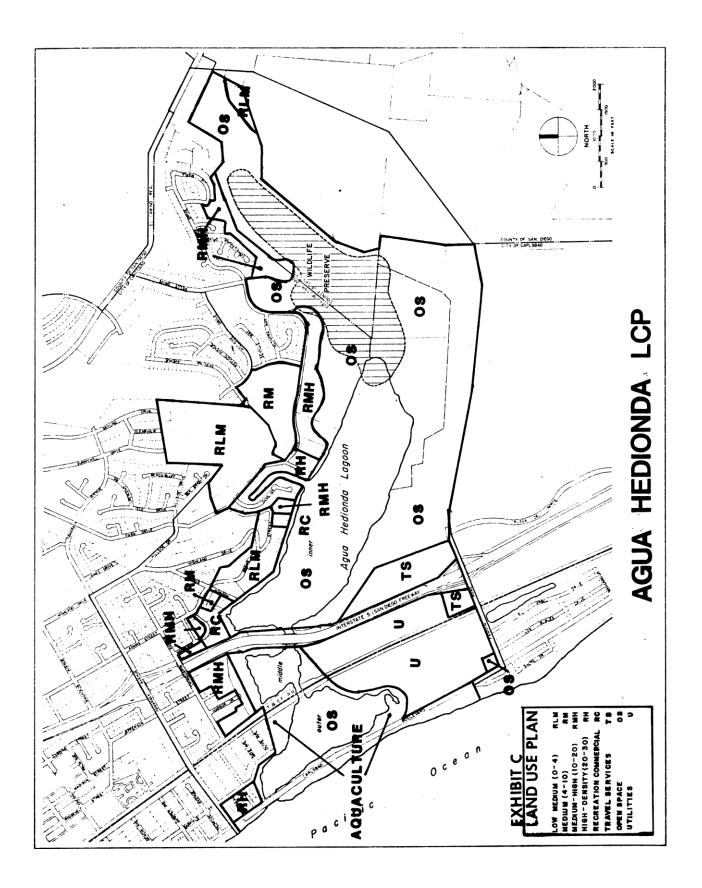
The land use categories and residential density ranges utilized in the land use map and policy statements are based on those contained in the Carlsbad General Plan. This provides for consistency between the Agua Hedionda Plan and the General Plan, and allows for eventual

integration of the two documents. Zoning ordinances and designations will be developed in the implementation phase of the Agua Hedionda Land Use Plan.

The various densities of residential uses indicated on the map will be modified in actual practice by several considerations. Reservations of public access easements, preservation of defined view-corridors, and limitations on grading are all factors that will tend to reduce the potential yield of living units per acre. Projects within the areas designated RM, RMH, and RH which exceed the minimum guaranteed General Plan density will be subject to additional review by the City Council. The Council may allow up to the maximum General Plan density only if the necessary public facilities are available to serve the project, the higher density will not adversely impact the surrounding areas, and the development provides unique onsite amenities, public recreational opportunities, preserves/enhances unique geological environmental features, or provides affordable housing.

Land use designations, must be considered in conjunction with other sections of this plan. Certain parcels, because of unique environmental or ecological considerations, will be limited for development in some ways that are not applicable to other parcels having the same use designation. For the most part, these limitations, requiring a greater degree of creativity on the part of the land planner, can be an asset rather than a liability to the owner, since their purpose is to enhance desirable features of the land and the natural environment.

- Policies
  - <u>1.1</u> Land uses in the Agua Hedionda Plan area shall be consistent with those indicated on the Land Use Map (Exhibit C).



- 1.2 That portion of the <u>"Kelly" property</u> containing wetland areas shall be designated as open space (Exhibit D) consistent with maintenance of the natural resources of the wetlands and floodplain area. Permitted uses shall include maintenance and extension of utility transmission and distribution systems, agriculture, outdoor plant nurseries, fish hatcheries, driving ranges, archery ranges, hiking and equestrian trails, apiaries, or other non-intensive recreational, scientific or educational uses compatible with resource values. No permanent structures or impermeable surfacing or filling shall be permitted within the 100-year floodplain. Any development of the property shall be subject to regulation by conditional use permit and shall be subject to the approval of the State Department of Fish and Game.
- <u>1.3</u> Development of the <u>"L and R" property shall be regulated as follows:</u>
  - a) That portion of the site agreed upon by the State Lands Commission as developable shall be permitted a maximum of 60 units of residential use (reference: State Lands Commission agenda item W503.988, 11/23/81). The developable portion of the site shall be designated RMH (10-20 units/acre), and the remainder of the site shall be designated open space (OS).

Development of the site should reflect the lower limit of the RMH range, and should be designed to "step down" development intensity away from Bristol Cove.

- b) Beyond the south and eastern perimeter of the developable portion of the site an area of 100 feet in width shall remain undeveloped for the purpose of providing a buffer between development and environmentally sensitive areas. As a condition of development, the perimeter of the developable area shall be maintained/ improved in a manner to prohibit uncontrolled access into the buffer area. Any landscaping, access control or other minor improvements in the buffer area shall be subject to the approval of the State Department of Fish and Game. Maintenance of the buffer area shall be the responsibility of the homeowners association.
- c) The area beyond the developable portion of the property and buffer area shall be dedicated in fee or easement to the State Department of Fish and Game, Coastal Conservancy, State Lands Commission, or other appropriate public agency. Access to this area shall be restricted to scientific, educational or other uses consistent with resource management in a manner acceptable to the State Department of Fish and Game.
- <u>1.4</u> Development of the <u>"Ferrero" property</u> shall be regulated as follows:
  - a) The area determined by the State Lands Commission to be developable shall be designated RMH (10-20 units per acre). The remainder of the site shall be designated Open Space (OS).
  - b) Beyond the southern perimeter of the developable portion of the site, an area of 100 feet in width shall remain undeveloped for the purpose of providing a buffer between development and environmentally sensitive areas. The perimeter of the developable area shall be maintained/improved in a manner to prohibit

uncontrolled access into the buffer area. Private recreation and landscape improvements in the buffer area shall be made in consultation with the State Department of Fish and Game. Maintenance of the buffer area shall be the responsibility of the homeowners association.

- c) The area beyond the developable portion of the property and the buffer area shall be dedicated in fee or easement to an appropriate public agency. Access to this area shall be restricted to scientific, educational or other uses consistent with resource management in a manner acceptable to the State Department of Fish and Game.
- <u>1.5</u> The <u>Hedionda Point</u> area between the Hoover Street extension and Whitey's Landing shall be designated RLM (0-4 units per acre).
- <u>1.6</u> To enhance public recreation activities, the area between Snug Harbor and Hoover Street shall be designated RC, for recreational commercial use.
- <u>1.7</u> The area designated "<u>Community Park</u>" shall be zoned open space (OS). Uses in this area shall be regulated by the open space zone and shall be sited so that there are no significant adverse impacts on agricultural lands, wildlife habitats and environmentally sensitive areas.
- <u>1.8</u> The "<u>Ecke</u>" property shall be regulated as follows:
  - a) The primary use of the site shall be aquaculture. Other coastal dependant and visitor-serving commercial uses shall be allowed, provided they occupy no more than 50% of the site.
  - b) As secondary uses, in the interim period while aquaculture alternatives are being studied, other uses may be permitted which would necessitate minimal site disturbance or capital investment, including active recreation (fishing, tent camping, etc.), beach access parking, short-term recreational vehicle parking, and temporary accessory commercial facilities (bait-and-tackle shop, food concession, etc.);
  - c) All uses shall be regulated by conditional use permit. All proposed uses shall be conditioned to provide all access improvements required by this plan, and shall provide peripheral landscaping which at maturity will screen all objectionable improvements (i.e., aquaculture facility, outside storage, parking areas, etc.) as viewed from Carlsbad Boulevard.
- <u>1.9</u> Building height shall be limited to a maximum of 35 feet. Building setbacks and lot coverage shall be regulated by the applicable zoning designation, except as specifically modified in this plan.
- 1.10 The 45 acre parcel owned by SDG&E located on the south shore immediately east of the freeway shall be designated TS, Travel Services. Conversion of the property to commercial development shall be subject to a future specific plan and the applicable policies relating to agricultural conversion. A future specific plan will be required by the City for development of the property.

### 2. AGRICULTURE

### <u>Coastal Act Policies</u>

<u>30241.</u> The maximum amount of prime agricultural land shall be maintained in agricultural production to assure the protection of the areas' agricultural economy, and conflicts shall be minimized between agricultural and urban land through all of the following:

- a) By establishing stable boundaries separating urban and rural areas, including, where necessary, clearly defined buffer areas to minimize conflicts between agricultural and urban land uses.
- b) By limiting conversions of agricultural lands around the periphery of urban areas to the lands where the viability of existing agricultural use is already severely limited by conflicts with urban uses and where the conversion of the lands would complete a logical and viable neighborhood and contribute to the establishment of a stable limit to urban development.
- c) By developing available lands not suited for agriculture prior to the conversion of agricultural lands.
- d) By assuring that public service and facility expansions and non-agricultural development do not impair agricultural viability, either through increased assessment costs or degraded air and water quality.
- e) By assuring that all divisions of prime agricultural lands, except those conversions approved pursuant to subdivision (b) of this section, and all development adjacent to prime agricultural lands shall not diminish the productivity of such prime agricultural lands.

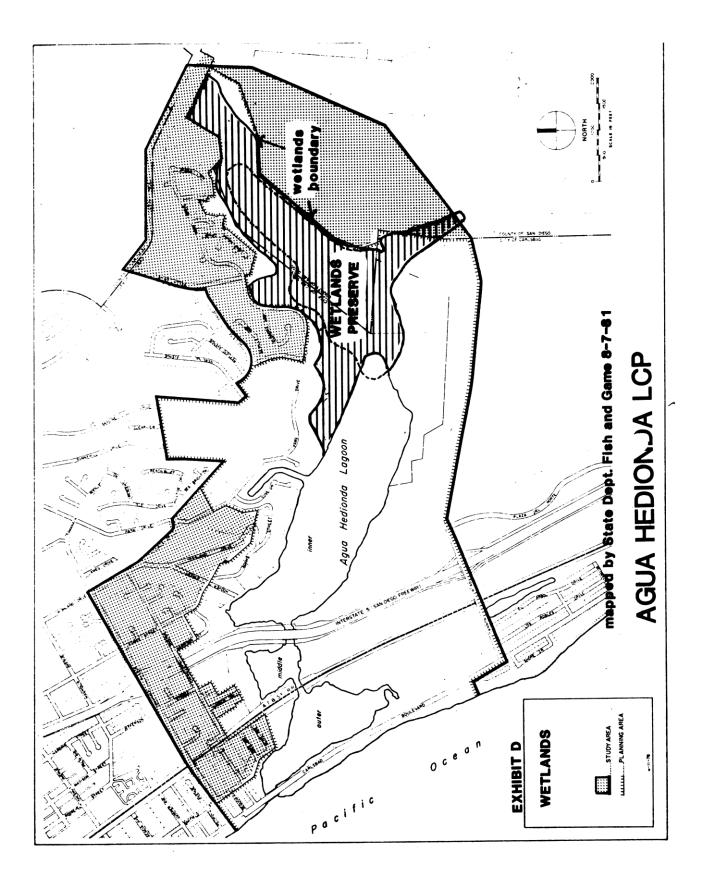
<u>30242</u>. All other lands suitable for agricultural use shall not be converted to non-agricultural uses unless (1) continued or renewed agricultural use is not feasible, or (2) such conversion would preserve prime agricultural land or concentrate development consistent with Section 30250. Any such permitted conversion shall be compatible with continued agricultural use on surrounding lands.

Discussion

Agriculture in the Agua Hedionda area is dependent upon a wide range of factors. The soil resource is not as ideal as that in other parts of the State but is well-suited to the existing agricultural operations. Climate is the major factor which has determined the success of the area's agriculture since it allows production during months when agriculture is precluded in competing areas. Water is a critical factor, and both direct and indirect energy costs contribute significantly to agricultural costs. Labor also represents a substantial proportion of costs; its future depends to a large extent on government policies toward undocumented aliens. Access to certain Carlsbad agricultural areas is difficult during certain times of the year. Improvement of access would involve a trade-off between production gains from better access and the potential for increased vandalism.

Agricultural activities in the plan area are limited to south shore properties. This area is contiguous with other large agricultural lands to the south and east.

- Policies
  - <u>2.1</u> Conversion of agricultural property shall be consistent with Coastal Act policies, and the policies of this plan.
  - 2.2 The south shore agricultural lands shall be designated "Open Space". This area shall be zoned "Exclusive Agriculture" in the implementation phase of the plan.
  - <u>2.3</u> Conversion of the 45-acre SDG&E south shore property shall be subject to the following conditions:
    - a) Prior to development SDG&E shall record a permanent open space easement over the remaining agricultural lands in favor of the City of Carlsbad. Said easement shall limit uses to agriculture, utility right-of-way and maintenance, roadways, and recreation trails that do not interfere with agricultural operations.
    - b) SDG&E shall provide a written report demonstrating to the satisfaction of the City, that preservation of the site is not necessary to assure reasonable expansion opportunities for the Encina Power Plant in accordance with Coastal Act Section 30413(b), and that future expansion could reasonably be accommodated at the present power plant site. Said report shall be a requirement of a future specific development plan for the property.
    - c) Prior to issuance of a permit for development of the parcel, the owner shall make a portion of the site available for development as a public recreational use if the City finds that current or future recreational needs require the development of such uses in the south shore portion of the Land Use Plan area.
    - d ) In the event that the Carlsbad Local Coastal Plan is amended to allow for a Citysponsored agricultural program, SDG&E may apply for inclusion in the amended program.



# 3. ENVIRONMENTALLY SENSITIVE HABITATS, WATER AND <u>MARINE RESOURCES</u>

### <u>Coastal Act Policies</u>

<u>30230.</u> Marine resources shall be maintained, enhanced, and, where feasible, restored. Special protection shall be given to areas of special biological or economic significance. Uses of the marine environment shall be carried out in a manner that will sustain the biological productivity of coastal waters and that will maintain healthy populations of all species of marine organisms adequate for long-term commercial, recreational, scientific, and educational purposes.

<u>30231.</u> The biological productivity and the quality of coastal waters, streams, wetlands, estuaries, and lakes appropriate to maintain optimum populations of marine organisms and for the protection of human health shall be maintained, and, where feasible, restored through, among other means, minimizing adverse effects of wastewater discharges and entrainment, controlling runoff, preventing depletion of groundwater supplies and substantial interference with surface water flow, vegetation buffer areas that protect riparian habitats, and minimizing alteration of natural streams.

Channelizations, dams, or other substantial alterations of rivers and streams shall incorporate the best mitigation measures feasible, and be limited to (1) necessary water supply projects, (2) flood control projects where no other method for protecting existing structures in the floodplain is feasible and where such protection is necessary for public safety or to protect existing development, or (3) developments where the primary function is the improvement of fish and wildlife habitat.

### 30240.

- a) Environmentally sensitive habitat areas shall be protected against any significant disruption of habitat values, and only uses dependent on such resources shall be allowed within such areas.
- b) Development in areas adjacent to environmentally sensitive habitat areas and parks and recreation areas shall be sited and designed to prevent impacts which would significantly degrade such areas, and shall be compatible with the continuance of such habitat areas.
- <u>30233.</u> Diking, filling or dredging of waterways; erosion control
  - a) The diking, filling, or dredging of open coastal waters wetlands, estuaries, and lakes shall be permitted in accordance with other applicable provisions of this division, where there is no feasible less environmentally damaging alternative, and where feasible mitigation measures have been provided to minimize adverse environmental effects, and shall be limited to the following:

- (1) New or expanded port, energy, and coastal-dependent industrial facilities, including commercial fishing facilities.
- (2) Maintaining existing, or restoring previously dredged, depths in existing navigational channels, turning basins, vessel berthing and mooring areas, and boat launching ramps.
- (3) In wetland areas only, entrance channels for new or expanded boating facilities; and in a degraded wetland, identified by the Department of Fish and Game pursuant to subdivision (b) of Section 30411, for boating facilities if, in conjunction with such boating facilities, a substantial portion of the degraded wetland is restored and maintained as a biologically productive wetland. The size of the wetland area used for boating facilities, including berthing space, turning basins, necessary navigation channels, and any necessary support service facilities shall not exceed 25 percent of the degraded wetland.
- (4) In open coastal waters, other than wetlands, including streams, estuaries, and lakes, new or expanded boating facilities and the placement of structural pilings for public recreational piers that provide public access and recreational opportunities.
- (5) Incidental public service purposes, including, but not limited to, burying cables and pipes or inspection of piers and maintenance of existing intake and outfall lines.
- (6) Mineral extraction, including sand for restoring beaches, except in environmentally sensitive areas.
- (7) Restoration purposes.
- (8) Nature study, aquaculture, or similar resource-dependent activities.
- b) Dredging and spoils disposal shall be planned and carried out to avoid significant disruption to marine and wildlife habitats and water circulation. Dredge spoils suitable for beach replenishment should be transported for such purposes to appropriate beaches or into suitable longshore current systems.
- c) In addition to the other provisions of this section, diking, filling, or dredging in existing estuaries and wetlands shall maintain or enhance the functional capacity of the wetland or estuary. Any alternation of coastal wetlands identified by the Department of Fish and Game, including, but not limited to, the 19 coastal wetlands identified in its report entitled, "Acquisition Priorities for the Coastal Wetlands of California," shall be limited to very minor incidental public facilities, restorative measures, nature study, commercial fishing facilities in Bodega Bay, and development in already developed parts of south San Diego Bay, if otherwise in accordance with this division.

For the purposes of this section, "commercial fishing facilities in Bodega Bay" means that not less than 80 percent of all boating facilities proposed to be developed or improved, where such improvement would create additional berths in Bodega Bay, shall be designed and used for commercial fishing activities.

d) Erosion control and flood control facilities constructed on watercourses can impede the movement of sediment and nutrients which would otherwise be carried by storm runoff into coastal waters. To facilitate the continued delivery of these sediments to the littoral zone, whenever feasible, the material removed from these facilities may be placed at appropriate points on the shoreline in accordance with other applicable provision of this division, where feasible mitigation measure have been provided to minimize adverse environmental effects. Aspects that shall be considered before issuing a coastal development permit for such purposes are the method of placement, time of year of placement, and sensitivity of the placement area. [Amended, Chapter 454, Statutes of 1983]

### Discussion

The Agua Hedionda Lagoon comprises about 230 acres of water surface and additional wetland and upland habitat areas. The lagoon was originally an increasingly restricted salt marsh habitat, until it was dredged and opened to tidal action in 1952 to 1954. The resulting deepening and tidal flushing created a new environment which now supports a wide range of marine and terrestrial habitats, as well as recreational uses.

Agua Hedionda Lagoon is unique in that it is relatively free from the serious problems that plague other coastal wetlands. "Adequate tidal flushing, a pattern of land ownership that favors maintenance of large open space areas and a concerned city and public, are the main reasons for the unique status," according to a report by the State Department of Fish and Game.<sup>44</sup>

At the east end of the lagoon are the remnants of a once extensive salt marsh, with approximately 100 acres each of marsh and mudflats, interspersed with salt flats and alluvial fan. The State Department of Fish and Game describes this area as follows:

"The salt marsh and upland environs are generally in a disturbed and degraded condition, and support a typical, but depauperate, flora and fauna."<sup>5</sup>

The lagoon supports approximately 55 species of water-related birds, and extensive colonies of eel grass. The eel grass beds, located in depths up to 10 feet in all three sections of the lagoon, are of special concern in that they help maintain the stability of the lagoon floor and shoreline, provide large amounts of organic matter for grazing marine species, and shelter for many species of fish and invertebrates.

<sup>&</sup>lt;sup>4</sup> Bradshaw, <u>loc. cit</u>., p. 102.

<sup>&</sup>lt;sup>5</sup> <u>Ibid</u>., p. 6.

Agua Hedionda Lagoon has been identified as one of nineteen California coastal wetlands for acquisition by the State Department of Fish and Game. In addition to the water body of the lagoon, extensive wetland areas at the east end of the lagoon have been mapped by Fish and Game. According to the California Coastal Act, wetlands are defined as "land which may be covered periodically or permanently with shallow water, and include saltwater marshes, freshwater marshes, open or closed brackish water."<sup>6</sup> Wetlands are generally identified by the presence of certain indicator plant species and hydric soil conditions.

Policies

<u>3.1</u> <u>Kelly Property</u>. No development shall occur within the boundaries of the Wetland Preserve except to the extent necessary for resource maintenance and resource management, or as approved by the State Department of Fish and Game. All allowable development within the Wetland Preserve shall be consistent with Section 30233 of the Coastal Act. No development shall occur within wetlands that are outside of the Wetland Preserve except to the extent such development is consistent with Section 30233 of the Coastal Act. Any wetlands outside of the preserve boundaries shall be delineated as part of the coastal development permit process prior to development approval.

- a) A buffer strip of at least 100 feet in width shall be maintained in a natural condition around the perimeter of all delineated wetlands to protect the functions and values of wetlands. The width of the buffer may be increased as determined on a case by case basis, in consultation with the State Department of Fish and Game, taking into consideration the type and size of development, the sensitivity of the wetland resources to detrimental edge effects, natural features such as topography, and the functions and values of the wetland, including the need for upland transitional habitat. In no case shall a buffer of less than 100 feet in width be permitted.
- b) Fencing shall be required near or adjacent to improved pedestrian and vehicular travelways to prevent uncontrolled access of persons or domestic animals into the wetland or environmentally sensitive areas; and
- c) No vehicle, pedestrian, or equestrian access shall be permitted within either the wetlands, environmentally sensitive habitat areas, and buffer areas, except for resource management, passive recreational uses and educational purposes. Access improvements shall be permitted only within the upper half of the required buffer.
  - 3.1.2 Landscaping Requirements

Landscaping shall be utilized as a visual buffer and be compatible with the surrounding native vegetation and preserved open space. All development shall be required to identify and implement a landscape plan that provides for the installation of plant species that are native or non-invasive and drought tolerant to the maximum extent feasible. Ornamental (non-invasive) vegetation shall be permitted within the interior of residential subdivisions only.

<sup>&</sup>lt;sup>6</sup> California State Coastal Commission, <u>Interpretive Guidelines</u>, p. 4.

<u>3.2</u> The wetland areas mapped by the State Department of Fish and Game shall be acquired by an appropriate management agency subject to the availability of funding. Methods of acquisition of those wetlands east of I-5 shall be thoroughly explored by the city, Coastal Conservancy, State Department of Fish and Game, and property owners. Methods to be considered shall include:

- a) Acquisition through purchase by the Coastal Conservancy, Department of Fish and Game, or other appropriate State or Federal agency.
- b) Acquisition through dedication in fee or through easement.
- c) Acquisition through transfer of development rights, or development agreement.

<u>3.3</u> Maintenance dredging and channel alteration must be performed in a manner consistent with the applicable sections of the Coastal Act. All dredging activities will require a permit from the Army Corps of Engineers with review by appropriate agencies, including the Department of Fish and Game, U.S. Fish and Wildlife, etc. In addition, a Department of Fish and Game 1601-03 permit may be required.

3.4 A program for monitoring the eel grass beds in the Inner Lagoon, for the purpose of determining the need for protective measures, shall be carried out by the Department of Fish and Game in consultation with the City of Carlsbad, prior to dredging of the middle or inner lagoons.

3.5 Wetlands mapping by the Department of Fish and Game shall be further analyzed to delineate degraded wetlands capable of restoration.

<u>3.6</u> The implementation phase of the LCP shall include specific provisions for assuring protection of wetlands in the design of adjacent new development, including provision of adequate buffer areas, protective fencing, revegetation, etc.

<u>3.7</u> Utility transmission and distribution facilities shall be allowed in wetland areas, provided that maintenance and construction of such improvements does not adversely impact environmentally sensitive areas and is consistent with Coastal Act Policies.

### 3.8 L and R Property

a) Beyond the south and eastern perimeter of the developable portion of the site an area of 100 feet in width shall remain undeveloped for the purpose of providing a buffer between development and environmentally sensitive areas. As a condition of development, the perimeter of the developable area shall be maintained/improved in a manner to prohibit uncontrolled access into the buffer area. Any landscaping, access control or other minor improvements in the buffer area shall be subject to the approval of the State Department of Fish and Game. Maintenance of the buffer area shall be the responsibility of the homeowners association.

b) The area beyond the developable portion of the property and buffer area shall be dedicated in fee or easement to the State Department of Fish and Game, Coastal Conservancy, State Lands Commission, or other appropriate public agency. Access to this area shall be restricted to scientific, educational or other uses consistent with resource management in a manner acceptable to the State Department of Fish and Game.

3.9 A buoy system shall be constructed and maintained by the City of Carlsbad, restricting boat usage from the eastern end of the lagoon.

<u>3.10</u> All development or uses within the 100-year floodplain shall adhere to the provisions of the Carlsbad Floodplain Zone Ordinance, except as specifically modified by this plan.

<u>3.11</u> Upon adoption of the Agua Hedionda Plan, the City shall request the County Assessor to reassess properties designated as wetland or wildlife preserve areas. Reassessment should be based upon the exceptional development restrictions placed on such properties.

3.12 Landscaping shall be utilized as a visual buffer and be compatible with the surrounding native vegetation and preserved open space. All development shall be required to identify and implement a landscaping plan that provides for installation of plant species that are native or non-invasive and drought tolerant to the maximum extent feasible. Ornamental (non-invasive) vegetation shall be permitted within the interior of residential subdivisions only.

<u>3-13</u> Protection of Sensitive Native Vegetation Areas

The Carlsbad Habitat Management Plan (HMP) is a comprehensive, citywide program to identify how the city, in cooperation with federal and state agencies, can preserve the diversity of habitat and protect sensitive biological resources within the city and the Coastal zone.

The HMP has been prepared as part of the San Diego County Multiple Habitat Conservation Program (MHCP). The MHCP will establish a coordinated habitat preserve system to protect listed species and rare native vegetation while accommodating regional development needs. The HMP provides a comprehensive plan for creation and management of proposed preserve areas in the coastal zone, along with appropriate criteria for development requirements and delineation of development/preservation boundaries. The creation of an effective habitat preserve requires a careful balancing of acquisition, preservation and mitigation requirements, as well as enforceable monitoring, remediation and an adequately funded maintenance program for the preserve area.

Section 30240(a) of the Coastal Act establishes a specific mandate for resource preservation. It states, in part, "(e)nvironmentally sensitive habitat areas shall be protected against any significant disruption of habitat values..." Environmentally sensitive habitat area (ESHA) is defined in Section 30107.5 of the Coastal Act as "any area in which plant of animal life or their habitats are either rare or especially valuable because of their special nature or role in an ecosystem and which could be easily disturbed or degraded by human activities and developments."

The regional nature of the habitat preservation effort sets the MHCP and HMP apart from other plans affecting ESHA, where the noncomprehensive nature of the plans and lack of regional resource protection standards require more stringent limitations to coastal ESHA impacts for individual sites. The clustering and concentration of development away from sensitive areas that will result from the proposed standards contained in the HMP and identified in the policies below will provide a larger, more contiguous preserve area than if development on the same properties were to be approved on a lot-by-lot basis.

### 3-13-1.1 Habitat Management Plan

The document titled "Habitat Management Plan for Natural Communities in the City of Carlsbad, December 1999 with Two Addenda" (hereafter referred to as HMP) is incorporated herein by reference. The Second Addendum dated December, 2002 contains additional conservation standards and habitat protection policies that apply within the Coastal Zone. The HMP has been developed so as to implement and be consistent with all other provisions of this LCP, as amended. Any changes to the HMP that affect development within the coastal zone (including, but not limited to, changes to mitigation requirements) shall be certified by the Coastal Commission as LCP amendments prior to becoming effective.

### 3-13-1.2 Environmentally Sensitive Habitat Areas (ESHA)

Pursuant to Section 30240 of the California Coastal Act, environmentally sensitive habitat areas, as defined in Section 30107.5 of the Coastal Act, shall be protected against any significant disruption of habitat values, and only uses dependent on those resources shall be allowed within those areas.

### 3-13-1.3 Coastal Sage Scrub

Coastal Sage Scrub is a resource of particular importance to the ecosystems of the Coastal Zone, due in part to the presence of the Coastal California gnatcatcher (Federal Threatened) and other species. Properties containing Coastal Sage Scrub shall conserve a minimum 67% of the Coastal Sage Scrub and 75% of the gnatcatchers onsite. Conservation of gnatcatchers shall be determined in consultation with the wildlife agencies.

### 3-13-1.4 Oak Woodland

An oak woodland is a closed to relatively open stand of trees within which a dominant tree species is a species of oak. In coastal southern California, that species is generally Coast Live Oak (Quercus agrifolia), which is commonly found on slopes and riparian situations. Shrubs vary from occasional to common, and the herb layer is often continuous and dominated by a variety of annual grasses.

### 3-13-1.5 Streams

A stream is a topographical feature with a clear bed and bank that periodically conveys water.

### 3-13-1.6 Ephemeral Drainages and Ephemeral Streams

Ephemeral drainages and ephemeral streams are topographic features that convey water, but only during and shortly after rainfall events in a typical year.

### 3-13-1.7 Wetlands

Pursuant to California Public Resources Code Section 30121 and Title 14, California Code of Regulations Section 13577(b), 'wetland' means lands within the coastal zone which may be covered periodically or permanently with shallow water and include saltwater marshes, freshwater marshes, open or closed brackish water marshes, swamps, mudflats and fens. Wetland shall include land where the water table is at, near or above the land surface long enough to promote the formation of hydric soils or to support the growth of hydrophytes, and shall also include those types of wetlands where vegetation is lacking and soil is poorly developed or absent as a result of frequent and drastic fluctuations of surface water levels, wave action, water flow, turbidity or high concentrations of salts or other substances in the substrate. A preponderance of hydric soils or a preponderance of wetland indicator species shall be considered presumptive evidence of wetland conditions.

Wetlands shall be delineated following the definitions and boundary descriptions in Section 13577 of the California Code of Regulations.

Pursuant to California Public Resources Code Section 30233, no impacts to wetlands shall be allowed except as provided in that Section.

### 3-13-1.8 Wetland Mitigation Requirements

If impacts to wetlands are allowed consistent with Policy 3-13-1.7, mitigation shall be provided at a ratio of 3:1 for riparian impacts and 4:1 for saltwater or freshwater wetland or marsh impacts.

### 3-13-1.9 No Net Loss of Habitat

There shall be no net loss of Coastal Sage Scrub, Maritime Succulent Scrub, Southern Maritime Chaparral, Southern Mixed Chaparral, Native Grassland and Oak Woodland within the Coastal Zone of Carlsbad. Mitigation for impacts to any of the habitat types, when permitted, shall include a creation component that achieves the no net loss standard. Substantial restoration of highly degraded areas (where effective functions of the habitat type have been lost) may be substituted for creation subject to the consultation and concurrence of the U.S. Fish and Wildlife Service and the California Department of Fish and Game (wildlife agencies). The Coastal Commission shall be notified and provided an opportunity to comment upon proposed substitutions of substantial restoration for the required creation component. Development shall be consistent with Policy 3-13-1.2 of this section, unless proposed impacts are specifically identified in the HMP; these impacts shall be located to minimize impacts to Coastal Sage Scrub and maximize protection of the Coastal California gnatcatcher and its habitat.

### 3-13-1.10 Upland Habitat Mitigation Requirements

Where impacts to the habitats stated in 3-13-1.9 are allowed, mitigation shall be provided as follows:

- a. The no net loss standard shall be satisfied as stated in 3-13-1.9. Typically this will consist of creation of the habitat type being impacted (or substantial restoration where allowed) at a ration of at least 1:1 as provided in the HMP.
- b. Onsite preservation is not eligible for mitigation credit in the coastal zone except as provided in subsection g. below.
- c. Impacts to Coastal Sage Scrub shall be mitigated at an overall ratio of 2:1 with the creation component satisfying half of the total obligation. The remainder of the mitigation obligation shall be satisfied pursuant to the provisions of the HMP.
- d. Impacts to Southern Maritime Chaparral or Maritime Succulent Scrub shall be mitigated at an overall ratio of 3:1, with the creation component satisfying one-third of the total obligation. The remainder of the mitigation obligation shall be satisfied pursuant to the provisions of the HMP.
- e. Impacts to Southern Mixed Chaparral, Native Grassland and Oak Woodland shall be mitigated respectively at ratios of 1:1, 3:1 and 3:1, with the creation component satisfying the obligation or one-third of the total obligation. The remainder of the mitigation obligation shall be satisfied pursuant to the provisions of the HMP.
- f. Mitigation for impacts within the coastal zone should be provided within the coastal zone, if possible, particularly the 1:1 creation component, in order to have no net loss of habitat within the coastal zone. Mitigation measures on land outside the Coastal Zone may be acceptable if such mitigation would clearly result in higher levels of habitat protection and value and/or would provide significantly greater mitigation ratios, and the mitigation area is part of the HMP. Land area inside and outside the coastal zone which serves as mitigation for habitat impacts in the coastal zone shall be permanently retired from development potential and secured as part of the HMP preserve management plan as a condition of development approval.
- g. Onsite or off-site open space preserve areas may be utilized to satisfy required mitigation for habitat impacts associated with development if the preserve areas are disturbed and suitable for restoration or enhancement, or they are devoid of habitat value and therefore suitable for the 1:1 mitigation component requiring creation or substantial restoration of new habitat. Substantial restoration is restoration that has the effect of qualitatively changing habitat type and may meet the creation requirement if it restores habitat type that was historically present, but has suffered habitat conversion or such extreme degradation that most of the present dominant species are not part of the original vegetation. Substantial restoration contrasts with enhancement activities, which include

weeding, or planting within vegetation that retains its historical character, and restoration of disturbed areas to increase the value of existing habitat which may meet other mitigation requirements pursuant to the HMP.

- h. Habitat mitigation requirements other than the creation or substantial restoration component may be partially or wholly fulfilled by acquisition of existing like habitat and/or retirement of development credits on existing like habitat with permanent preservation as part of the HMP preserve management plan.
- i. All mitigation areas, onsite and offsite, shall be secured with a conservation easement in favor of the wildlife agencies. In addition, a preserve management plan shall be prepared for the mitigation areas, to the satisfaction of the City, the wildlife agencies and the Coastal Commission. The preserve management plan shall ensure adequate funding to protect the preserve as open space and to maintain the biological values of the mitigation areas in perpetuity. Management provisions and funding shall be in place prior to any impacts to habitat. At a minimum, monitoring reports shall be required as a condition of development approval after the first and third year of habitat mitigation efforts. The preserve management plan shall be incorporated into the Implementation Plan of the LCP through and LCP Amendment within one year of Commission certification of the HMP as part of the certified LCP.
- j. If any conflict should arise between Policies of the LCP and the provisions of the HMP, the LCP shall take precedence.

### 3-13-1.11 Highly Constrained Properties

There are properties in the Coastal Zone that are entirely or almost entirely constrained by environmentally sensitive habitat area (ESHA). In these cases, one of the following additional standards shall apply:

- a. If more than 80% of the property by area is conserved with ESHA at lease 75% of the property shall be conserved, OR
- b. If the City, with the concurrences of the wildlife agencies and the Coastal Commission through an LCP amendment, approved a Hardline preserve boundary for any of the above-described properties as part of the HMP, then the amount of onsite preservation as identified in the Hardline boundary shall apply.
- 3-13-1.12 Buffers and Fuel Modification Zones

Buffers shall be provided between all preserved habitat areas and development. Minimum buffer widths shall be provided as follows:

- a. 100 feet for wetlands
- b. 50 feet for riparian areas

c. 20 feet for all other native habitats (coastal sage scrub, southern maritime chaparral, maritime succulent scrub, southern mixed chaparral, native grassland, oak woodland).

Buffer widths shall be measured from the edge of preserved habitat nearest the development to the closest point of development. For wetlands and riparian areas possessing an unvegetated bank or steep slope (greater than 25%), the buffer shall be measured from the top of the bank or steep slope rather than the edge of habitat, unless there is at least 50 feet between the riparian or wetland area and the toe of the slope. If the toe of the slope is less that 50 feet from the wetland or riparian area, the buffer shall be measured from the top of the slope.

Any proposed reductions in buffer widths for a specific site shall require sufficient information to determine that a buffer of lesser width will protect the identified resources. Such information shall include, but is not limited to, the size and type of the development and/or proposed mitigation (such as planting of vegetation or the construction of fencing) that will also achieve the purposes of the buffer. The California Department of Fish and Game, the U.S. Fish and Wildlife Service, and the Coastal Commission staff shall be consulted in such buffer determinations.

No development, grading or alterations, including clearing of vegetation, shall occur in the buffer area, except for:

a. Fuel modification Zone 3 to a maximum of 20 feet for upland and non-riparian habitat. No fuel modification shall take place within 50 feet of riparian area, wetlands or oak woodland.

b. Recreation trails and public pathways within the first 15 feet of the buffer closest to the development, provided that construction of the trail or pathway and its proposed use is consistent with the preservation goals for the adjacent habitat, and that appropriate measures are taken for physical separation from sensitive areas.

Buffer areas that do not contain native habitat shall be landscaped using native plants. Signage and physical barriers such as walls or fences shall be required to minimize edge effects of development.

### 3-13-1.13 Hardline Preserve Boundaries

The purpose of the standards listed above is to ensure that future development is sited to preserve the maximum amount of ESHA within the coastal zone, and to establish viable habitat corridors and preserve areas. If the City, with the concurrence of the wildlife agencies and the Coastal Commission through an LCP amendment subsequently approves a Hardline preserve boundary for any properties as part of the HMP, then the onsite preservation included in the Hardline preserve boundary shall apply.

### 3-13-1.14 Invasive Plants

The use of invasive plant species in the landscaping for developments such as those identified in Table 12 of the HMP shall be prohibited.

#### <u>3-14</u> Grading and Landscaping Requirements

In addition to the requirements of the City of Carlsbad Drainage Master Plan, permitted new development shall also comply with the following requirements:

- a. Grading activity shall be prohibited during the rainy season: from October 1<sup>st</sup> to April 1<sup>st</sup> of each year.
- b. All graded areas shall be landscaped prior to October 1<sup>st</sup> of each year with either temporary or permanent landscaping materials, to reduce erosion potential. Such landscaping shall be maintained and replanted if not well-established by December 1<sup>st</sup> following the initial planting.
- c. The October 1<sup>st</sup> grading season deadline may be extended with the approval of the City Engineer subject to implementation by October 1<sup>st</sup> of special erosion control measures designed to prohibit discharge of sediments off-site during and after the grading operation. Extensions beyond November 15<sup>th</sup> may be allowed in areas of very low risk of impact to sensitive coastal resources and may be approved either as part of the original coastal development permit or as an amendment to an existing coastal development permit.
- d. If any of the responsible resource agencies prohibit grading operations during the summer grading period in order to protect endangered or rare species or sensitive environmental resources, then grading activities may be allowed during the winter by a coastal development permit or permit amendment, provided that appropriate best management practices (BMPs) are incorporated to limit potential adverse impacts from winter grading activities.

### 4. <u>GEOLOGIC HAZARDS</u>

#### <u>Coastal Act Policies</u>

<u>30253.</u> New development shall:

- (1) Minimize risks to life and property in areas of high geologic, flood, and fire hazard.
- (2) Assure stability and structural integrity, and neither create nor contribute significantly to erosion, geologic instability, or destruction of the site or surrounding area or in any way require the construction of protective devices that would substantially alter natural landforms along bluffs and cliffs.
- Discussion

This portion of the Land Use Plan addresses the need to regulate development activities in areas of geologic instability, or other potential geologic hazards. Geologic issues relative to the Agua Hedionda area include flood hazards, soil erosion, sedimentation, alteration of natural landforms, the regulation of grading, and development of steep slope areas.

The eastern end of the lagoon contains extensive flood plain areas. These are currently regulated through the City's Flood plain overlay zone, and are largely undeveloped except for agricultural uses.

Erodibility of soils, and the resulting sedimentation, are of concern to maintaining the lagoon ecosystem. The lagoon owes its present depth and configuration to the dredging and removal of 310,000 cubic yards of sedimentation in 1952 to 1954. The principal source of sedimentation in the lagoon is from beach sand entering the lagoon mouth. This impact is somewhat minimized by continued maintenance dredging of the outer lagoon. Soils having moderate to high erodibility characteristics are largely limited to floodplain areas to the east, and agricultural lands to the southeast.

Development activities, especially during the construction phase, are particularly vulnerable to erosion problems. Regulation of grading activities can mitigate many of the adverse impacts associated with construction. Developments which make provisions for minimal disturbance of natural landforms, drainage swales and steep slopes, will generally not require extensive engineered structures to control drainage and erosion. While engineered structures such as catchment basins, desilting basins, subsurface drains, etc., are often times effective in controlling excess runoff, careful provision must be made for the maintenance and management of such structures in order to assure long-term effective operation.

- Policies
  - a. All development must include mitigation measures for the control of urban runoff flow rates and velocities, urban pollutants, erosion and sedimentation in accordance with the requirements of the City's Grading Ordinance, Storm Water Ordinance, Standard Urban Storm Water Mitigation Plan (SUSMP), City of Carlsbad Drainage Master Plan, and the following additional requirements. The SUSMP, dated April 2003 and as amended, and the City of Carlsbad Drainage

Master Plan are hereby incorporated into the LCP by reference. Development must also comply with the requirements of the Jurisdictional Urban Runoff Management Program (JURMP) and the San Diego County Hydrology Manual to the extent that these requirements are not inconsistent with any policies of the LCP.

- b. Prior to making land use decisions, the City shall utilize methods available to estimate increases in pollutant loads and flows resulting from proposed future development. The City shall require developments to incorporate structural and non-structural best management practices (BMPs) to mitigate the projected increases in pollutant loads and minimize any increases in peak runoff rate.
- c. Water pollution prevention methods shall be implemented to the maximum extent practicable, and supplemented by pollutant source controls and treatment. Small collection strategies located at, or as close as possible to, the source (i.e., the point where water initially meets the ground) to minimize the transport of urban runoff and pollutants offsite and into a municipal separate storm sewer system (MS4) shall be utilized.
- d. Post-development runoff from a site shall not contain pollutant loads which cause or contribute to an exceedance of receiving water quality objectives or which have not been reduced to the maximum extent practicable.
- e. Development projects should be designed to comply with the following site design principles:
  - 1. Protect slopes and channels to decrease the potential for slopes and/or channels from eroding and impacting storm water runoff.
  - 2. To the extent practicable, cluster development on the least environmentally sensitive portions of a site while leaving the remaining land in a natural undisturbed condition.
  - 3. Preserve, and where possible, create or restore areas that provide important water quality benefits, such as riparian corridors, wetlands and buffer zones. Land acquisition of such areas shall be encouraged.
  - 4. Provide development-free buffer zones for natural water bodies.
  - 5. Minimize the amount of impervious surfaces and directly connected impervious surfaces in areas of new development and redevelopment.
  - 6. Where feasible implement site design/landscape features to slow runoff and maximize on-site infiltration of runoff.
  - 7. Properly design outdoor material storage areas (including the use of roof or awning covers) to minimize the opportunity for toxic compounds, oil and grease, heavy metals, nutrients, suspended solids and other pollutants from entering the storm water conveyance system.
  - 8. Incorporate roof or awning covers over trash storage areas to prevent offsite transport of trash and other pollutants from entering the storm water conveyance system.
  - 9. Limit disturbances of natural water bodies and natural drainage systems caused by development including roads, highways and bridges.

- 10. Design streets and circulation systems to reduce pollutants associated with vehicles and traffic resulting from development.
- f. Priority projects identified in the SUSMP will incorporate structural BMPs and submit a Water Quality Technical Report as specified in the NPDES permit and in the SUSMP
- g. Structural BMPs used to meet SUSMP requirements for priority projects shall be based on the California Stormwater Quality Association (CASQA) Stormwater Best Management Practice (BMP) Handbook, dated January 2003 or the current version of that publication, and designed to meet, infiltrate, filter or treat the runoff produced from each storm event up to and including the 85th percentile 24-hour storm event.
- h. Priority projects will include projects increasing impervious area by more than 2,500 square feet or by more than 10% of existing impervious area, that are in, adjacent to or drain directly to Environmentally Sensitive Areas (ESA), identified in the City of Carlsbad Standard Urban Storm Water Mitigation Plan (SUSMP) dated April 2003, using the definition of "adjacent to" and "draining directly to" that are found in the SUSMP.
- i. The City shall include requirements in all coastal development permit approvals to inspect and maintain required BMPs for the life of the project.
- j. The City will encourage and support public outreach and education regarding the potential water quality impacts of development.
- k. Development shall minimize land disturbance activities during construction (e.g., clearing, grading and cut-and-fill), especially in erosive areas (including steep slopes, unstable areas and erosive soils), to minimize impacts on water quality of excessive erosion and sedimentation. Development shall incorporate soil stabilization BMPs on disturbed areas as soon as feasible.
- 1. Projects within 200 feet of the Pacific Ocean shall be dealt with as "Projects Discharging to Receiving Water within Environmentally Sensitive Areas" as defined in Appendix I of the SUSMP, including being treated as a priority project if they create more than 2,500 square feet of impermeable surface or increase the impermeable surface on the property by more than 10%.
- m. Although residential developments of less than 10 units, including single family residences, are generally exempt from the SUSMP priority project requirements, they shall meet those requirements, including achievement of the numerical sizing standard, if they are in, within 200 feet, or discharging directly to an ESA, including the Pacific Ocean or shall provide a written report signed by a licensed civil engineer showing that as the project is designed they are mitigating polluted runoff, including dry weather nuisance flows, to the maximum extent practicable.

- n. Detached residential homes shall be required to use efficient irrigation systems and landscape designs or other methods to minimize or eliminate dry weather flow, if they are within 200 feet of an ESA, coastal bluffs or rocky intertidal areas.
- o. The following minor revisions may occur to the Carlsbad SUSMP Storm Water Standards dated April 2003 without an LCP amendment:
  - 1. Addition of new Best Management Practices (BMPs) found to be more protective of water quality than current BMPs or removal of BMPs found to be ineffective. (This does not include removal of BMPs or categories of BMPs on the basis that the City finds them to be infeasible or impractical).
  - 2. Addition of new development categories as Priority Projects.
  - 3. Addition of new coastal waters to the map of Environmentally Sensitive Areas.
  - 4. Reductions in the area of impervious surfaces used to designate a specific category of Priority Project.
- p. Any minor changes made pursuant to the above list shall be accompanied by a finding that the changes will improve and better protect coastal water quality. The City Engineer or Planning Director shall notify the Executive Director in writing of any of the above listed changes. For any changes not included in the above list, the City shall contact the Executive Director to determine whether an LCP amendment is necessary, and if necessary, shall subsequently apply for an LCP amendment for the changes.
- <u>4.2</u> Additionally, grading permits in the plan area shall include the following mitigation measures:
  - Avoidance of clearing operations in advance of grading;
  - Limit grading to the minimum area necessary to accomplish the proposed development;
  - Construction of drainage facilities prior to or concurrently with grading activities;
  - Grading of surfaces so as to direct runoff toward planned drainages and, if possible, away from cut and fill slopes;
  - Early planting and maintenance of ground cover suitable for slope erosion control and maximum retention of natural vegetation;
  - Development projects shall preserve, as feasible, natural drainage swales and landforms.
- <u>4.3</u> Development projects shall provide for improvements indicated in the City of Carlsbad Drainage Master Plan, and shall limit the rate of runoff through the provision

of onsite catchment basins, desilting basins, subsurface drains, and similar improvements as necessary. Runoff shall be controlled in such a way that the velocity and rate of runoff leaving the site shall not exceed that of the site in its natural state.

- <u>4.4</u> Recognizing the unique environmental features of the lagoon and its environs and the sensitivity of the area to soil erodibility and sedimentation, development shall be regulated as follows:
  - a. Development on existing subdivided lots having all of their area in slopes of 25% or greater shall be permitted, but grading shall be limited to minimal site preparation for pole-type footings. Driveway/parking areas shall be limited in size and shall be restricted to an area adjacent to the local streets. Onsite vegetation shall not be disturbed beyond the minimal area needed to be cleared for the construction process, which shall be clearly delineated on approved site plans.
  - b. Development, grading and landform alteration of natural steep slope areas (25%) shall be avoided, when feasible. Any unavoidable disturbance shall be minimized to the extent possible. Exceptions may include encroachments by roadway and utilities necessary to reach flatter developable areas, when there is no feasible less environmentally damaging alternative. The maximum allowable density shall be calculated on the total lot area, although this may be modified through setbacks, plan review, or other requirements of this plan and applicable City regulations.
  - c. Use of the Planned Development (PD) mechanism and cluster development shall be required in areas containing environmentally sensitive resources, extensive steep slope areas and significant natural landform features.

## 5. <u>PUBLIC WORKS</u>

#### <u>Coastal Act Policies</u>

<u>30254.</u> New or expanded public works facilities shall be designed and limited to accommodate needs generated by development or uses permitted consistent with the provisions of this division; provided, however, that it is the intent of the legislature that State Highway Route 1 in rural areas of the coastal zone remain a scenic two-lane road. Special districts shall not be formed or expanded except where development is inconsistent with this division. Where existing or planned public works facilities can accommodate only a limited amount of new development, services to coastal-dependent land use, essential public services and basic industries vital to the economic health of the region, State, or nation, public recreation, commercial recreation, and visitor-serving land uses shall not be precluded by other development.

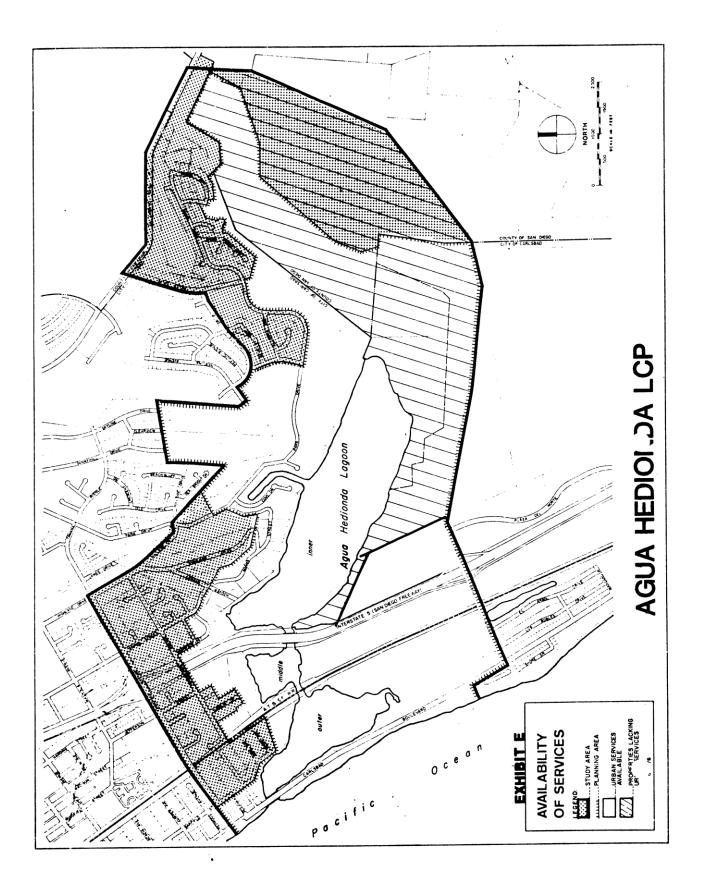
Discussion

This portion of the land use plan analyzes the availability, and anticipated demand on public work systems. These include sewer, water, energy and circulation.

All currently vacant areas proposed by this plan for future development have water, sewer, and utilities available on, or immediately adjacent to, the site. Areas currently lacking major public works infrastructure include the south shore agricultural areas, and portions of the floodplain/wetlands located at the eastern edge of the lagoon. These areas are delineated on Exhibit E.

A major energy generating facility, the SDG&E power plant, is located in the southwest portion of the plan area. The current facilities were developed pursuant to a specific plan on file with the City of Carlsbad.

Circulation is a major public works concern in the Agua Hedionda area. Currently there is only one major arterial providing access from inland areas to Carlsbad beaches, Palomar Airport Road. Other east-west arterials include La Costa Avenue and the Vista Freeway, both located outside the Carlsbad city limits, and Cannon Road, a future street which has been identified by SANDAG as a regionally significant arterial, necessary to serve regional transportation needs. Traffic studies recently completed for a major development in east Carlsbad, outside the coastal zone, shows that traffic generated by three residential/ commercial developments will result in traffic volumes in excess of the ultimate roadway capacity on Palomar Airport Road. Development in the cities of Vista and San Marcos will generate even greater volumes of traffic, further aggravating the situation.



Alternative alignments for the proposed Cannon Road extension, a planned major east-west arterial, were analyzed by the planning firm PRC Toups. This analysis was contained in the Carlsbad Local Coastal Plan prepared by Toups under contract with the State Coastal Commission. Exhibit F illustrates the four alignment alternatives considered in the Carlsbad LCP.

Toups addressed the Cannon Road impacts relative to visual quality, grading, service capacity, cost and property conflicts. The following table presents a numerical matrix of these issues:

#### Cannon Road Extension Alternative Matrix

Comparison Alternative	<u>1A</u>	<u>1B</u>	<u>2A</u>	<u>2B</u>
Item				
Grading	4	5	2	3
Visual Impact	2	5	2	3
Service	5	5	3	3
Property Conflicts	5	4	2	3
Cost	4	5	2	3
Other Environmental Impacts	5	5	3	3
TOTAL	25	29	14	18

Toups recommends Cannon Road alignment 1-B as the most reasonable, and least environmentally disruptive alternative. The 1-B alignment is less costly, will result in less grading and provide a greater level of service than the other alignment alternatives.

Policy 5.8 of this plan sets environmental design constraints on the construction of Cannon Road. The language in this policy was drafted by Coastal Commission staff, and approved by the City and Commission negotiating team representatives. Policy 5.8 was articulated in a letter from Coastal Commission Deputy Director of Land Use, Bob Brown to the State Department of Fish and Game (see attachment 3, P. 54). In this letter, the Coastal Commission further clarified its position regarding the construction of Cannon Road as follows:

"The Commission staff's interpretation of the above stated language is that Cannon Road can, with adequate mitigation, be permitted, but only if it does not encroach on wetland areas as defined in Section 30121. However, former wetland areas which are currently and have been historically farmed, or small wetland areas physically removed from the main lagoon complex by existing roads and which are less than an acre in size, could be encroached upon for construction of Cannon Road. Any such encroachment would ultimately be based on a finding by the Commission that there is no feasible less environmentally damaging alternative to the proposed Cannon Road alignment and that the Department of Fish and Game concurs with the alignment and proposed mitigation. Clearly, it would be the Commission staff's position that final road alignment would have to meet the criteria set forth in subheadings "b" and "c" noted above. We would expect, if an environmentally feasible alignment is possible, that such mitigation measures as special construction techniques (e.g., piling supports where encroachment on existing or former wetland areas occurs), marsh restoration, open space dedications, desilting basins, etc. would be made a part of the proposed road construction."



# AGUA HEDIONDA LCP

EXHIBIT F CANNON ROAD ALLIGNMENT ALTERNATIVES\*

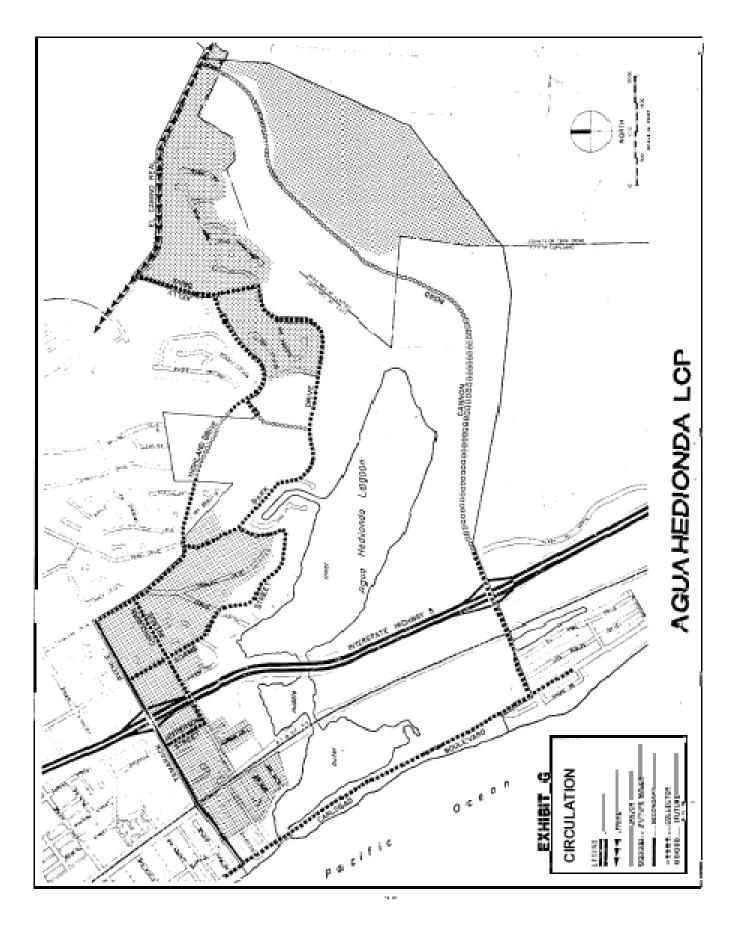
\*(1b is the recommended allignment) 40

-33-

Internal circulation in the plan area is provided by local collector and residential streets. Most local streets in the plan area are limited in capacity, being generally narrow, and in many cases have numerous curves, providing limited on-street parking.

#### Policies

- 5.1 All new utility systems shall be placed underground as feasible and commonly practiced.
- 5.2 Parking standards set forth in the Carlsbad Zoning Ordinance, shall be applied to future developments.
- 5.3 Parking shall be discouraged on arterial and collector streets.
- 5.4 The street system for the plan area shall be constructed as indicated in Exhibit G.
- 5.5 Proposed residential development subject to street or Highway noise in excess of 60 dB shall be subject to an investigation by a qualified acoustician. This investigation shall recommend specific mitigation measures.
- 5.6 The extension of <u>Kelly Drive</u>, proposed in the original Specific Plan, has been deleted. If it is determined that an additional access is needed for circulation in residential areas and/or to facilitate emergency access, a local street connecting the Laguna Riviera subdivisions to El Camino Real may be permitted. Construction of the access will involve no filling of wetlands or adverse impacts on adjacent environmentally sensitive areas.
- 5.7 The <u>Neblina Drive</u> extension shall be allowed if it can be demonstrated that construction of the project could proceed without significant short or long term adverse impacts on the resources of the area. The following conditions shall be fulfilled prior to approval of the road extension, subject to the approval of the City Engineer and the District Director of the San Diego Office of the State Coastal Commission:



- a) A runoff control plan prepared by a licensed engineer qualified in hydrology and hydrolics demonstrating/ that there would be no significant increase in peak runoff rate from the developed site over the greatest discharge expected from the existing undeveloped site as a result of 6 hour, lo-year frequency storm. Runoff control may be accomplished by a variety of methods including such devices as catchment basins, detention basins, siltation traps, or other appropriate measures.
- b) Development approvals shall include detailed maintenance provisions for repair and maintenance of approved drainage and erosion control facilities. Permanent runoff control and erosion control devices shall be installed prior to or concurrent with onsite grading activities.
- c) Development shall meet all other requirements of this plan, including the provisions of the City of Carlsbad Grading Ordinance and Drainage Master Plan.
- 5.8 The conceptual alignment recommended by PRC Toups (alignment 1-B) for Cannon Road shall be incorporated into this plan (see Exhibit G). In developing the precise alignment of the proposed roadway, the following design criteria and environmental protection measures shall apply:
  - a) No portion of the road construction shall involve filling or dredging of fresh or saltwater marsh wetlands, except as noted in the letter from the Coastal Commission to the State Department of Fish and Game (2/17/82; Attachment 3, P. 56).
  - b) To the extent that any portion of the road construction would occur in or adjacent to an environmentally sensitive habitat area other than a wetland, the road shall be sited and designed to prevent impacts which would significantly degrade such areas, shall avoid significant disruption of habitat values, and shall be sited and designed to be compatible with the continuance of habitat values.
  - c) To the extent that there are no feasible less environmentally damaging alternatives and the road as designed would nonetheless result in adverse impacts to environmentally sensitive habitat areas, such impacts shall be fully mitigated in accordance with the recommendations of the State Department of Fish and Game.
  - d) To protect agricultural lands from the growth-inducing potential of the project, no agricultural lands shall be assessed for construction of the road, and the road shall be designed so as to avoid uncontrolled access into adjacent agricultural areas.
- 5.9 Public works improvements shall be provided as follows:
  - a) Development shall occur in an orderly fashion, with infill properties in the urbanized area (Exhibit H) receiving priority over urban fringe or outlying properties.

- b) Properties having the greatest availability and proximity to urban services shall be given priority for development.
- c) Dedication of easements and provisions for funding all public improvements required by this plan and other City plans and ordinances, shall be a requirement for new development. Improvements shall include utility extensions, roadways, bicycle and pedestrian access designated viewpoints, and any other public improvements necessary to accommodate the proposed development. Public access trails to and along the lagoon shall be provided consistent with the Pedestrian Access Plan (Exhibit J) where feasible, in consultation with the Department of Fish and Game. Public access, and parking on interior streets shall be required as a condition of coastal development approval at the subdivision stage either through a public street system, public access easements or deed restriction. No private gated communities which preclude the general public from parking and accessing public trails along the lagoon shall be permitted.

#### 5.10 Water Quality

All new development, substantial rehabilitation, redevelopment or related activity, shall be designed and conducted in compliance with all applicable local ordinances including Chapter 15.12 of the Carlsbad Municipal Code Stormwater Management and Discharge Control Ordinance, the Standard Specifications for Public Works Construction when performing public work, and applicable provisions of the NPDES General Permit for Storm Water Discharges Associated with Construction Activity issued by the State Water Resources Control Board (State Board Order No. 92-08-DWQ), and any subsequent amendments, and the San Diego NPDES Municipal Storm Water Permit issued to San Diego County and Cities by the California Regional Water Quality Control Board (Regional Board Order No. 90-42) and any amendment, revision or re-issuance thereof.

In addition the following shall apply:

New development and significant redevelopment of private and publicly owned properties, must incorporate design elements and/or Best Management Practices (BMPs) which will effectively prevent runoff contamination, and minimize runoff volume from the site in the developed condition, to the greatest extent feasible. At a minimum, the following specific requirements shall be applied to development of type and/or intensity listed below:

#### Residential Development

Development plans for, which include residential housing development with greater than 10 housing units shall include a drainage and polluted runoff control plan prepared by a licensed engineer, designed to infiltrate, filter or treat the volume of runoff produced from each and every storm event up to and including the 85<sup>th</sup> percentile 24-hour runoff event, prior to conveying runoff in excess of this standard to the stormwater conveyance system. The plan shall be reviewed and approved by the consulting soils engineer or engineering geologist to ensure the plan is in conformance

with their recommendations. The plan shall be designed in consideration of the following criteria, and approved prior to issuance of a coastal development permit:

- a. Maximize the percentage of permeable surfaces and green space to allow more percolation of runoff into the ground and/or design site with the capacity to convey or store peak runoff from a storm and release it at a slow rate so as to minimize the peak discharge into storm drains or receiving water bodies;
- b. Use porous materials for or near walkways and driveways where feasible;
- c. Incorporate design elements which will serve to reduce directly connected impervious area where feasible. Options include the use of alternative design features such as concrete grid driveways, and/or pavers for walkways.
- d. Runoff from driveways, streets and other impervious surfaces shall be collected and directed through a system of vegetated and/or gravel filter strips or other media devices, where feasible. Selected filter elements shall be designed to 1) trap sediment, particulates and other solids and 2) remove or mitigate contaminants through infiltration and/or biological uptake. The drainage system shall also be designed to convey and discharge runoff from the building site in non-erosive manner.
- e. Selected BMPs shall be engineered and constructed in accordance with the design specifications and guidance contained in the California Stormwater Best Management Practices Handbook (Municipal).
- f. The plan must include provisions for regular inspection and maintenance of structural BMPs, for the life of the project.

#### Parking Lots

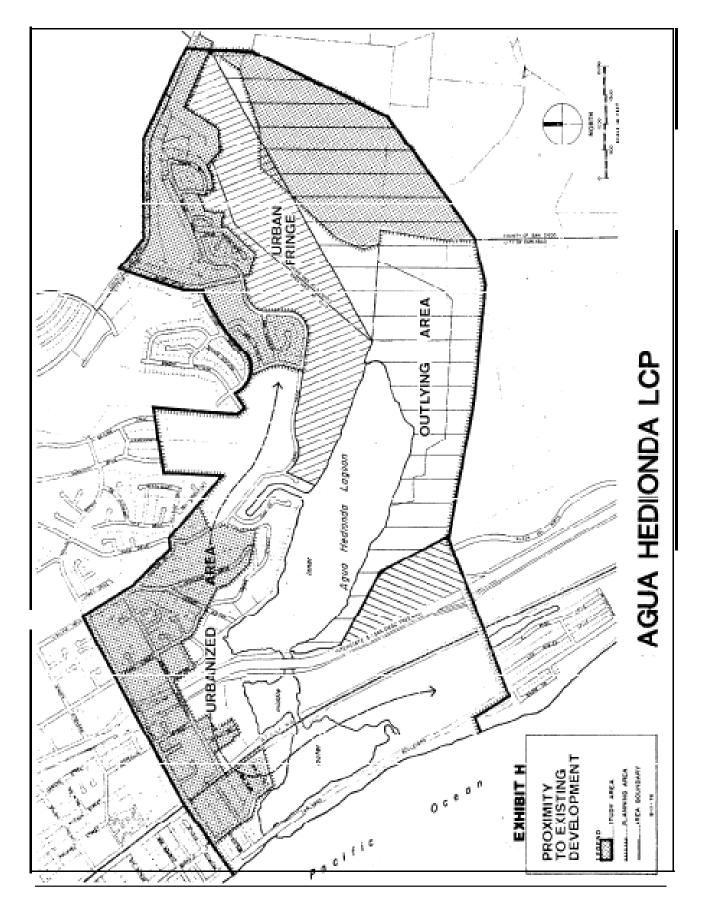
Development plans for, or which include parking lots greater than 5,000 sq. ft. in size and/or with 25 or more parking spaces, susceptible to stormwater, shall:

Incorporate BMPs effective at removing or mitigating potential pollutants of a. concern such as oil, grease, hydrocarbons, heavy metals, and particulates from stormwater leaving the developed site, prior to such runoff entering the stormwater conveyance system, or any receiving water body. Options to meet this requirement include the use of vegetative filter strips or other media filter devices, clarifiers, grassy swales or berms, vacuum devices or a combination thereof. Selected BMPs shall be designed to collectively infiltrate, filter or treat the volume of runoff produced from each and every storm event up to and including the 85<sup>th</sup> percentile 24-hour runoff event. BMPs shall be engineered and constructed in accordance with the guidance and specifications provided in California Stormwater Best Management Practices the Handbooks (Commercial and Industrial).

### All Development

- a. A public education program designed to raise the level of awareness of water quality issues around the lagoon including such elements as catch basin stenciling and public awareness signs;
- b. A landscape management plan that includes herbicide/pesticide management.

Such measures shall be incorporated into project design through a water quality/urban runoff control plan and monitoring program to ensure the discharge from all proposed outlets is consistent with local and regional standards. Such measures shall be required as a condition of coastal development permit approval at the subdivision and/or development stage, as appropriate.



## 6. <u>RECREATION AND VISITOR-SERVICING FACILITIES</u>

#### <u>Coastal Act Policies</u>

<u>30212.5</u> Wherever appropriate and feasible, public facilities including parking areas or facilities shall be distributed throughout an area so as to mitigate against the impacts, social and otherwise, of overcrowding or overuse by the public of any single area.

<u>30213.</u> (in part) Lower cost visitor and recreation facilities ... shall be protected, encouraged, and where feasible, provided. Developments providing public recreational opportunities are preferred.

<u>30220.</u> Coastal areas suited for water-oriented recreational facilities that cannot readily be provided at inland water areas shall be protected for such uses.

<u>30221.</u> Oceanfront land suitable for recreational use shall be protected for recreational use and development unless present and foreseeable future demand for public or commercial recreational activities that could be accommodated on the property is already adequately provided for in the area.

<u>30222.</u> The use of private lands suitable for visitor-serving commercial recreational facilities designed to enhance public opportunities for coastal recreation shall have priority over private residential, general industrial, or general commercial development, but not over agriculture or coastal-dependent industry.

<u>30223.</u> Upland areas necessary to support coastal recreational uses shall be reserved for such uses, where feasible.

<u>30224.</u> Increased recreational boating use of coastal waters shall be encouraged in accordance with this division, by developing dry storage areas, increasing public launching facilities, providing additional berthing space in existing harbors, limiting non-water-dependent land uses that congest access corridors and preclude boating support facilities, providing harbors of refuge, and by providing for new boating facilities in natural harbors, new protected water areas and in areas designed by dry land.

Discussion

The Agua Hedionda Lagoon area provides a wide range of active and passive recreational activities. The beaches located at the mouth of the lagoon are among the most heavily used in the City. The outer lagoon is used for fishing, the middle lagoon provides swimming and sailing activities and is the site of the YMCA aquatic park. The inner lagoon provides private and semi-private boat and docking/launching facilities, and major activities include boating and waterskiing.

Major boating facilities include Snug Harbor and Whitey's Landing, both located on the north shore of the inner lagoon. All three lagoon areas provide passive activities such as walking, hiking, wildlife observation and informal viewpoints.

### Policies

- <u>6.1</u> Whitey's Landing and Snug Harbor shall be designated for continued recreationalcommercial use. Expansion of existing facilities at these locations shall be encouraged (Exhibit "B").
- <u>6.2</u> Construction of private docks, boat storage and launching facilities shall be subject to approval by the U.S. Army Corp of Engineers, the State Department of Fish and Game, the City of Carlsbad and the California Coastal Commission, consistent with Coastal Act Policies.
- <u>6.3</u> The SDG&E agricultural conversion property adjacent to the I-5 freeway, shall be designated Travel Services. This will allow for 45 acres of additional visitor-serving commercial uses.
- <u>6.4</u> If demand for boating/launching facilities cannot be accommodated by existing development, and it can be demonstrated that the lagoon will not be adversely affected by additional boating access and is consistent with Coastal Act Policies, the City should develop public or joint public/private boat facilities in the area of Hoover Street.
- $\underline{6.5}$  The Encina fishing area on the outer lagoon should be maintained as a public activity area.
- <u>6.6</u> If boating activities on the inner lagoon reach such a high level of use that public safety is endangered or the lagoon ecosystem is being adversely impacted, the City may act to restrict maximum carrying capacity, reduce maximum speeds and limit the horse-power of boats.
- <u>6.7</u> The present recreational uses of the lagoon shall be maintained and where feasible, expanded.

## 7. <u>SHORELINE ACCESS</u>

#### <u>Coastal Act Policies</u>

<u>30210.</u> In carrying out the requirement of Section 2 of Article XV of the California Constitution, maximum access, which shall be conspicuously posted, and recreational opportunities shall be provided for all the people consistent with public safety needs and the need to protect public rights, rights of private property owners, and natural resource areas from overuse.

<u>30211.</u> Development shall not interfere with the public's right of access to the sea where acquired through use, or legislative authorization, including, but not limited to, the use of dry sand and rock coastal beaches to the first line of terrestrial vegetation.

<u>30212.</u> Public access from the nearest public roadway to the shoreline and along the coast shall be provided in new development projects except where (1) it is inconsistent with public safety, military security needs, or the protection of fragile coastal resources, (2) adequate access exists nearby, or (3) agriculture would be adversely affected. Dedicated access ways shall not be required to be opened to public use until a public agency or private association agrees to accept responsibility for maintenance and liability of the access way. Nothing in this division shall restrict public access nor shall it excuse the performance of duties and responsibilities of public agencies which are required by Section 66478.1 to 66478.14, inclusive, of the Government Code and by Section 2 of Article XV of the California Constitution.

<u>30212.5</u> Wherever appropriate and feasible, public facilities including parking areas or facilities shall be distributed throughout an area so as to mitigate against the impacts, social and otherwise, of overcrowding or overuse by the public of any single area.

Discussion

Public access to, and along the coast, is a basic requirement of the Coastal Act. Access is generally referred to as lateral (along the shoreline or blufftops) and vertical (access from a public road or easement to the shoreline). Access ways may consist of bike trails, hiking trails, viewpoints, stairs, parking areas, public transit and relevant support facilities.

The public's rights of access to the water areas can partially be provided for by existing utility easements and leasehold interests (i.e., sewer, water) held by the City. The Land Use Plan calls for additional vertical and lateral access ways to be acquired either through agreements with the property owners or as conditions of approval for development.

There are factors which limit the desirability of unrestricted access to the lagoon. Along the south shore, the slope conditions are such that attempts to provide usable access to the water's edge could only be accomplished through extensive grading with its potentially detrimental impacts, and would also be disruptive to the agricultural activities along this bluff. It is therefore proposed that public access to the south shore will be limited to viewing areas and pocket beaches that do not interfere with agricultural production or impact environmentally sensitive areas. The wildlife preserve proposed for the easterly portion of the lagoon and the

adjacent mudflats should also be protected from uncontrolled access, except as needed for management/maintenance activities.

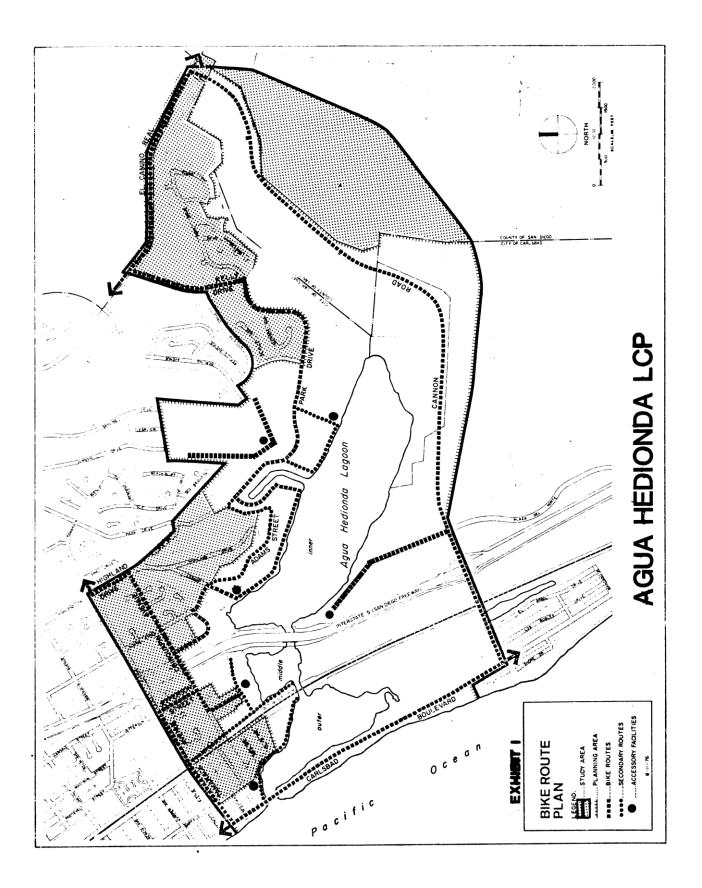
The public beach area at the mouth of the lagoon currently provides parking and limited support facilities. Informal pedestrian access is provided at the south end of the beach area, through SDG&E property. Dirt walking trails exist along much of the north shore area. The most heavily used appears to be the shoreline area between the YMCA on the middle lagoon, and the beach/fishing areas on the outer lagoon.

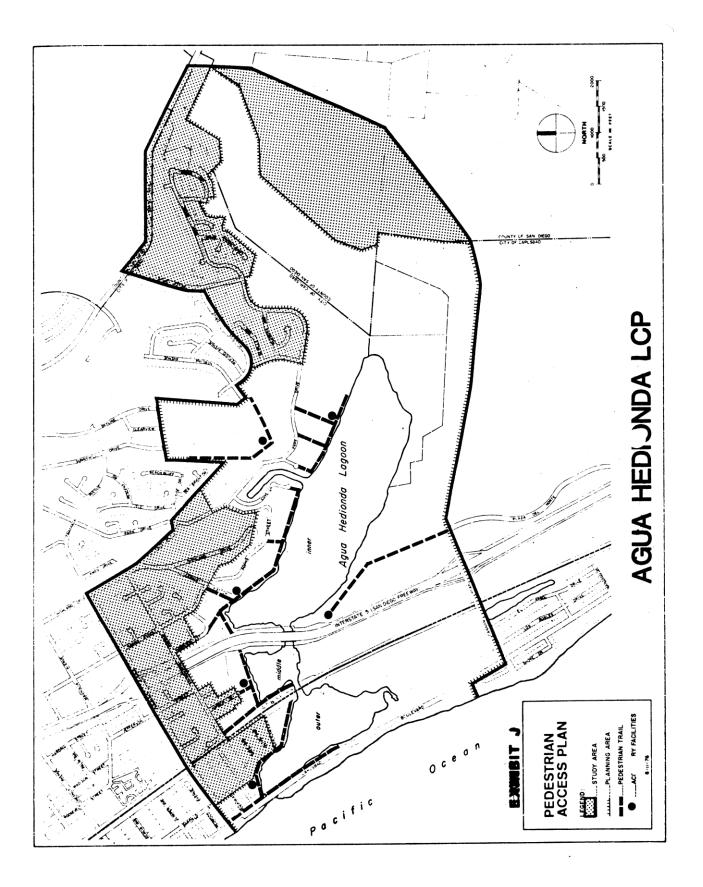
Primary bicycle routes currently developed include designated routes along El Camino Real and Carlsbad Boulevard. The coastal route along Carlsbad Boulevard is part of a regional bikeway providing continuous bicycle access from Oceanside, south to Del Mar.

#### Policies

- <u>7.1</u> Bicycle routes, and accessory facilities such as bike racks, benches, trash containers and drinking fountains shall be installed at the locations indicated on Exhibit I.
- 7.2 Pedestrian access ways shall be located as shown on Exhibit J.
- <u>7.3</u> All pedestrian trails shall be constructed to a minimum width of 5 feet. Combination bicycle/pedestrian trail shall be a minimum 10 feet wide.
- <u>7.4</u> Vertical pedestrian access easements shall be a minimum 10 feet in width. Combination bicycle/pedestrian easements and lateral easements shall be a minimum 25 feet in width.
- <u>7.5</u> Bike route and pedestrian improvements shall be financed according to the following criteria:

(1) Routes through established neighborhoods such as Carlsbad Boulevard and Tamarack Avenue shall be financed with City, State or Federal funds.





(2) Routes adjacent to undeveloped properties shall be constructed at the expense of the developer at the time of development, or may be constructed by the City, subject to the availability of funding.

7.6 Access to and along the north shore of the lagoon shall be made continuous, to the maximum extent feasible, and shall be provided as a condition of development approval for all shorefront properties. All access ways shall be designed in such a manner as to allow for reasonable use by any member of the general public, and shall be designed to accommodate bicycle as well as pedestrian use. Access ways under the railroad and I-5 bridges may be designed for pedestrian use only, if bicycles could not feasibly be accommodated. If the City of Carlsbad cannot provide access under the two bridges through its best efforts, such access shall be required only if funding assistance is forthcoming from the Coastal Conservancy or other public or private source and the relevant agencies (Caltrans and the railroad company) have given the necessary approvals.

#### 7.8 Design of Access Easements, Buffer Areas, and Adjacent Development

All access ways should be designed to enhance recreational use, and should include adequate open spaces for light and air, adequate signing, inviting design, and provision of adequate buffer areas and buffer landscaping to minimize conflicts with adjacent private property. All lateral public access easements shall be at least 25 feet in width landward of the mean high tide line, unless infeasible due to extreme topographic limitation. The portion of the easement which is actually developed for access purposes may be less than the complete 25-foot width, provided that the developed area is sufficient to reasonably accommodate anticipated access demand. To meet these objectives, the following design criteria shall apply to all structures proposed to be located within 100 feet of any access easement or other public recreational use area:

- a) All portions of such structures shall be set back from the point nearest any public use area a distance equivalent to twice the height of the structure above finished grade; and
- b) New development shall provide landscaping adequate to minimize visual intrusion upon public use areas.

#### 7.9 Access Signing

All public use areas shall be clearly identified through a uniform signing program, to be carried out by the City of Carlsbad or as a condition of individual private developments. Signs or other devices on public or private property which might deter use of public access areas shall be prohibited within the Agua Hedionda Plan area.

#### 7.10 Bristol Cove

To minimize potential traffic conflicts development in Bristol Cove should discourage parking design which necessitates backing out into the street. A single driveway with adequate onsite turning area would contribute to traffic safety, and would also permit enhancement of the visual aesthetics of the area by providing room for buffer landscaping.

### 7.11 "Pannonia" Property

To achieve consistency with Sections 30221 and 30252(b) of the Coastal Act, design of a residential subdivision on the Pannonia property shall preserve the bluff face and provide for a landscaped recreational access way around the south and west perimeter of the blufftop. Such a trail shall be of adequate width and designed to facilitate public use for bicycling, strolling and other passive recreational purposes.

- 7.12 Public transit availability shall be provided as follows:
  - a) As land within the Specific Plan area develops, the North County Transit Company bus system should be expanded to provide optimum levels of service.
  - b) Future street systems within the Specific Plan area shall be constructed in a manner which can accommodate the public bus system.
  - c) Accessory facilities, such as bus turnouts, shelter and benches shall be provided at key locations along the existing and future bus routes.
- 7.13 Informal vertical beach access through the SDG&E beach front property should be improved and dedicated to the appropriate management agency (i.e., City of Carlsbad, Coastal Conservancy or State Department of Parks and Recreation).

## 8. VISUAL RESOURCES AND HISTORIC PRESERVATION

#### Coastal Act Policies

<u>30244.</u> Where development would adversely impact archaeological or paleontological resources as identified by the State Historic Preservation Officer, reasonable mitigation measures shall be required.

<u>30251.</u> The scenic and visual qualities of coastal areas shall be considered and protected as a resource of public importance. Permitted development shall be sited and designed to protect views to and along the ocean and scenic coastal areas, to minimize the alteration of natural landforms, to be visually compatible with the character of surrounding areas, and, where feasible, to restore and enhance visual quality in visually degraded areas. New development in highly scenic areas such as those designated in the California Coastline Preservation and Recreation Plan prepared by the Department of Parks and Recreation and by local government shall be subordinate to the character of its setting.

<u>30253.(5)</u> New development shall: Where appropriate, protect special communities and neighborhoods which, because of their unique characteristics, are popular visitor destination points for recreational uses.

Discussion

The Agua Hedionda Plan area affords a multitude of excellent views and vistas. The lagoon itself can be viewed from most locations within the plan area, and several north shore properties provide vistas of the lagoon and ocean. Carlsbad Boulevard provides for unobstructed views of the ocean and outer lagoon, and Adams Avenue on the north shore provides sweeping vistas of the inner lagoon and south shore agricultural areas.

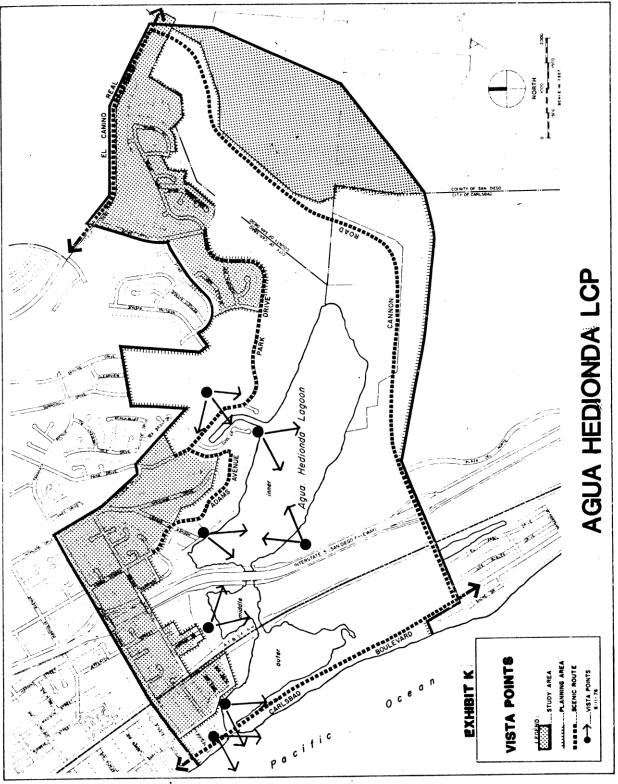
There are no historic structures in the area, but there are several significant archaeological sites. Indian history around Agua Hedionda Lagoon dates back more than 9,000 years and represents the best known example of the transition from a game hunting culture to a shell fish and plant gathering economy. Indian middens and campsites around the lagoon have attracted considerable archaeological interest, although a number of the sites have not been thoroughly examined and documented. The Agua Hedionda Environmental Impact Report contains an analysis of archaeological sites, and site-specific mitigation measures. These have been incorporated into this plan, and are contained in Attachment 2.

Park Drive, Adams Avenue, Carlsbad Boulevard and El Camino Real have been designated as potential scenic roadways in the Carlsbad General Plan. These roads will be subject to special landscape provisions and design criteria.

- Policies
  - 8.1 Park Avenue, Adams Avenue and Carlsbad Boulevard are designated as scenic roadways. Development adjacent to these roads shall maintain a minimum 20-foot landscaped buffer between the street and parking areas. Required landscaped setbacks may include sidewalks and bikeways, but shall not include parking areas. Parking

areas shall be screened from the street utilizing vegetation, tree forms, and berms, as appropriate.

- 8.2 Special vista points and viewing areas shall be preserved, and made available to the public, as indicated on Exhibit K.
- <u>8.3</u> Development located adjacent to scenic roadways, or located between the road and shoreline, shall be regulated as follows:
  - a) Where a significant elevation difference (e.g., 35 feet) exists between the shoreline and the first parallel public road, as in the case of Hedionda Point and Snug Harbor, no portion of a structure in the intervening area shall be permitted to exceed the elevation of the roadway.
  - b) Where no significant elevation difference exists between the shoreline and the first parallel public road, permitted development in the intervening area shall provide a view corridor, of a width equivalent to at least one-third of the road frontage of the parcel, which shall be kept free of all structures and free of landscaping which at maturity would rise above a reasonable view line from vehicles passing on the public road.
  - c) On all property adjoining the shoreline, permitted development shall be designed to "step down" in height, to avoid casting shadows on shoreline areas and to produce a perceived transition from open space areas to developed areas; and
  - d) Any development proposed to be located on or near a significant landform (e.g., Hedionda Point) shall be designed so as to minimize disturbance of natural landforms, and shall be developed in a manner that assures its compatibility and harmony with the natural landform through use of such architectural techniques as terraced or pole foundations and variation of roof lines to complement the topography.
  - e) Any residential subdivision on Planning Area A shall be designed to preserve natural landforms and shall provide a public view corridor at the western property line of sufficient width to preserve the existing view towards the lagoon in that location. At least one additional view corridor shall be provided across the central portion of the site, such that the total width of at least two view corridors is not less than 200 feet. The public view corridor(s) shall be kept free of all structures and free of landscaping which at maturity would rise above a reasonable viewline from vehicles passing on the public road. The view corridor shall be secured through deed restriction or easement as a condition of subdivision approval.
- 8.4 All new development in the plan area shall be subject to the provisions of the Carlsbad Scenic Preservation Overlay Zone.



-49-

- 8.5 Archaeological sites in the plan area shall be preserved or excavated as provided in Attachment 2.
  - <u>8.6</u> The regulation of signs shall be in accordance with the Carlsbad Zoning Ordinance. Additionally, no freestanding, roof or pole signs shall be permitted. Commercial uses shall provide wall or monument signs.
  - 8.7 To achieve consistency with Sections 30221 and 30252(b) of the Coastal Act, design of a residential subdivision on the Pannonia property shall preserve the bluff face and provide for a landscaped recreational access way around the south and west perimeter of the blufftop. Such a trail shall be of adequate width and designed to facilitate public use for bicycling strolling and other passive recreational purposes.

## **ATTACHMENTS**

#### **ATTACHMENT 1**

#### 1. <u>CHRONOLOGY OF EVENTS RELATING TO AGUA HEDIONDA SPECIFIC PLAN</u>

**December 2, 1975.** City Council hearing. Carlsbad City Council endorses preparation of Agua Hedionda Specific Plan (AHSP).

January 1, 1976. Coastal Commission allocates \$16,000 grant to City for preparation of Agua Hedionda Specific Plan.

**February 3, 1976.** City Council hearing. City Council approves agreement between City and Coastal Commission for preparation of Agua Hedionda Specific Plan.

June 6, 1976. Draft Environmental Impact Report (EIR) completed.

June 8, 1976. Draft EIR circulated for public review and comment.

August 4, 1976. Draft EIR completed.

<u>August 11, 1976</u>. Agua Hedionda Specific Plan completed. Planning Commission public hearing. No action taken.

<u>August 18, 1976</u>. Special Planning Commission hearing on Specific Plan and EIR. No action taken.

<u>August 25, 1976</u>. Planning Commission hearing; public comment received on Agua Hedionda Specific Plan and EIR. No action taken; item continued.

September 8, 1976. Planning Commission public hearing. No action; item continued.

September 20, 1976. Planning Commission public hearing. No action; item continued.

October 13, 1976. Planning Commission public hearing. Recommended certification of EIR and approval in concept of Specific Plan.

<u>October 26, 1976</u>. City Council hearing. Discussion and public input regarding Agua Hedionda Specific Plan and EIR. No action taken; item continued.

**November 6, 1976.** City Council hearing. Discussion of Agua Hedionda Specific Plan. No action taken; item continued.

**November 13, 1976.** City Council hearing. Discussion of Agua Hedionda Specific Plan. No action taken; item continued.

**November 23, 1976**. City Council hearing. Staff directed to prepare final draft of Agua Hedionda Specific Plan. No action taken.

**December 7, 1976**. City Council hearing. Staff directed to provide additional information. No action taken.

**December 21, 1976**. City Council hearing. City Council certified Agua Hedionda EIR, approved Agua Hedionda Specific Plan in concept, and directed staff to forward Council recommendation to Coastal Commission.

May 20, 1977. Agua Hedionda Specific Plan submitted to Coastal Commission.

October 6, 1977. Regional Coastal Commission accepts Agua Hedionda Specific Plan for processing.

<u>October 28, 1977</u>. Regional Commission hearing. Commission staff identifies major issues. Commission staff directed to contact State Lands Commission regarding public trust issue. No action taken.

<u>November 11, 1977</u>. Regional Commission hearing. Final Commission staff recommendations presented. No action taken.

**December 16, 1977.** Regional Commission hearing. Commission staff recommends adoption of Agua Hedionda Specific Plan with 23 conditions of approval. No action taken.

**December 23, 1977**. Regional Commission hearing. Commission approves Agua Hedionda Specific Plan with 23 conditions of approval (including modifications to Commission staff recommendation).

January 6, 1978. Regional Commission approval of Agua Hedionda Specific Plan with conditions forwarded to State Commission.

<u>February 8, 1978</u>. City Council hearing. Staff directed to transmit letter to State Commission appealing several of the conditions imposed by the Regional Commission.

<u>February 14, 1978</u>. State Commission hearing. Substantial issues (issues which may conflict with the Coastal Act) identified. No action taken.

March 14, 1978. State Commission hearing. No action taken.

<u>April 18, 1978</u>. State Commission hearing. Commission staff recommends approval of Agua Hedionda Specific Plan, with conditions. No action taken.

<u>May 15, 1978</u>. State Commission hearing. Commission certifies Agua Hedionda Specific Plan with 31 conditions of approval.

June 12, 1978. State Commission action on Agua Hedionda Specific Plan transmitted to City.

**February 27, 1979.** City Council hearing. Council reviews Agua Hedionda Specific Plan conditions of approval.

<u>March 3, 1979</u>. City Council hearing. Council establishes position on Agua Hedionda Specific Plan conditions of approval.

<u>March 8, 1979</u>. City Council's position on Agua Hedionda Specific Plan conditions, and proposal to establish a negotiating committee forwarded to State Commission.

**June 5, 1979.** City Council hearing. Council selects two members, Mayor Packard and Councilwoman Casler, to represent City on Agua Hedionda Negotiating Committee.

July 6, 1979. Negotiating Committee, including City and Coastal Commission staff are representatives, meets in Carlsbad.

<u>August 15, 1979</u>. Members of City and State Commission staff meet in Carlsbad. Commission staff to redraft conditions of approval pursuant to City/Commission discussion.

<u>November, 1979</u>. Revised conditions of approval sent to State Commission for review. State Commission staff informs Regional Commission staff that redraft is unacceptable.

<u>March 26, 1980</u>. Members of City and Regional Commission staffs meet in Carlsbad. Tentative agreement made on majority of Agua Hedionda Specific Plan conditions of approval.

<u>April 9, 1980</u>. Revised conditions of approval transmitted to City from Regional Commission staff.

<u>June 30, 1980</u>. Members of City, State and Regional Commission staff meet in Carlsbad. Commission sends new staff representatives, and articulates new position on conditions of approval. Conditions of April 9, 1980, reviewed, and issues requiring further negotiation were identified.

**July 22, 1980.** Members of City, State and Regional Commission staff meet in San Diego. Agua Hedionda Specific Plan conditions, redrafted by State Commission staff, were reviewed.

<u>November 20, 1980</u>. Members of City, State and Regional Commission staffs, and Negotiating Committee representatives meet in San Diego. State Commission staff to redraft conditions per negotiating committee discussion, and transmit to City.

**December 18, 1980**. City receives State Commission staff redraft of Agua Hedionda Specific Plan conditions of approval.

<u>September, 1981</u>. City staff begins redraft of Agua Hedionda Specific Plan, incorporating City Negotiating Committee position on conditions of approval.

### **ATTACHMENT 2**

#### 2. ARCHAEOLOGY: MITIGATION MEASURES

The aboriginal resources located within the Agua Hedionda Lagoon Area are all that remain of a once extensive hunting and gathering population which once occupied coastal Southern California. Studies by Dr. Malcolm Rogers (1920-1965), Dr. James Moriarty (1966), Claude Warren (1967), and R. Kaldenberg and Dr. Paul H. Ezell (1974) indicate, that a static population existed along coastal San Diego County at least as early as 9030+200 B.P. (Moriarity 1967). This population seems to have originated in Eastern California (Willey 1966) or the great basin (Davis 1973) and migrated into a pristine, unoccupied coastal area. Different theories as to the exact route these people traversed when they came to dominate San Diego County are available (Rogers 1939, Rogers 1945; Von Werlhof 1975). Since archaeology is yet in its formative period locally, we are able only to hypothesize the relationship between landforms, land use, and paleoethnic travel and trade routes. What is known is that groups of people lived at major sites along the San Diego coast, exploited the estuarine resources, and eventually the resources were depleted. At that time (7000 B.P.) an adjustment process occurred where the local groups had to readapt to a changing economic/resource situation.

All of the sites along Agua Hedionda contain scientific data of extreme value to scientists in understanding this adaptive process. New techniques and other scientific methods currently employed in San Diego County will enable scientists to reinterpret and perhaps explain techno-environmental change in San Diego County. Prehistorians such as Ezell (1975), Moriarty (1975), Leonard (1975) and Warren (1975) all believe that sites found along Agua Hedionda and Batiquitos Lagoons are of such an enormous scientific value that careful controlled excavation and mitigation is necessary.

Impacts. Since the plans for the Agua Hedionda Study are in formative stages, the exact impact of development to each archaeological resource cannot be assessed. However, it can be stated that any land alteration in the form of grading, intensive brushing or leveling in the vicinity of any of the archaeological sites will adversely impact these resources. All of the sites located in this project area are subsurface site, which contain an abundance of cultural materials. These may include human burials which are protected under The California Health and Safety Code, Section 8100 and the California Penal Code, Section 602, Chapter 1299. Section 7052 of the California Health and Safety Code make the destruction of even an unmarked cemetery a felony. Therefore caution is necessary when considering any impact to the subsurface sites. According to the more recent Mendocino County decision, six burials constitute a registered legal cemetery and any attempt to remove even prehistoric remains without an appropriate permit would be construed as "grave robbing." Extreme legal and scientific care must be taken in the event any human remains are found, Site AH-5 is the only site on the subject property where it seems unlikely any human remains may be unearthed. This is largely due to past land alteration activities and not to prehistoric site functions or locations.<sup>7</sup>

<sup>&</sup>lt;sup>7</sup> Source: Agua Hedionda Environmental Impact Report, City of Carlsbad, June, 1976, p. 72-75.

#### Mitigations

- A. Sites SDM-W-132, SDM-W-132A, and UCLJ-M-15 are sites of MAJOR scientific import and therefore the following courses of action are suggested:
  - 1. Perform a systematic posthole series on the site to determine the exact vertical and horizontal extent of the site.
  - 2. Conduct a five percent text excavation manually at the site employing a research design which will allow new and valid scientific information to be generated as a result of the work. The units should be selected at random.
  - 3. Conduct Cl4 tests on the site during excavation (one sample from W-132A and AH-4 have been submitted to UC Riverside).
  - 4. Conduct palynological studies.
  - 5. Prepare an analysis for the scientific community.

If the information from the site is found to be so extensive or so important and quantitative that a five percent test will not mitigate the impact, then a complete fifteen percent salvage excavation--or greater--will be recommended. If, on the other hand, the site is found to be yielding repetitive information, then no additional excavation would be recommended.

- B. Site Agua Hedionda Number 4 is considered to be of moderate scientific import and therefore suggests that the following course of action be taken:
  - 1. Prepare a radial posthole series to determine the site's subsurface boundaries and map and collect all surface artifactual material. All archaeological work should be photo-documented.
  - 2. A minor investigation of one-half of one percent of the subject archaeological site should be scientifically excavated prior to development to determine the scientific value of the site.

- 3. If the one-half percent test excavation shows the subject archaeological resources are limited to shallow and/or disrupted midden, then no further excavation would be recommended. If the site is proven to contain concentrated archaeological deposits, then a five to fifteen percent subsurface excavation may be recommended.
- C. Sites AH-5 and SDi 209 have been severely impacted by the construction of Park Drive (Avenue) and are therefore considered to be of Minor scientific importance. The recordation of these sites as a result of this report mitigates any impacts.
- D. Sites RAH I, RAH II, and RAH III have been mitigated by an archaeological survey conducted for Rancho Agua Hedionda.
- E. Sites SDM-W-130 and SDM-W-131 have not been studied for site significance, therefore mitigation (B) should be followed.
- F. Sites SDM-W-121, SDM-W-126, SDM-W-127 and SDM-W-127a should be studied for site significance. Once a determination is made, appropriate mitigations as outlined in this section should be followed.
- G. The value of these sites lies in the recovery of the scientific information contained within them.
  - 1. <u>Reports</u>. For all archaeological investigations, a report for the public record containing the results of the investigation should be prepared and submitted to the appropriate agency.
  - 2. <u>Disposition of Artifacts and Field Notes</u>. All artifacts and appropriate field notes resulting from any mitigating measures should be deposited with a public institution or displayed in an appropriate area on the subject property.
  - 3. <u>Qualified Archaeologist</u>. All archaeological work should be conducted by an archaeologist qualified by the City of Carlsbad, the County of San Diego, and/or the governing board of the Society for California Archaeology.
- H. An alternative to the excavation of the sites would be the development of a plan which would allow for the physical preservation of the sites. Methods of preservation could include:
  - 1. Placing five feet of fill over the sites and using them as open space.

- 2. Placing a chain link fence around the sites to protect them from the curious.
- 3. Designing the project so the sites will remain green area and access would be limited.
- 4. Placing the sites in open space easements.

Preservation would allow for the site to be available for scientific research to future scholars with a demonstrated "need to know." This would be a positive scientific action.

- r, State of California, Edmund G. Brown Jr., Governor
- California Coastal Commission 631 Howard Street, 4th floor San Francisco, California 94105 (415) 543-8555

#### ATTACHMENT 3

February 17, 1982

Earle Lauppe California State Department of Fish and Game 350 Golden Shore Long Beach, California 90802

Subject: Evaluation of Cannon Road Realignment - City of Carlshad

Dear Mr. Lauppe:

It is my understanding that you desire additional information as to the position of Commission staff with regards to the alignment of Cannon Road proposed by the City of Carlsbad. As you are aware, the Commission has taken the posture in their action on the Agua Hedionda Specific Plan, several years ago, that Cannon Poad could not be approved as consistent with Coastal Act policies due to its encroachment onto the wetland area adjacent to Agua Hedionda Lagoon.

Since the time of the Commission's original action on the Agua Hedionda Specific Plan, a negotiating committee comprised of several City Council members and several Coastal Commission members has met and determined that the following language regarding Cannon Road is appropriate, subject to full Council and Commission approval:

<u>Proposed "Cannon Road" Extension</u> - The conceptual alignment of Cannon Road as shown on the draft land use map for the Carlsbad LCP, prepared by PRC Toups Corporation, is acceptable. In the development of a final specific design for the roadway, the following design criteria and environmental protection measures shall apply:

a) He portion of the road construction shall involve filling or dredging of a wetland area, as defined in Section 30121 of the Coastal Act;

b) To the extent that any portion of the road construction would occur in or adjacent to an environmentally sensitive habitat area other than a wetland, the road shall be sited and designed to prevent impacts which would significantly degrade such areas, shall avoid significant disruption of habitat values, and shall be sited and designed to be compatible with the continuance of habitat values;

### RECEIVED

FEB 20 1982

CITY OF CARLEBAD Planning Depa ont



Éarl Lauppe February 17, 1982 Page Two

1

c) To the extent that there are no feasible less environmentally damaging alternatives and the road as designed would nonetheless result in adverse impacts to environmentally sensitive habitat areas, such impacts shall be fully mitigated in accordance with the recommendations of the State Department of Fish and Game; and,

d) To protect agricultural lands from the growth-inducing potential of the project, no agricultural lands shall be assessed for construction of the road, and the road shall be designed so as to avoid uncontrolled access into adjacent agricultural areas.

The Commission staff's interpretation of the above stated language is that Cannon Road can, with adequate mitigation, be permitted, but only if it does not encroach on wetland areas as defined in Section 30121. However, former wetland areas which are currently and have been historically farmed, or small wetland areas physically removed from the main lagoon complex by existing roads and which are less than an acre in size, could be encroached upon for construction of Cannon Road. Any such encroachment would ultimately be based on a finding by the Commission that there is no feasible less environmentally damaging alternative to the proposed Cannon Road alignment and that the Department of Fish and Game concurs with the alignment and proposed mitigation. Clearly, it would be the Commission staff's position that final road alignment would have to meet the criteria set forth in subheadings "b" and "c" noted above. We would expect, if an environmentally feasible alignmer is possible, that such mitigation measures as special construction techniques (e.g., piling supports where encroachment on existing or former wetland areas occurs), marsh restoration, open space dedications, desilting basins, etc. would be made a part of the proposed road construction.

Hopefully, this letter clarifies the Commission staff's position with regards to the criteria under which Cannon Road could be built. If you have further questions regarding the Cannon Road issue, please contact Tom Crandall at the San Diego District office of the Coastal Commission. (Phone: (714) 280-6992)

Sincerely TATAT

Deputy Director of Land Use

EB:lro

co: >Jim Hagaman Tom Crandall

#### ATTACHMENT 4 COMMON BIRDS OF THE LAGOON

Water Pipit (Anthus spinoletta)



Migrates from north and is found near southern muddy shores in winter. Sparrow-sized with slender bills. Dark tail with white outer feathers. Height: 5 1/2 to 6 1/2 inches.

#### Rcermann's Gull (L. heermanni)


Common along west coast beaches and lagoons except in spring when it is confined to its breeding islands. Darkest of gulls, uniformly dark below. Adult has white head and red bill. Height: 15 to 17 inches.





#### Western Sandpiper (Calidris mauri)

Most common shorebird found in both fresh and salt water. Long pointed bill that droops at tip. In summer back and crown are rusty; in fall plumage is grey. Height: 5 1/2 to 6 1/2 inches.



Least Tern (S. albifrons) Common among sandy beaches and lagoons. Slender white birds w/long narrow black tipped wings, forked black tail and pointed yellow bill. Black crown and grey mantel. Dives for small fish and insects. Becoming endangered because they lay eggs in the open. Height: 6 1/2 to 7 1/2 inches.

#### Killdeer (C. vociferus)

Very common in fields and pastures. Adult has two neck bands; juveniles, only one. Related to Plover family, but has a longer tail. Noted for orange upper tail and lower feathers. Feigns injury near nest to distract intruders. Height: 9 to 11 inches.



~



Black Bellied Plover (P. squatarola)

Medium to small shore bird. Bill is rather short and has noticable swelling near tip. Neck and tail are short. Has striking black axillars under wing. In summer face and mantel are black; in winter face and mantle are white. Height: 9 1/2 to 11 1/2 inches.

American Coot (Fulica americana)

Commonly found in fresh water during nesting season, in winter found in both fresh and salt water. Dark plumage contrasts with white bill and white markings under short tail. Feeds on shore and in water. Height: 12 inches.

#### ATTACHMENT 5 COMMON PLANTS OF THE LAGOON



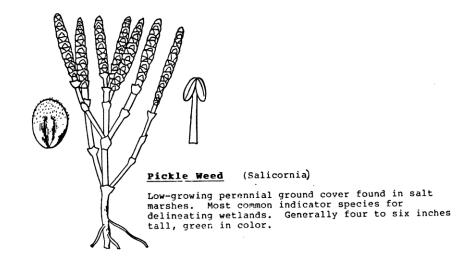
Sand Spurry (Tissa marina)

Annual or biennial, erect, free branching bush found in salt marshes along the pacific coast. Pink flowers bloom in spring. Grows to six feet high.



Salt Grass (Distichlis spicata)

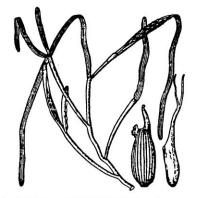
Abundant throughout marsh areas. Tall erect from a root stock. Sheaths overlapping and often crowded. Grows to 3 feet.





**California Sagebrush** (Artemisia californica)

Common shrub along pacific coast. Perennial. Woody at base. Stems branch from 10 to 20 inches. Odor resembles sage. Grows from two to four feet long.



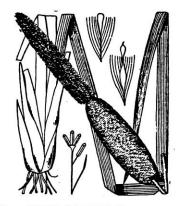
Eel Grass (Zostera marina)

Aquatic plant common along pacific coast. Leaves ribbon-like. Flowers during summer months. Grows one to two feet long.



Buckwbeat (Eroignum fasciculatum)

Perennial shrub. Short stems, thick and woody. Rust colored in fall. Small white flower blooms in August and September. Grows to 2 ft.



Common Cat Tail (Typha latifolia)

Located in marsh areas throughout North America, except in extreme north. Stems stout with dark brown or black five inch spikes. Stems grow to four feet.

-63-

#### BIBLIOGRAPHY

- 1. Bradshaw, Jack. <u>The Natural Resources of Agua Hedionda Lagoon</u>. San Diego, California: U.S. Fish and Wildlife Service, June, 1976.
- 2. Britton, Nathaniel. <u>Illustrated Flora of the Northern States and Canada</u>. New York: Addison Brown, 1966.
- 3. California State Coastal Commission. <u>Statewide Interpretive Guideline for Wetlands and</u> <u>Other Wet Environmentally Sensitive Habitat Areas</u>. San Francisco, California: State of California, February, 1981.
- 4. City of Carlsbad. <u>Agua Hedionda Lagoon Specific Plan Environmental Impact Report</u>. Carlsbad, California, June, 1976.
- 5. City of Carlsbad. Carlsbad General Plan. Carlsbad, California, August, 1974.
- 6. City of Huntington Beach. <u>Coastal Element</u>. Huntington Beach, California, August, 1980.
- 7. Jack G. Raub, Company. <u>Aliso Viejo Planned Community Development Plan</u>. Costa Mesa, California, August, 1979.
- 8. Reilly, Edgar M. <u>The Audubon Illustrated Handbook of American Birds</u>. New York, 1968.
- 9. Rick Environmental Consultants. <u>Agua Hedionda Lagoon North Shores Archaeological</u> <u>Project</u>. Rick Consultants. San Diego, California, June, 1976.
- 10. David, Smith and Associates. <u>An Analysis of Dredging Requirements for Agua Hedionda</u> <u>Lagoon</u>. La Jolla, California, July, 1978.
- 11. Onuf, Christopher. <u>Guidelines for the Protection of the Natural Resources of Californias</u> <u>Coastal Wetlands</u>. University of California, Santa Barbara, California, May, 1979.
- 12. 12.PRC Toups Corporation. <u>Carlsbad Local Coastal Program (Mello II)</u>. La Jolla, California, July, 1980.
- U.S. Department of the Interior. <u>Guidelines for Understanding and Determining Optimum</u> <u>Recreation Carrying Capacity</u>. U.S. Department of the Interior. Washington D.C., January, 1977.